

# THE LORENZO 325 West Adams Blvd Los Angeles, CA

# **FOR LEASE**

±1,591 SF - ±23,052 SF

RETAIL SPACE

**AVAILABLE** 

#### **YANSY NARANJO**

Senior Associate
License No. 01958497
213.471.7323
yansy.naranjo@avisonyoung.com

#### **DAVID MALING**

Principal
License No: 01139115
213.618.3825
david.maling@avisonyoung.com






## **LEASING TERMS**

Single or Multi-Tenant Retail Space(s) Available For Lease Ideal for Various Retail, Medical, & Service Uses

The Lorenzo – the upscale Student housing community, located in North University Park, consists of 3,800 students and is within walking distance of the University of Southern California, Fraternity Row, Exposition Park, the Galen Center, and the Los Angeles Memorial Coliseum. Renowned destinations, such as the Banc of California Stadium, the Staples Center, LA Live, the Music Center, and Disney Concert Hall, are just a short drive away—or, a quick train ride away on the adjacent Expo line.

SQUARE FOOTAGE:	±1,591 - ±23,052 SF
ASKING RENT:	Negotiable
TERM:	5 - 10 Years
DATE AVAILABLE:	Available





## **SITE PLAN**

# ±23,052 SF

**TOTAL SQUARE FOOTAGE AVAILABLE** 

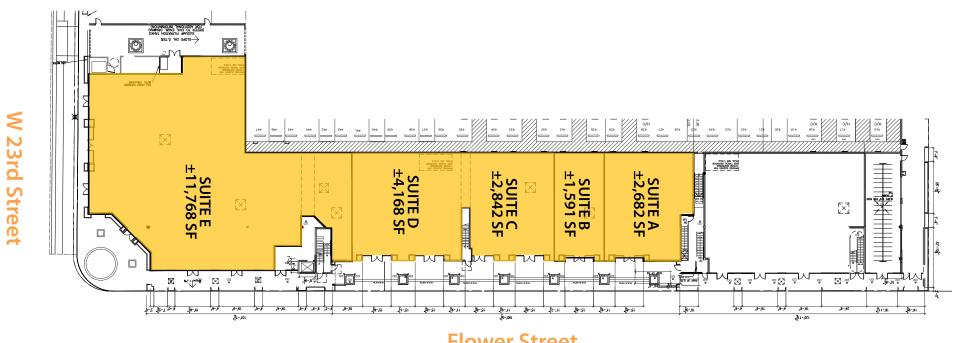
**SUITE A: ±2,682 SF** 

**SUITE B:** ±1,591 SF

**SUITE C: ±2,842 SF** 

**SUITE D: ±4,168 SF** 

**SUITE E: ±11,768 SF** 



**Flower Street** 

# THE LORENZO



325 West Adams Boulevard Los Angeles, California 90007

#### **Highlights**

- A part of USC's Upscale Student Housing Community The Lorenzo
- Single or Multi-Tenant Retail Space(s) Available For Lease Ranging from ±1,591 sq. ft. to ±23,052 sq. ft.
- Great opportunity to plug a major whole in the immediate market
- Take advantage of the high rates of daily foot traffic currently not being served
- Excellent parking ratio of 11/1,000 SF
- Capture the 1.4 million annual riders of the LA Metro/Expo line, which stops directly in front of the Lorenzo
- Capture the daytime traffic that must currently drive or walk a distance to reach amenities
- Excellent daytime demographics and traffic counts
- Ideal for various Retail, Medical and Service Uses



#### **Local Demographics & Traffic Counts**

**Lorenzo Student Housing** - Approximately 3,800 Student Residents

Metro Express Stop 460 (LATTC/Ortho) - Approximately 1,426,723 Riders Annually

**LATTC (LA Trade Tech College)** - Approximately 16,766 Students



- 1 The Lorenzo
- 2 Dodge Jeep Rap
  - Kia
- 4 Toyota
  - Nissan
- 6 Mercedes-Benz
- 7 Los Angeles Convention Center
- **8** Staples Center
- 9 Office Depot
- 10 Porsche
- 11 Audi
- 12 Volkswagen
- 13 DaVita's Dialysis
- 4 Metropolitan Courthouse
- 15 LATTC
- Orthopaedic Hospital
- 16 Medical Magnet High School
- 17 LATTC/Ortho Institute
  Metro Stop
- Orthopaedic Institute
  for Children

## UNDERSERVED STUDENT CORRIDOR

±68,294

**STUDENTS WITHIN 1-MILE RADIUS OF SUBJECT PROPERTY** 



purpose-built student-housing facilities. Rental occupancies in the student-housing and multifamily segments are currently very high,

#### UNIVERSITY OF SOUTHERN CALIFORNIA

undergraduates and ±28,000 graduate students, but only dormitory capacity for 8,700 beds

#### LATTC

- ±16,766 students enrolled, with no campus housing & endorsing The Lorenzo as a premier option for students

#### **MOUNT SAINT MARY'S UNIVERSITY**

• ±3,028 students enrolled with 75% of students living off campus







**49,488** POPULATION

24.6 MEDIAN AGE

30,374 30,001

\$37,069 AVERAGE HOUSEHOLD INCOME

3.18 AVERAGE HOUSEHOLD SIZE

8.4% 84.8% OCCUPIED HOUSING UNITS

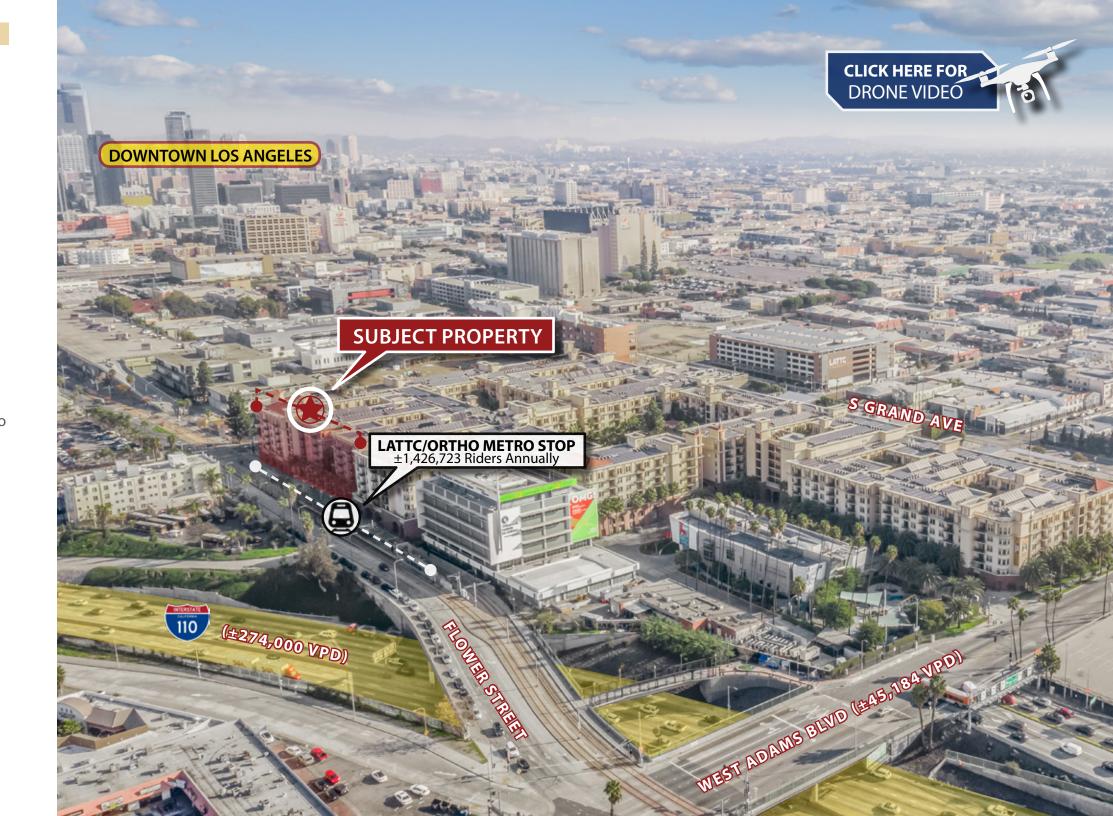
### **MARKET OVERVIEW**


# SOUTH CENTRAL UNIVERSITY PARK MID-CITIES



In the 1930s and especially the '40s, South Central Avenue was the center of West Coast Jazz. At the time, even superstars like Duke Ellington who played around Los Angeles still had to stay in South Central. Although the most famous, the Dunbar, was located in South Park, there were numerous other jazz and blues clubs on South Central. After the restrictive housing codes were abolished, this Harlem of the West dissipated as the population dispersed, jazz declined in popularity, and the neighborhood fell into disrepair.

Nowadays South Central is 87% Latino (mostly Mexican and Salvadoran), 10% black, 1% white and 1% Asian. It's one of the more urbanized areas of the Eastside and, depending on where one draws the dividing line between Downtown and South Central (e.g. the 10 Freeway or W Washington Boulevard), its home to most of the iconic buildings in the region including Allied Architects Association's Bob Hope Patriotic Hall, the 13-story LA Mart, and the 14-story Art Deco 155 West Washington Boulevard building, built in 1927.







#### **YANSY NARANJO**

Senior Associate License No. 01958497 213.471.7323 yansy.naranjo@avisonyoung.com

#### **DAVID MALING**

Principal License No: 01139115 213.618.3825 david.maling@avisonyoung.com

www.thelorenzo.com