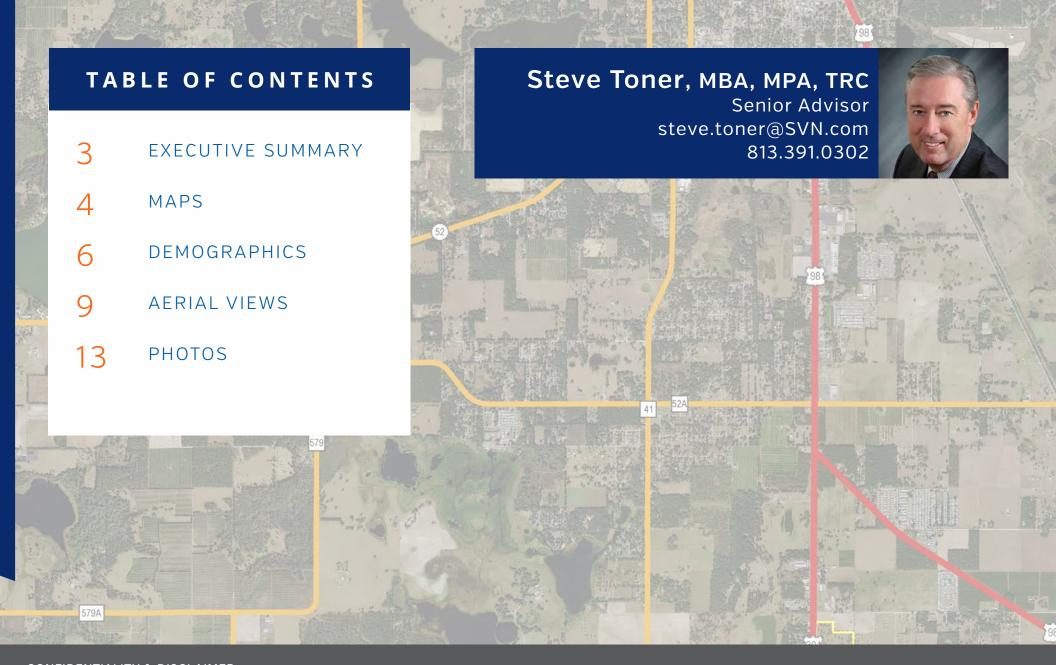


PROPERTY FOR SALE 22 ACRES ON US 301 FOR MIXED USE DEVELOPMENT

877.518.5263 | SVNsaunders.com | 114 N. Tennessee Ave. Lakeland, FL 33801



CONFIDENTIALITY & DISCLAIMER

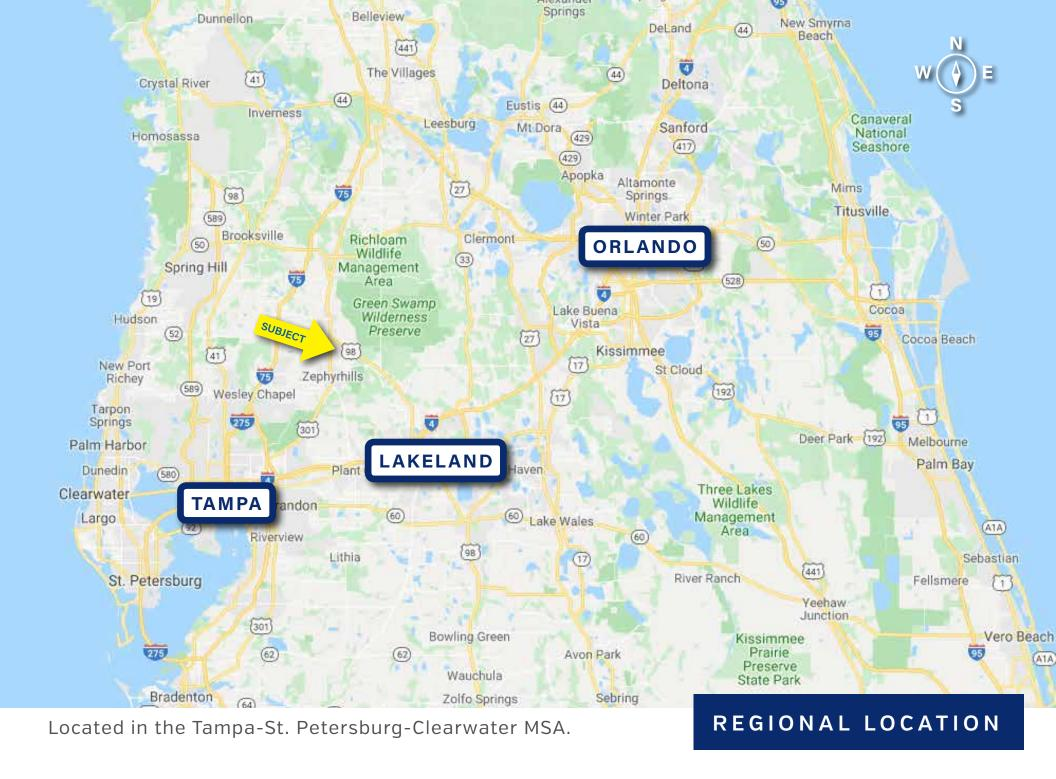
©2019 SVN | Saunders Ralston Dantzler Real Estate, All rights Reserved, makes every attempt to provide accurate information on this property, however, does not guarantee the accuracy. Buyer should rely entirely on their own research, inspection of property, and records.

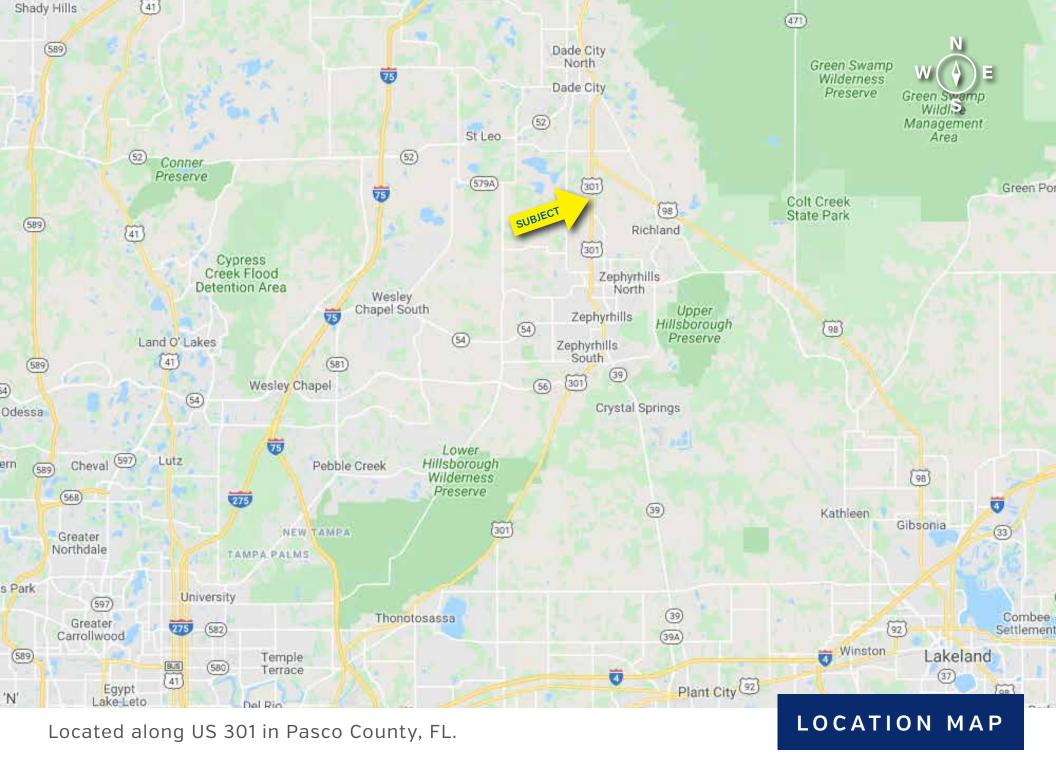


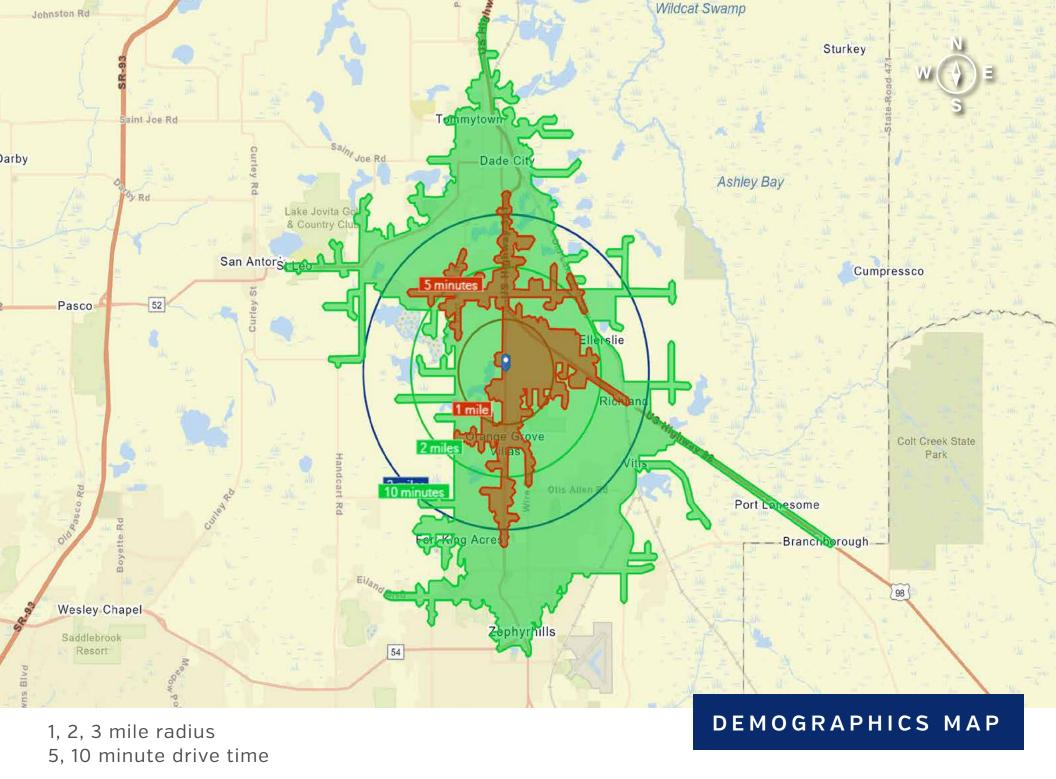
22 ACRES ON US 301 FOR MIXED USE DEVELOPMENT

The subject property is 22 +/- acres of commercial zoned land located along US 301 in Pasco County, FL. Located approximately 1.3 miles from Publix, Walmart and several big box retailers along the US 301 commercial corridor between Zephyrhills and Dade City. The subject contains excellent frontage along US 301 with full access via Maltby Rd.

Site Address:	0 US Highway 301, Dade City, FL 33525
County:	Pasco
PIN (Property Identification Number):	14-25-21-0010-07300-0000
Land Size:	22 +/- Acres
Property Use:	Vacant Land
Utilities:	Power, Water & Sewer - Pasco County
Future Land Use:	Commercial/Residential - Pasco County
Taxes:	\$129.82 (2019)
Traffic Count:	22,500 cars/day on US 301
Asking Price:	\$1,100,000







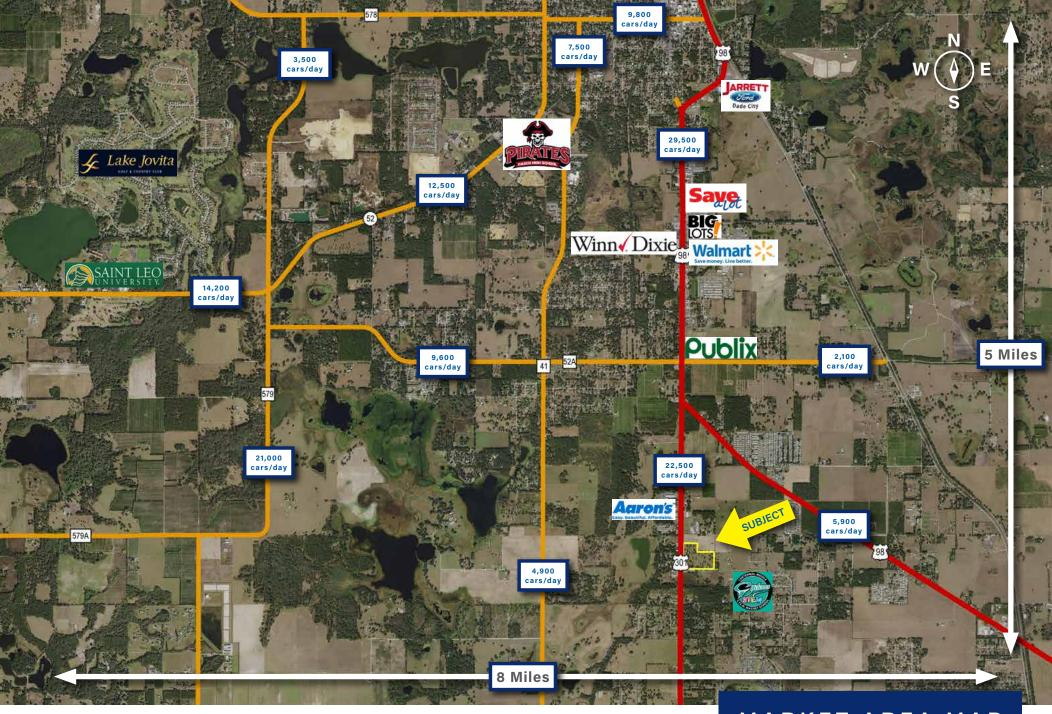
BENCHMARK DEMOGRAPHICS

r Ž	1 Mile	2 Miles	3 Miles	5 Mins	10 Mins	Pasco	MSA	FL	US	
Population	1,488	5,624	13,233	3,310	33,948	536,023	3,160,627	21,239,528	332,417,793	
Households	599	2,352	5,450	1,577	14,096	213,800	1,283,312	8,299,404	125,168,557	
Families	429	1,624	3,738	1,051	8,898	142,068	791,803	5,366,533	82,295,074	
Average Household Size	2.48	2.38	2.41	2.08	2.36	2.48	2.42	2.51	2.59	
Owner Occupied Housing Units	500	1,897	4,183	1,245	9,490	155,741	830,532	5,375,035	79,459,278	
Renter Occupied Housing Units	99	455	1,266	332	4,606	58,059	452,780	2,924,369	45,709,279	
Median Age	55.5	56.7	52.9	57.7	49.6	46.0	43.0	42.5	38.5	
Income										
Median Household Income	\$62,318	\$53,609	\$53,341	\$49,196	\$42,888	\$52,607	\$53,970	\$54,238	\$60,548	
Average Household Income	\$77,999	\$68,399	\$67,110	\$62,280	\$58,640	\$70,839	\$77,199	\$78,335	\$87,398	
Per Capita Income	\$31,920	\$28,651	\$27,505	\$26,913	\$24,273	\$28,320	\$31,415	\$30,703	\$33,028	
Trends: 2015 - 2020 Annual Growth Rate										
Population	0.94%	0.79%	0.89%	0.74%	0.84%	1.52%	1.33%	1.37%	0.77%	
Households	0.76%	0.64%	0.73%	0.59%	0.71%	1.34%	1.21%	1.31%	0.75%	
<u>Families</u>	0.69%	0.52%	0.62%	0.45%	0.58%	1.28%	1.16%	1.26%	0.68%	
Owner HHs	0.86%	0.71%	0.87%	0.65%	1.00%	1.61%	1.46%	1.60%	0.92%	
Median Household Income	2.49%	1.94%	1.69%	1.80%	3.14%	2.06%	2.40%	2.37%	2.70%	

The Median Household Income level within a 2 mile radius is slightly higher than Pasco County.

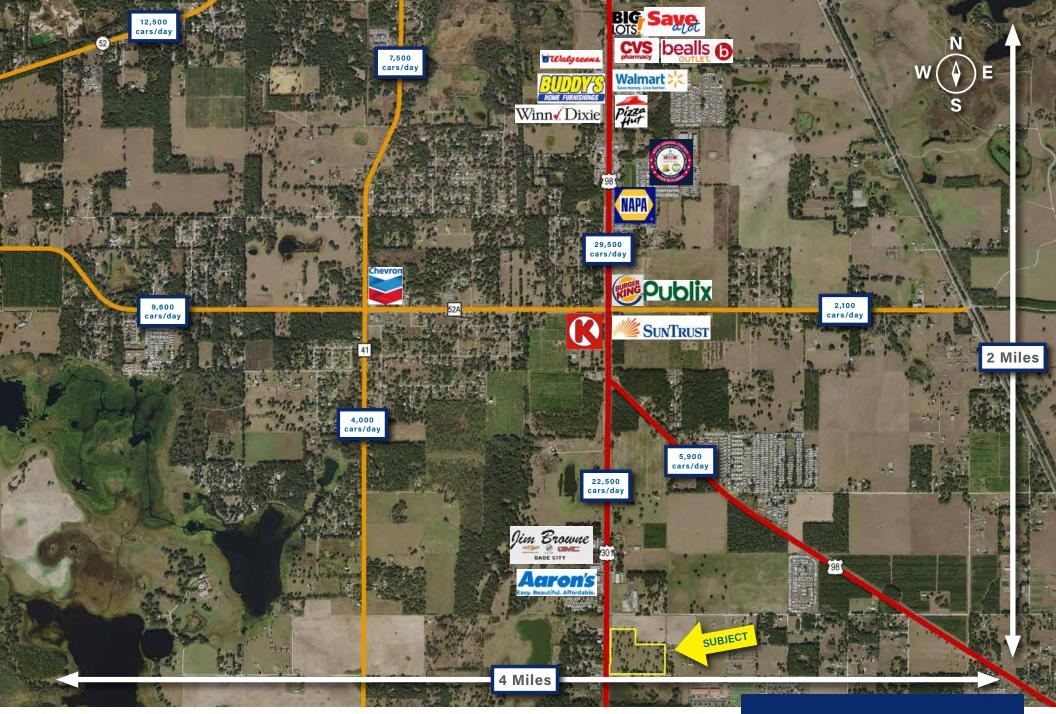
BENCHMARK DEMOGRAPHICS

	1 Mile	2 Miles	3 Miles	5 Mins	10 Mins	Pasco	MSA	FL	US
		Н	ousehold	s by Inco	ome				
<\$15,000	6.80%	10.50%	9.50%	11.90%	13.80%	10.50%	11.00%	11.10%	10.70%
\$15,000 - \$24,999	7.20%	8.10%	8.80%	9.70%	15.00%	11.70%	10.50%	10.10%	9.00%
\$25,000 - \$34,999	10.50%	12.90%	12.20%	14.00%	12.90%	10.40%	10.20%	10.10%	8.90%
\$35,000 - \$49,999	12.50%	13.90%	14.70%	15.10%	14.00%	14.40%	14.30%	14.40%	12.40%
\$50,000 - \$74,999	21.90%	21.50%	23.50%	21.30%	20.30%	19.90%	18.40%	18.50%	17.50%
\$75,000 - \$99,999	14.40%	12.70%	13.00%	11.70%	10.00%	11.90%	12.40%	12.30%	12.60%
\$100,000 - \$149,999	16.40%	12.70%	11.60%	10.80%	8.90%	13.10%	12.80%	12.80%	15.10%
\$150,000 - \$199,999	8.00%	5.60%	4.50%	3.90%	2.90%	4.60%	5.10%	5.00%	6.50%
\$200,000+	2.50%	2.00%	2.10%	1.60%	2.30%	3.60%	5.40%	5.70%	7.30%
			Population	on by Ag	ie				
0 - 4	3.40%	3.60%	3.90%	3.70%	4.80%	5.10%	5.20%	5.20%	6.00%
5 - 9	4.00%	3.90%	4.20%	3.80%	4.80%	5.30%	5.30%	5.40%	6.10%
10 - 14	4.50%	4.30%	4.50%	4.00%	4.90%	5.50%	5.50%	5.60%	6.30%
15 - 19	4.70%	4.40%	4.80%	4.20%	4.90%	5.20%	5.50%	5.60%	6.30%
20 - 24	4.10%	4.10%	4.60%	4.10%	5.10%	4.90%	6.00%	6.10%	6.70%
25 - 34	8.80%	9.10%	10.30%	9.20%	11.10%	11.30%	13.00%	13.30%	14.00%
35 - 44	8.40%	7.90%	8.80%	7.60%	9.40%	11.40%	11.90%	11.70%	12.60%
45 - 54	11.40%	10.30%	11.40%	9.70%	10.80%	12.70%	12.80%	12.50%	12.50%
55 - 64	17.70%	16.30%	15.70%	15.70%	14.40%	14.30%	14.00%	13.70%	13.10%
65 - 74	20.10%	19.90%	17.80%	19.80%	15.20%	13.40%	11.60%	11.70%	9.70%
75 - 84	10.30%	12.50%	10.70%	13.70%	10.00%	7.70%	6.40%	6.50%	4.70%
85+	2.60%	3.70%	3.30%	4.50%	4.50%	3.20%	2.90%	2.80%	2.00%
			Race and	l Ethnici	ty				
White Alone	87.80%	87.90%	87.10%	87.90%	80.20%	84.10%	75.70%	72.70%	69.60%
Black Alone	3.60%	4.00%	4.30%	4.20%	8.40%	6.30%	12.70%	16.50%	12.90%
American Indian Alone	0.40%	0.30%	0.40%	0.30%	0.40%	0.40%	0.40%	0.40%	1.00%
Asian Alone	2.00%	1.70%	1.80%	1.50%	1.20%	2.60%	3.60%	2.90%	5.80%
Pacific Islander Alone	0.00%	0.00%	0.00%	0.00%	0.10%	0.10%	0.10%	0.10%	0.20%
Some Other Race Alone	4.20%	4.10%	4.00%	4.10%	7.30%	3.60%	4.30%	4.50%	7.00%
Two or More Races	1.90%	1.90%	2.40%	1.90%	2.50%	3.10%	3.30%	3.10%	3.50%
Hispanic Origin (Any Race)	11.80%	12.80%	13.20%	13.70%	18.90%	16.30%	20.60%	26.60%	18.60%



Located along US 301, a major commercial corridor in Pasco County.

MARKET AREA MAP



Several big box retailers are within the trade area north of the subject property.

TRADE AREA MAP



The neighborhood around the subject is mixed use of commercial and residential. Centennial Middle School is located just east.

NEIGHBORHOOD AERIAL



The subject contains excellent frontage along US 301.

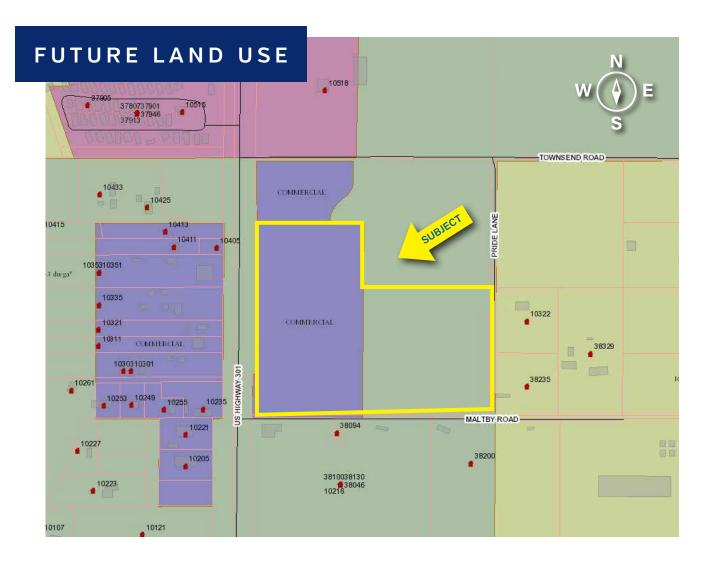
SITE AERIAL














Commercial (COM)

ommercial development may only be permitted within areas designated as COM (Commercial) or TC (Town Center) on the Future Land Use Map with the following exceptions: a. Development occurs in the PD (Planned Development) Future Land Use Classification to provide for the following: [1] Ample public review prior to development approval; (2) Intensity limitations based on traffic impact studies; (3) On-site and necessary off-site sidewalks for convenient and safe pedestrian access; [4] Building size and location to maximize visual compatibility; (5) Sufficient setbacks, landscaping, and buffers to maximize visual compatibility; and [6] Appropriate hours of operation to minimize noise and lighting impacts.

Residential-3 (RES-3)

Development of RES-3 (Residential - 3 du/ga) areas shall be designed to provide a transitional area between the very-lowdensity lands south of the site to higher densities and intensities in the northern portion of the site and enhanced environmental protection, including preservation of open-space areas, clustering on the most suitable portions of the RES-3 (Residential - 3 du/ga) area, and setbacks from Indian Creek and Category 1



SVN | Saunders Ralston Dantzler Real Estate

877.518.5263

114 N. Tennesee Ave. Lakeland, FL 33801