

# UP TO 364,000 RSF NEW DEVELOPMENT

MEDICAL, SCHOOL, OR COMMERCIAL USE

#### LARGEST FLOORPLATE IN CENTRAL QUEENS

OTENTIAL SIGNAG

OR SCHOOL

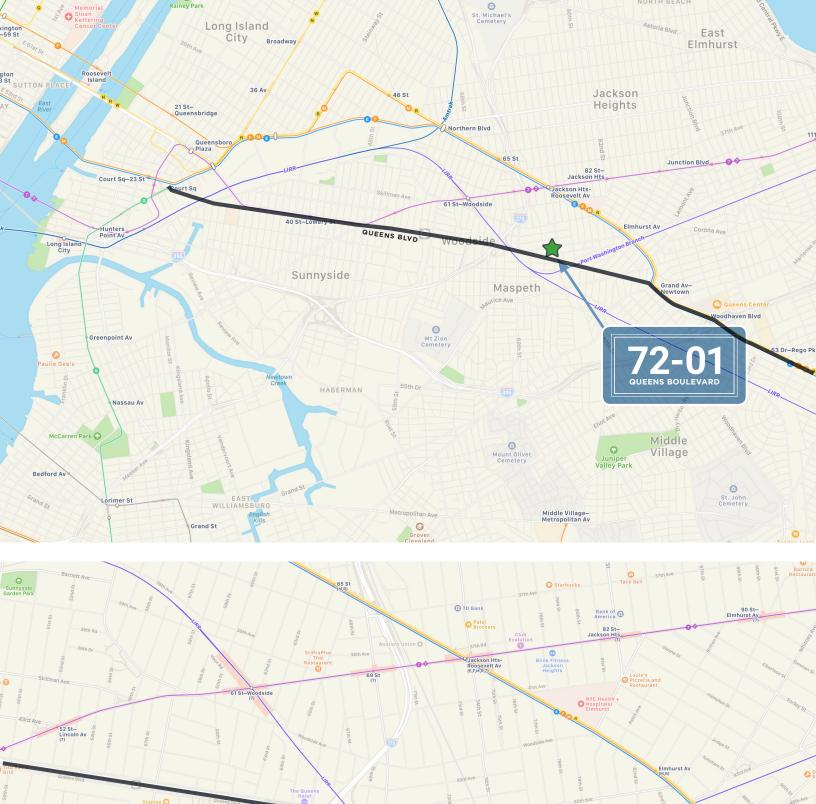


Rendering



## HIGHLIGHTS

- » Largest Floorplate available in Central Queens
- » Dedicated Building within a Building of 50,000 SF 364,000 RSF
- » Infill location between Woodside, Jackson Heights, & Middle Village
- » Medical, Education, or Commercial Office Use
- » Drive-In Access off Queens Boulevard
- » Lower Level Parking Garage
- » Branding Potential drive-by traffic of approx. 200,000 vehicles per day
- » Population of approximately 200,000 within 1.0 mile radius
- » Large rooftop amenity opportunities
- » For 2022 delivery





Maurice Ave

Calvary Cemetery

Kosciuszko Bridge

(1) Mt Zion Cemetery



15 ut61

Newto High So

Queens Borough Public Library

# **STACKING PLAN**

7TH FLOOR **30,970 RSF** 

6TH FLOOR **47,693 RSF** 

5TH FLOOR 47,693 RSF

4TH FLOOR **47,693 RSF** 

3RD FLOOR 47,693 RSF

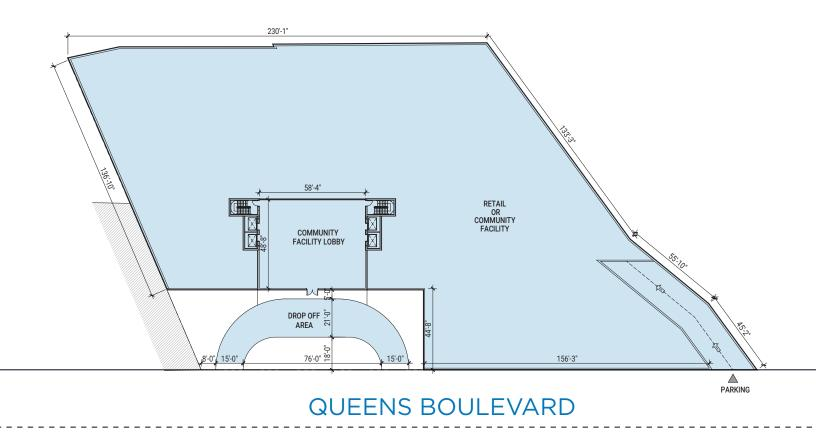
2ND FLOOR 47,693 RSF

GROUND FLOOR 47,219 RSF

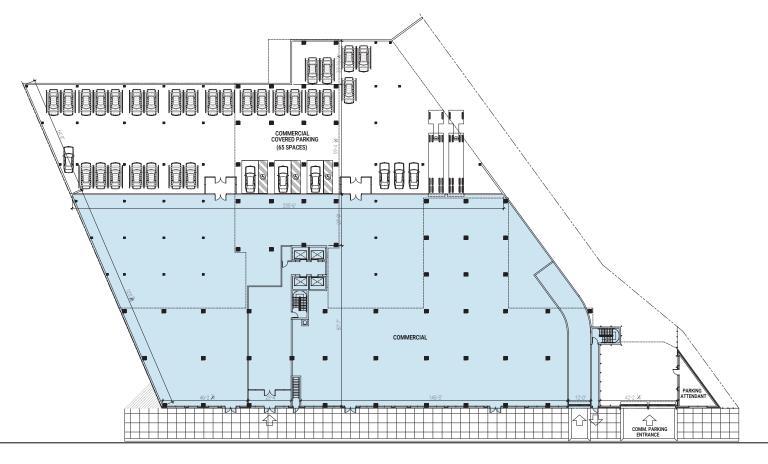
LOWER LEVEL 47,219 RSF



Ground Floor Plan Option with Drive-In off Queens Blvd **47,219 RSF TOTAL** 

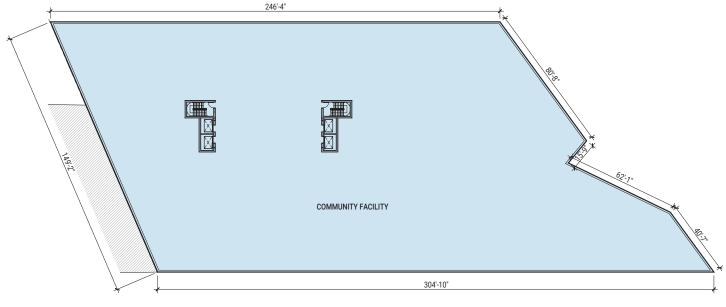


Ground Floor Plan Option with Drive-In Loading Docks **47,219 RSF** 



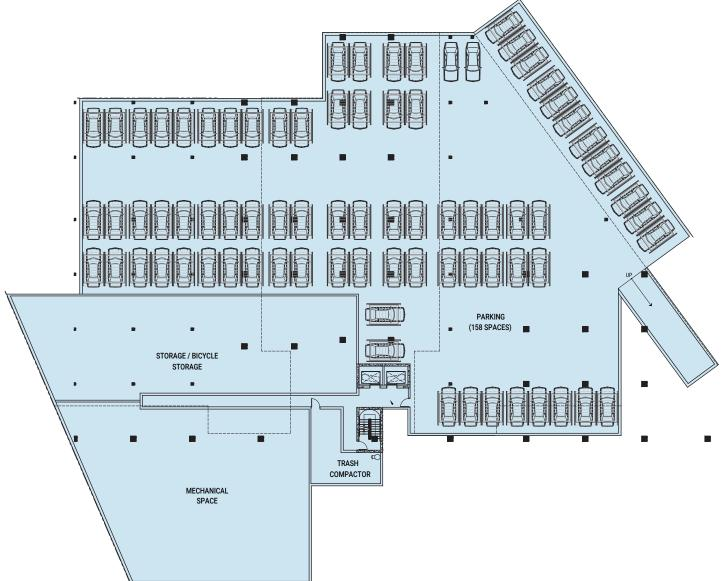
#### QUEENS BOULEVARD

Second (2<sup>ND</sup>) Floor - Sixth (6<sup>TH</sup>) Floors **47,693 RSF** 



#### QUEENS BOULEVARD

Lower Level Parking Garage 47,693 RSF





JUSTIN DIMARE 212.372.2083 jdimare@ngkf.com

TENTIAL SIGNAG

SCHOOL

HOWARD KESSELER 212.372.2110 hkesseler@ngkf.com

LIAM O'NEIL 212.655.1106 liam.o'neil@ngkf.com



Rendering