### 1932-1966 W RETAIL LN, OZARK, MO 65721







### 1932-1966 W RETAIL LN, OZARK, MO 65721

### **EXECUTIVE SUMMARY**

#### For Lease



PROPERTY SUMMARY		PROPERTY OVERVIEW
Available SF:	1,500 - 3,028 SF	Great Retail Center located next to Walmart Super Center.
Lease Rate:	\$12.00 SF/yr (NNN)	Owner/Agent
Lot Size:	5.07 Acres	<ul><li>PROPERTY HIGHLIGHTS</li><li>Close proximity to Highway 65.</li></ul>
Building Size:	28,294 SF	Plenty of parking.
Year Built:	2011	<ul><li>Located in the Ozark Town Center development.</li><li>High traffic area.</li></ul>
Zoning:	Commercial	Anchored by Walmart Super Center & Lowes Home Improvement.
Market:	Ozark, MO	Great visibility.
Cross Streets:	20th Street	

2870 S Ingram Mill Rd | Springfield, MO 65804 | 417.877.7900 | Fax: 417.877.7689 | www.jaredcommercial.com



he information listed above has been obtained from sources we believe to be reliable. however, we accept no responsibility for its correctness.

### 1932-1966 W RETAIL LN, OZARK, MO 65721









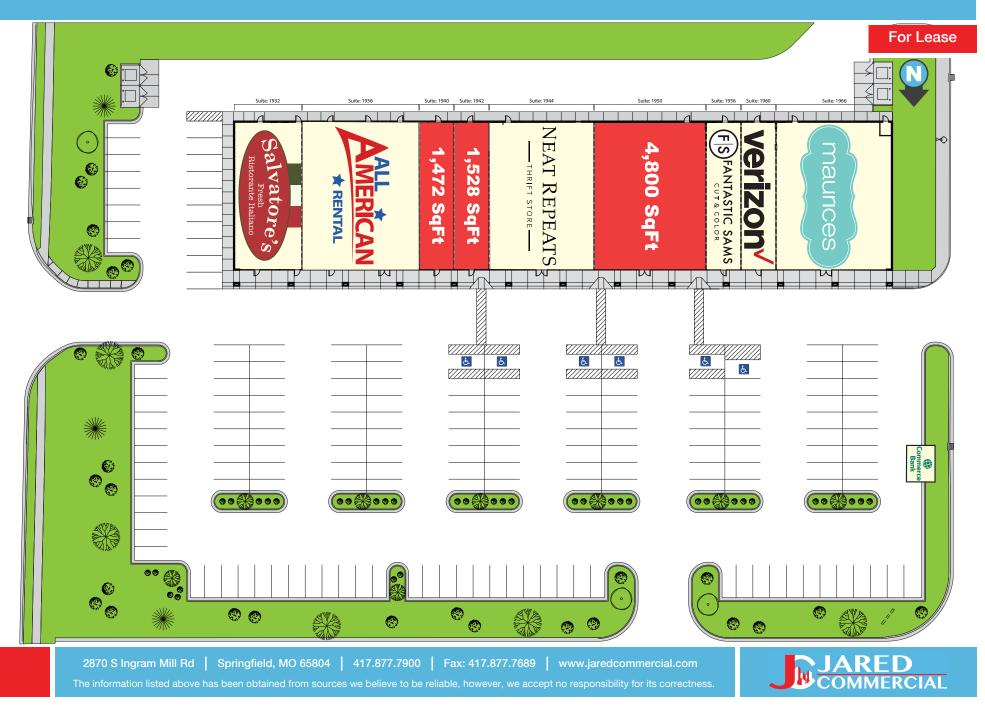


For Lease

AERCIAL

### **AVAILABLE SPACES**

### 1932-1966 W RETAIL LN, OZARK, MO 65721



SITE PLAN





#### 1932-1966 W RETAIL LN, OZARK, MO 65721



### 1932-1966 W RETAIL LN, OZARK, MO 65721

**RETAILER MAP** 





# h

### 1932-1966 W RETAIL LN, OZARK, MO 65721

**TRAFFIC COUNT MAP** 



### 1932-1966 W RETAIL LN, OZARK, MO 65721

#### 2870 S Ingram Mill Rd | Springfield, MO 65804 | 417.877.7900 | Fax: 417.877.7689 | www.jaredcommercial.com

The information listed above has been obtained from sources we believe to be reliable, however, we accept no responsibility for its correctness



POPULATION	1 MILE	5 MILES	10 MILES
TOTAL POPULATION	1,003	29,349	95,577
MEDIAN AGE	34.6	34.9	37.6
MEDIAN AGE (MALE)	33.9	33.9	36.6
MEDIAN AGE (FEMALE)	35.3	35.7	38.7
HOUSEHOLDS & INCOME	1 MILE	5 MILES	10 MILES
HOUSEHOLDS & INCOME TOTAL HOUSEHOLDS	395	<b>5 MILES</b> 11,374	<b>10 MILES</b> 37,624
TOTAL HOUSEHOLDS	395	11,374	37,624

#### **PROPERTY HIGHLIGHTS**

- Close proximity to Highway 65.
- Plenty of parking.
- Located in the Ozark Town Center development.
- High traffic area.
- Anchored by Walmart Super Center & Lowes Home Improvement.
- Great visibility.



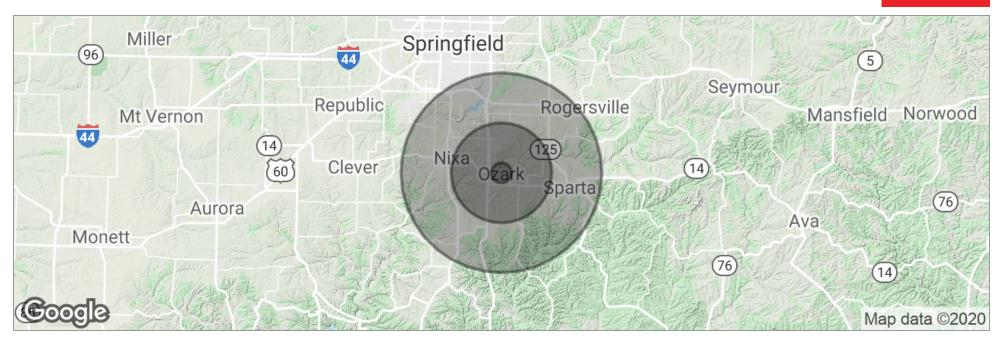
For Lease

### LOCATION MAPS

### 1932-1966 W RETAIL LN, OZARK, MO 65721

### DEMOGRAPHICS MAP

For Lease



	1 Mile	5 Miles	10 Miles
Total Population	1,003	29,349	95,577
Population Density	319	374	304
Median Age	34.6	34.9	37.6
Median Age (Male)	33.9	33.9	36.6
Median Age (Female)	35.3	35.7	38.7
Total Households	395	11,374	37,624
# of Persons Per HH	2.5	2.6	2.5
Average HH Income	\$51,148	\$62,693	\$72,600
Average House Value		\$180,960	\$218,681

\* Demographic data derived from 2010 US Census


2870 S Ingram Mill Rd | Springfield, MO 65804 | 417.877.7900 | Fax: 417.877.7689 | www.jaredcommercial.com



#### 1932-1966 W RETAIL LN, OZARK, MO 65721

ADVISOR BIO





#### **EDUCATION**

Bachelors Degree in Business Administration from University of Northern Colorado. Entrepreneurship Certificate from University of Northern Colorado CCIM Candidate Missouri and Colorado Real Estate License Business Brokerage Certificate- VR

#### **MEMBERSHIPS**

CCIM, ICSC, NAR, MAR.

JARED COMMERCIAL 2870 S Ingram Mill Rd Ste A Springfield, MO 65804 417.877.7900

2870 S Ingram Mill Rd | Springfield, MO 65804 | 417.877.7900 | Fax: 417.877.7689 | www.jaredcommercial.com



#### 1932-1966 W RETAIL LN, OZARK, MO 65721

**ADVISOR BIO** 



MO #2012016985



#### **EDUCATION**

BA - Drury University Real Estate License

#### **MEMBERSHIPS**

BOMA International ICSC Missouri Realtors National Association of Realtors

> JARED COMMERCIAL 2870 S Ingram Mill Rd Ste A Springfield, MO 65804

417.877.7900

2870 S Ingram Mill Rd | Springfield, MO 65804 | 417.877.7900 | Fax: 417.877.7689 | www.jaredcommercial.com

