

PRICE REDUCED

FORSALE

DEVELOPMENT SITE 2± ACRES



CONTACT:

Folendore Road

Gray, Jones County, Georgia 31032

REDUCED SALES PRICE: \$19,900 \$15,000

THOMAS RHODES EXCLUSIVE AGENT trhodes@cbcworldwide.com Office: (478) 746-8171 Cell: (706) 615-5233

Coldwell Banker Commercial Eberhardt & Barry 990 Riverside Drive Macon, Georgia 31201 (478) 746-8171



AERIAL PARCEL MAP / PROPERTY OVERVIEW

Folendore Road Gray, Jones County, Georgia 31032



- Located eight miles from Downtown Gray
- 2± Acres
- 284'± frontage; 365'± depth
- Topography: Wooded, slightly above road grade

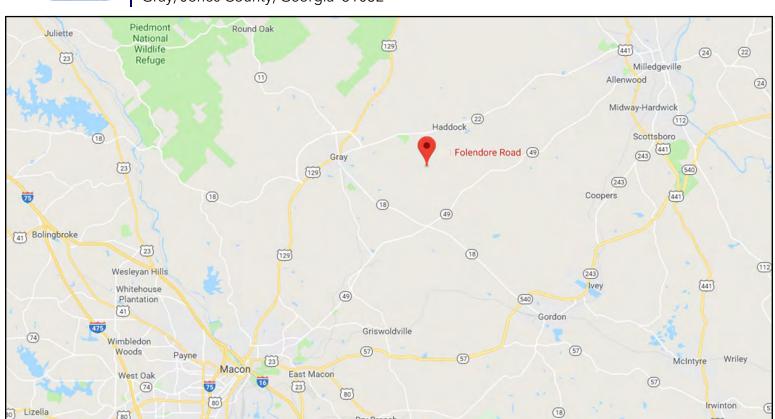


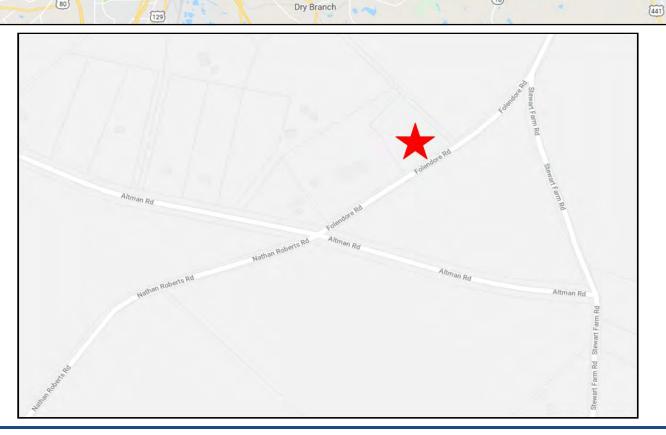


Lizella

(80)

MAPS Folendore Road Gray, Jones County, Georgia 31032









Demographic and Income Profile

Jones County, GA Jones County, GA (13169) Geography: County

Source; U.S. Census Bureau, Census 2010 Summary File 1. Esri forecasts for 2018 and 2023.

Prepared by Esri

Summary	Cer	nsus 2010		2018		202
Population		28,669		29,034		29,58
Households		10,586		10,610		10,76
Families	7,973		7,911		7,99:	
Average Household Size	2.68			2.71		2.7
Owner Occupied Housing Units	8,530			8,617		8,80
Renter Occupied Housing Units	2,056			1,993		1,96
Median Age	38.6			40.2		41.
Frends: 2018 - 2023 Annual Rate		Area		State		Nation
Population		0.37%		1.10%		0.83
Households		0.29%		1.08%		0.79
Families		0.20%		0.99%		0.71
Owner HHs		0.42%		1.52%		1.16
Median Household Income		2.22%		1.68%		2.50
Treater Productions Street Ind		5.65	2018		2023	
Households by Income			Number	Percent	Number	Perce
<\$15,000			989	9.3%	847	7.9
\$15,000 - \$24,999			1,160	10.9%	1,027	9.5
\$25,000 - \$34,999			1,235	11.6%	1,114	10.3
\$35,000 - \$49,999			1,337	12.6%	1,258	11.7
\$50,000 - \$74,999			2,054	19.4%	2,029	18.8
\$75,000 - \$99,999			1,505	14.2%	1,638	15.2
\$100,000 - \$149,999			1,348	12.7%	1,539	14.3
\$150,000 - \$199,999			520	4.9%	641	6.0
\$200,000+			462	4.4%	672	6.2
\$200,000 1			402	4.470	0/2	0.2
Median Household Income			\$55,188		\$61,580	
Average Household Income			\$74,006		\$86,432	
Per Capita Income			\$27,444		\$31,848	
	Census 20	010		018		123
Population by Age	Number	Percent	Number	Percent	Number	Perce
0 - 4	1,890	6.6%	1,766	6.1%	1,725	5.8
5 - 9	2,027	7.1%	1,906	6.6%	1,900	6.4
10 - 14	2,197	7.7%	1,942	6.7%	2,032	6.9
15 - 19	2,103	7.3%	1,757	6.1%	1,851	6.3
20 - 24	1,475	5.1%	1,662	5.7%	1,418	4.8
25 - 34	3,250	11.3%	3,660	12.6%	3,655	12.4
35 - 44	4,010	14.0%	3,581	12.3%	3,659	12.4
45 - 54	4,497	15.7%	3,995	13.8%	3,766	12.7
55 - 64	3,634	12.7%	4,081	14.1%	4,056	13.7
65 - 74				10.3%		
75 - 84	2,201	7.7%	3,004	4.4%	3,371	11.4
85+	1,020 365	3.6%	1,280 400		1,688 459	5.7
03+	Census 20	1.3%		1.4%		1.6)23
name and partition						
Race and Ethnicity	Number	Percent	Number	Percent 71.6%	Number	Perce
White Alone	20,989	73.2%	20,799		20,853	70.5
Black Alone	7,008	24.4%	7,355	25.3%	7,659	25.9
American Indian Alone	63	0.2%	93	0.3%	119	0.4
Asian Alone	187	0.7%	179	0.6%	180	0.6
Pacific Islander Alone	3	0.0%	3	0.0%	3	0.0
Some Other Race Alone	103	0.4%	150	0.5%	194	0.7
Two or More Races	316	1.1%	455	1.6%	572	1.9
Hispanic Origin (Any Race)	315	1.1%	487	1.7%	637	2.2



0.2 0

Population

2018 Household Income

\$75K - \$99K

14.2%

Demographic and Income Profile

Jones County, GA Jones County, GA (13169) Geography: County

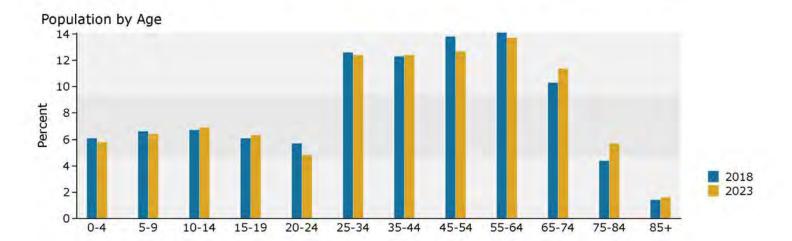
Households

Prepared by Esri

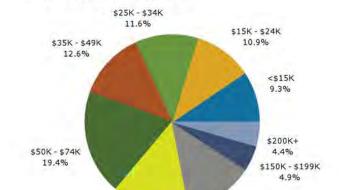
USA

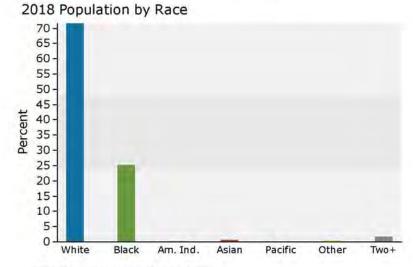
Median HH Income





Families





2018 Percent Hispanic Origin: 1.7%

Owner HHs

\$100K - \$149K

12.7%