

For Sale

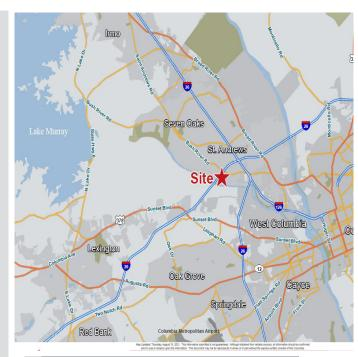
±6.06 Acres Signalized Intersection



Augusta Road at Cedarcrest Drive Lexington, SC

Property Features

- ±6.06 acres of commercial land for sale in Lexington, SC
- Located at a signalized intersection with ±295 feet of road frontage on Augusta Road
- 1.5 miles from I-20
- 2.0 miles from the Highway 378 and W. Main Street intersection
- Zoning: ID, Intensive Development, Lexington County
- Traffic Count: 29,300
- Sewer is in close proximity
- Sale price: \$1,200,000



For more information:

Ben Kelly, CCIM

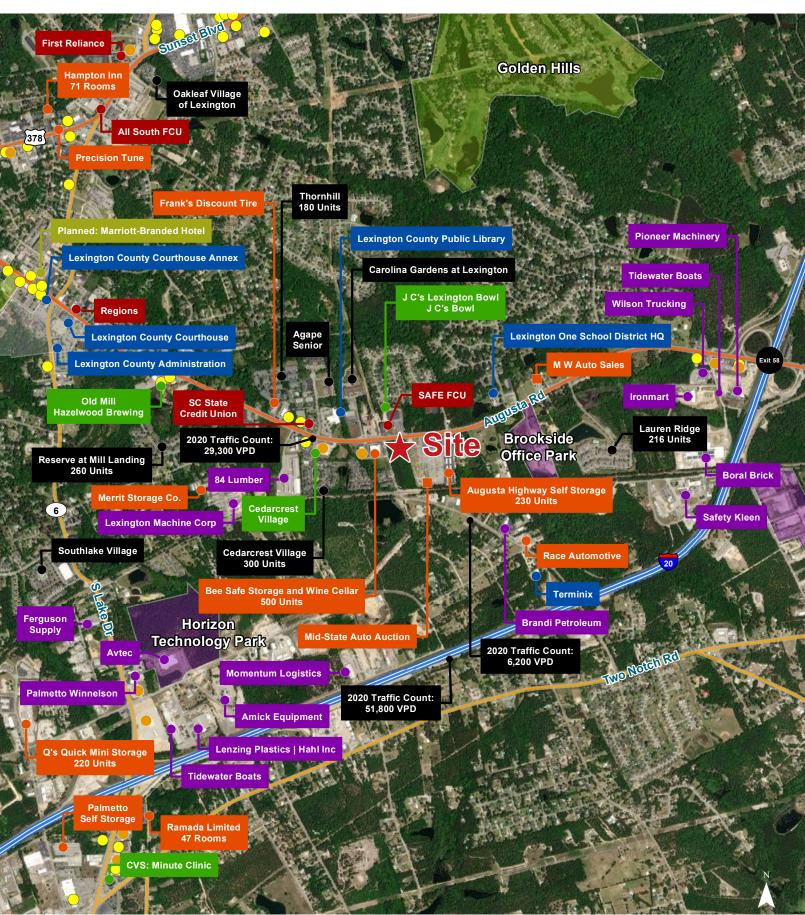
803.744.9830 • bkelly@naicolumbia.com

Patrick Chambers

803.744.9857 • pchambers@naicolumbia.com

NO WARRANTY OR REPRESENTATION, EXPRESS OR IMPLIED, IS MADE AS TO THE ACCURACY OF THE INFORMATION CONTAINED HEREIN, AND THE SAME IS SUBMITTED SUBJECT TO ERRORS, OMISSIONS, CHANGE OF PRICE, RENTAL OR OTHER CONDITIONS, PRIOR SALE, LEASE OR FINANCING, OR WITHDRAWAL WITHOUT NOTICE, AND OF ANY SPECIAL LISTING CONDITIONS IMPOSED BY OUR PRINCIPALS NO WARRANTIES OR REPRESENTATIONS ARE MADE AS TO THE CONDITION OF THE PROPERTY OR ANY HAZARDS CONTAINED THEREIN ARE ANY TO BE IMPLIED.

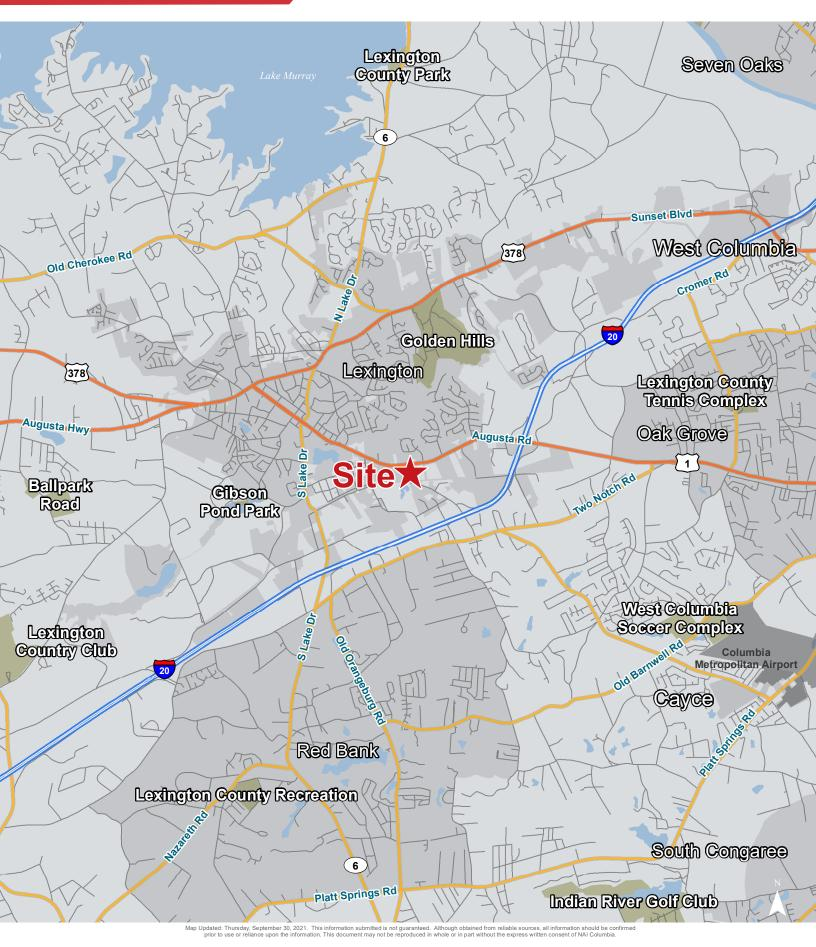
807 Gervais Street, Suite 200 Columbia, South Carolina 803.254.0100 naicolumbia.com



fap Updated: Thursday, September 30, 2021. This information submitted is not guaranteed. Although obtained from reliable sources, all information should be confirmed prior to use or reliance upon the information. This document may not be reproduced in whole or in part without the express written consent of NAI Avant.

NColumbia

Location



NColumbia

Augusta Rd & Cedarcrest Dr Lexington, SC 29072

N Columbia

Demographic Profile

Augusta Road and Cedarcrest | Lexington, South Carolina

	1 Mile	3 Miles	5 Miles		1 Mile	3 Miles	5 Miles
Population				Median Household Income			
2010 Census	5,277	33,154	73,233	2021 Estimate	\$65,448	\$70,270	\$73,060
2021 Estimate	5,859	38,894	88,502	2025 Projection	\$70,171	\$77,292	\$79,571
2025 Projection	6,254	41,941	96,294				
% Chg. 2021-2025	6.7%	7.8%	8.8%	Average Household Income			
				2021 Estimate	\$84,961	\$91,464	\$94,311
Households				2025 Projection	\$94,268	\$101,465	\$104,848
2010 Census	2,246	12,954	28,221				
2021 Estimate	2,504	15,296	34,059	Per Capita Household Income			
2025 Projection	2,673	16,533	37,046	2021 Estimate	\$36,008	\$36,064	\$36,398
				2025 Projection	\$39,949	\$40,096	\$40,449
Families							
2010 Census	1,417	8,817	19,914	2021 Household Income Dist.			
2021 Estimate	1,532	10,157	23,604	Less than \$15,000	7.9%	6.6%	6.3%
2025 Projection	1,623	10,907	25,556	\$15,000 - \$24,999	9.3%	8.6%	8.2%
				\$25,000 - \$34,999	4.1%	6.7%	6.2%
2021 Age Dist.				\$35,000 - \$49,999	11.2%	11.5%	12.3%
0 - 4	6.3%	5.6%	6.0%	\$50,000 - \$74,999	24.4%	19.3%	18.1%
5 - 9	6.1%	5.9%	6.4%	\$75,000 - \$99,999	12.9%	14.8%	15.1%
10 - 14	6.1%	6.1%	6.7%	\$100,000 - \$149,999	15.9%	17.6%	17.7%
15 - 19	5.9%	5.8%	6.1%	\$150,000 - \$199,999	9.1%	7.8%	8.5%
20 - 24	9.7%	6.2%	5.6%	\$200,000 and Up	5.1%	7.1%	7.8%
25 - 34	16.9%	14.6%	13.6%				
35 - 44	13.4%	13.9%	14.1%	2021 Housing Data			
45 - 54	13.0%	13.1%	13.4%	Owner Occ. Housing Units	1,289	11,075	26,329
55 - 64	10.9%	13.1%	13.1%	Renter Occ. Housing Units	1,215	4,221	7,730
65 - 74	7.5%	9.4%	9.3%				
75 - 84	3.3%	4.4%	4.2%	2021 Business Data			
85+	0.9%	1.7%	1.4%	Total Businesses:	2,655	18,969	30,094
				Total Employees:	5,859	38,894	88,502
Median Age							
2010 Census	34.2	36.8	36.7	Average Household Size			
2021 Estimate	34.4	38.8	38.8	2010 Census	2.35	2.46	2.54
2025 Projection	34.8	39.7	39.5	2021 Estimate	2.34	2.46	2.56
				2025 Projection	2.34	2.46	2.56

This document may not be reproduced in part or in whole without the express written permission of NAI Columbia. Source: ESRI Business Analyst Online