

4911 WEST MERCURY BLVD

HAMPTON, VA 23605



4911 WEST MERCURY BLVD

HAMPTON, VA 23605

PROPERTY OVERVIEW





OFFERING SUMMARY

Sale Price: \$625,000

Price / SF: \$106.29

Lot Size: 0.99 Acres

Year Built: 1965

Building Size: 5,880 SF

Zoning: C-2

PROPERTY OVERVIEW

Property is conveniently located on W. Mercury Boulevard between I-64 and the James River Bridge in the City of Hampton (near the Hampton/Newport News city line). The lot features approximately 180' feet of road frontage and 2 curb cuts.

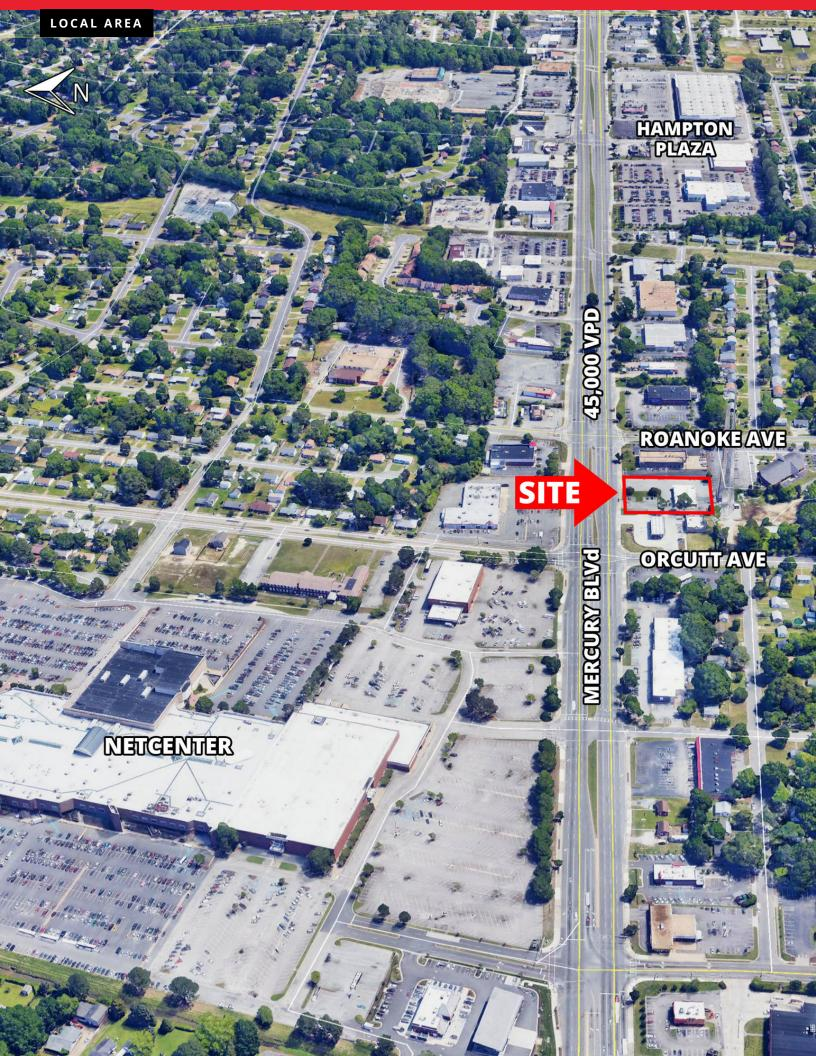
PROPERTY HIGHLIGHTS

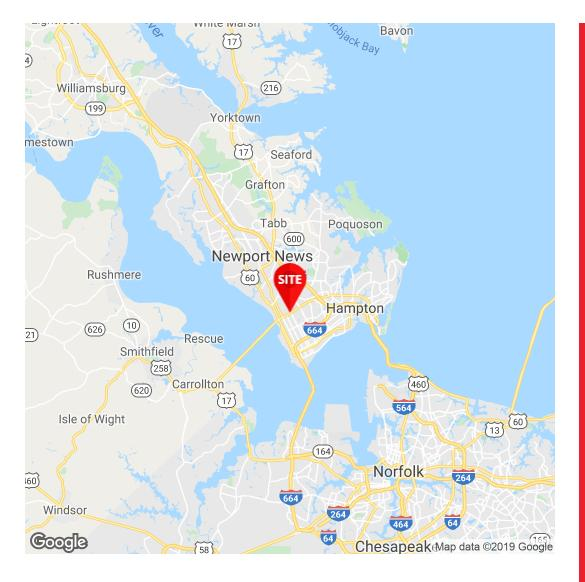
- Located in the Hampton Urban Enterprise Zone (https://hampton.gov/2240/ Hampton-Enterprise-Zone-Program)
- Multiple bus stops nearby
- · Approximately 50-55 parking spaces
- Roof and Rooftop HVAC units replaced in 2013

DEMOGRAPHICS	1 Mile	3 Miles	5 Miles
Total Households:	5,828	30,722	59,568
Total Population:	13,223	74,544	144,189
Average HH Income:	\$49,113	\$51,748	\$53,734

DIVARIS REAL ESTATE INC // 200 SOUTH 10TH STREET, SUITE 1010, RICHMOND, VA 23219 // DIVARIS.COM

PROPERTY OVERVIEW // 2



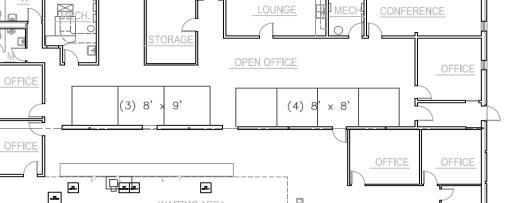




Debbie Wake Senior Vice President 804.225.4010 Dwake@divaris.com

Fred Karp Senior Vice President 804.786.0406 Fred.karp@divaris.com

Kyle Vernon Senior Real Estate Analyst 804.225.3771 Kvernon@divaris.com



OFFICE

OFFICE

Floorplan has not been field verified.

The information contained herein should be considered confidential and remains the sole property of Divaris Real Estate, Inc. at all times. Although every effort has been made to ensure accuracy, no liability will be accepted for any errors or omissions. Disclosure of any information contained herein is prohibited except with the express written permission of Divaris Real Estate, Inc.