

For Sale Land

9.7 Acres



975 E. Masten Circle - Industrial

Milford, DE 19963

Property Features

- \$1,250,000. \$128,866./acre
- 9.70 Acres
- Zoning: I-1 (Limited Industrial District)
- Public Water & Sewer is to the site
- Site plan available
- Many national retailers and housing in the area.
- Taxes 2019 \$1,278.65
- Just off Rts. 113 &1 in the West Milford Industrial Park
- Ready for development!
- Don't wait you might miss it!

- •Located between the beaches, Dover and Georgetown
- •Great opportunity for light manufacturing, storage, distribution, contractors or many other uses
- •Build up to 100,000 SF

For more information:

Lorraine Sheldon

302 322 9500 • C: 302 561 0385 • lorrainesheldon@emoryhill.com

Ann Bailey, CCIM

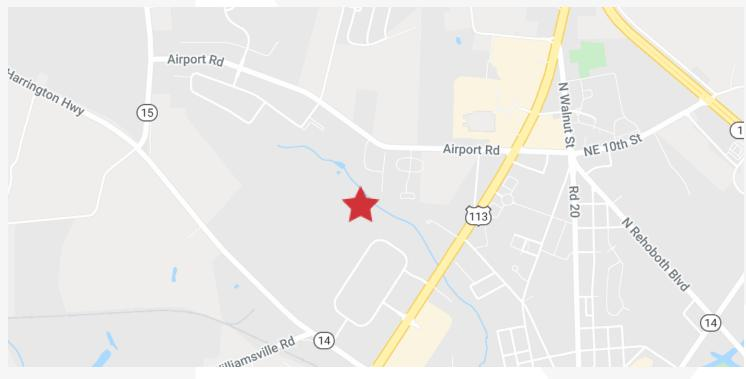
302 827 4940 • C: 215 292 6100 • annbailey@emoryhill.com

NO WARRANTY OR REPRESENTATION, EXPRESS OR IMPLIED, IS MADE AS TO THE ACCURACY OF THE INFORMATION CONTAINED HEREIN, AND THE SAME IS SUBMITTED SUBJECT TO ERRORS, OMISSIONS, CHANGE OF PRICE, RENTAL OR OTHER CONDITIONS, PRIOR SALE, LEASE OR FINANCING, OR WITHDRAWAL WITHOUT NOTICE, AND OF ANY SPECIAL LISTING CONDITIONS IMPOSED BY OUR PRINCIPALS NO WARRANTIES OR REPRESENTATIONS ARE MADE AS TO THE CONDITION OF THE PROPERTY OR ANY HAZARDS CONTAINED THEREIN ARE ANY TO BE IMPLIED.

Emory Hill Real Estate Services Inc 10 Corporate Circle, New Castle, DE 19720 302 322 9500

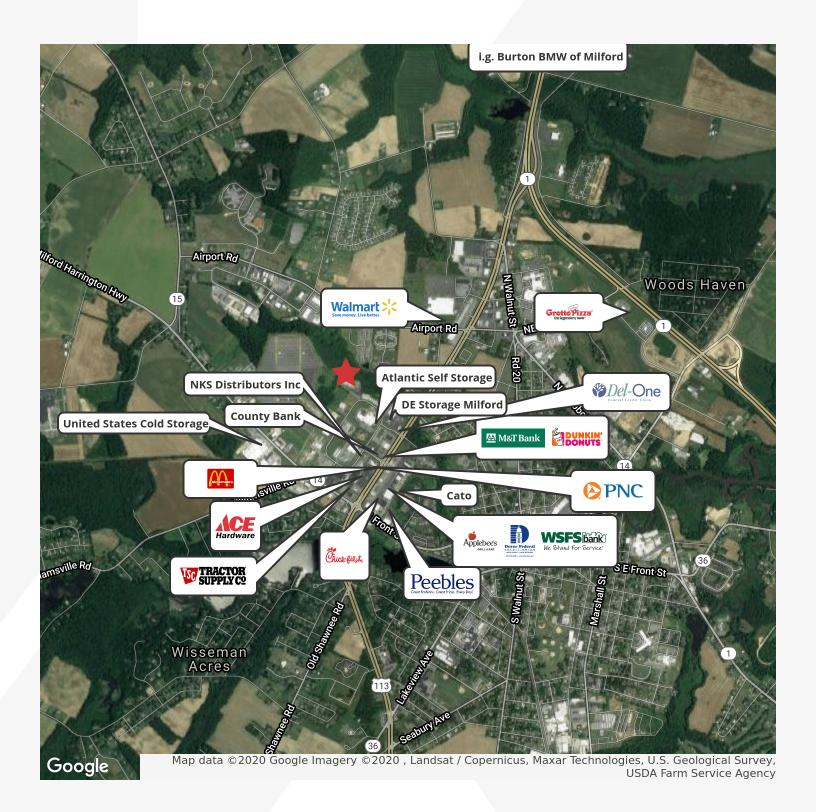
For Sale Land





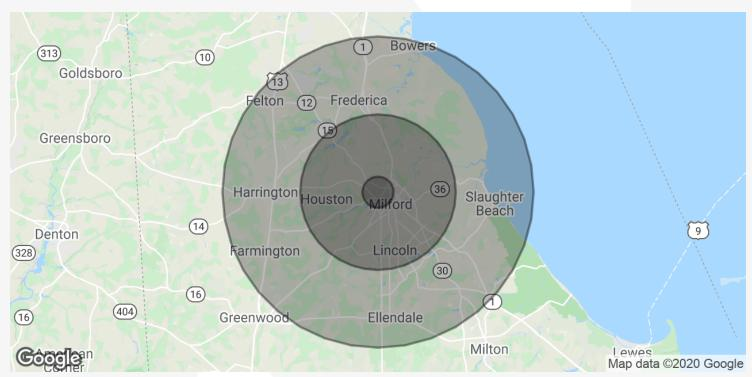


For Sale - Retailer Map Land





For Sale Land



POPULATION	1 MILE	5 MILES	10 MILES
Total Population	1,301	19,407	54,556
Median age	40.4	40.8	40.0
Median age (Male)	37.3	38.9	38.9
Median age (Female)	41.9	42.4	41.0
HOUSEHOLDS & INCOME	1 MILE	5 MILES	10 MILES
Total households	525	7,531	20,271
# of persons per HH	2.5	2.6	2.7
Average HH income	\$48,852	\$56,609	\$61,522
Average house value	\$206,062	\$216,393	\$236,366

^{*} Demographic data derived from 2010 US Census

