

Website: <u>www.VictorWeinberger.com</u> E-Mail: <u>Victor@VictorWeinberger.com</u>

EXCLUSIVE For Sale or Rent: Elmhurst Commercial Building

79-21 Queens Blvd, Elmhurst, NY, 11373 (Block# 1538 Lot# 4)

Offered for Sale: \$3,750,000

Offered for rent: \$175,000 a year (Triple Net Lease)

Video can be seen at: https://youtu.be/GZ9eqx9Xq-Q (right Click On Link)

- * Description: Restaurant Commercial Building w/Certificate of Occupancy for 396 persons.
- * LOT SIZE: 68 x 120 (Becomes L-Shape in the rear portion of building. See tax survey & tax map)
- * BUILDING SIZE: 7,500 SF + 2,500 SF Legal Mezzanine. Total SF = 10,000 Square Feet
- * **Zoning: M1-1.**
- * 60,000+ daily car traffic. Nearly 200,000 people within a 1 mile radius.
- * Ideal Use: Restaurant, catering, medical, school, religious, many retail, community center, etc.
- * RE: Taxes \$48,268 per year



The asking price for the property was based on the information given to us by the owner(s) of the property and obtained from sources we deem reliable. Because Re/Max Team cannot guarantee this information, we suggest that the purchaser(s) do their own independent study pertaining to size, zoning analysis, as well as, the proper buildable square footage allowed on this property.



79-21 Queens Blvd Overview

Address

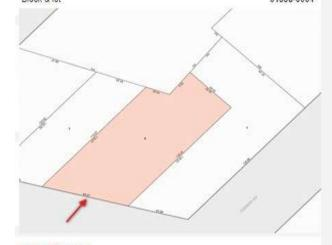
 Primary address
 7921 Queens Blvd

 Zip code
 11373

 Neighborhood
 Elmhurst

 Borough
 Queens

 Block & lot
 01538-0004



Property Taxes

Tax class	4
Current tax bill	\$48,268
Projected tax bill	\$51,921

Lot

Lot sqft	8,760
Lot dimensions	68.75 ft x 118.25 ft
Ground elevation	24 ft
Corner lot	No

Zoning

Zoning districts	M1-1
Zoning map	9d

Building

Building class	One Story Retail Building (K1)
Building sqft	7,495
Building dimensions	60 ft x 120 ft
Buildings on lot	1
Stories	1
Roof height	15 ft
Year built	1921 (estimated)

Style	Auto dealer	
Structure class	Masonry	
Construction type	C grade	

Use

Commercial units	1
Retail sqft	7,495
Certificate(s) of occupancy	

Floor Area Ratio (FAR)

Commercial FAR	1
Facility FAR	2.4
FAR as built	0.86
Allowed usable floor area	8,760
Usable floor area as built	7,534
Unused FAR	1,226





TAX MAP





CERTIFICATE OF OCCUPANCY (page 1)



Certificate of Occupancy

Page 1 of 2

CO Number: 402488410F

This certifies that the premises described herein conforms substantially to the approved plans and specifications and to the requirements of all applicable laws, rules and regulations for the uses and occupancies specified. No change of use or occupancy shall be made unless a new Certificate of Occupancy is issued. This document or a copy shall be available for inspection at the building at all reasonable times.

A.	Borough: Queens Address: 79-21 QUEENS BOULEVARD Building Identification Number (BIN): 40	Block Nu Lot Num 038522 Building	ber(s):	01538 4 Altered	Certificate Type: Effective Date:	Final 10/04/2011
	For zoning lot metes & bounds, please se	ee BISWeb.				
В.	Construction classification: Building Occupancy Group classification Multiple Dwelling Law Classification:	2		ior to 1968 Co		
	No. of stories: 1	Height in feet: 22	2	1	No. of dwelling unit	ts: 0
C.	Fire Protection Equipment: None associated with this filing.					
D.	Type and number of open spaces: None associated with this filing.					
E.	This Certificate is issued with the following None	ng legal limitations:				
	Borough Comments: None					

Borough Commissioner

Commissioner

DOCUMENT CONTINUES ON NEXT PAGE



CERTIFICATE OF OCCUPANCY (page 2)



Certificate of Occupancy

Page 2 of 2

CO Number: 402488410F

All Buil	ding Code					ignations, except RES, COM, or PUB which roup designations.
Floor From To	persons	Live load lbs per sq. ft.	Building Code occupancy group	Dwelling or Rooming Units	Zoning use group	Description of use
MEZ	66	60	F-4		12	ACCESSORY USES TO CABARET OFFICES MEZZANINE SEAT'G DJ BOOTH THIS IS NOT AN ADULT ESTABLISHMENT
001	330	OG	F-4		12	EAT'GDRINK'G ESTAB WITH ENTERTAIN AND A CAPACITY OF MORE THAN 200 PERSONS OR ESTABLISHMENTS OF ANY CAPCITY WITH DANCING (CABARET)/LOCKERS/KITCHEN/BAR/DANCING, STAGE/ACCESSORY ROOM/TOILET MECHANICAL ROOM/STORAGE/LOUNGE/SAFE AREA/AND BAR

Borough Commissioner

Commissione

402488410/000 10/4/2011 3:10:49 PM

END OF DOCUMENT



PLACE OF ASSEMBLY CERTIFICATE






Bar – Dance Floor - Mezzanine View: As Seen from The East Side Entrance



Bar – Dance Floor - Mezzanine View: As Seen from The West Side Entrance



Bar - Dance Floor - VIP Area - Mezzanine View: As Seen from DJ Booth





PANORAMIC BAR - DANCE FLOOR - MEZZANINE VIEW



Mezzanine Area Private Room 1 (South Wing)



Mezzanine Area Private Room 1 (North Wing)





MEZZANINE PRIVATE OFFICE VIP ROOM



MEZZANINE OFFICE OVERLOOKING CLUB



MEZZANINE AREA OVERLOOKING BAR AND VIP AREA





Kitchen Area (front to rear view)



Kitchen Area (rear to front view)



Restrooms (there are 4 in the building)





FRONT RESTAURANT Wide View Showing Counter and Seating area



FRONT RESTAURANT Panoramic Seating area view and Queens Blvd View



PANORAMIC VIEW









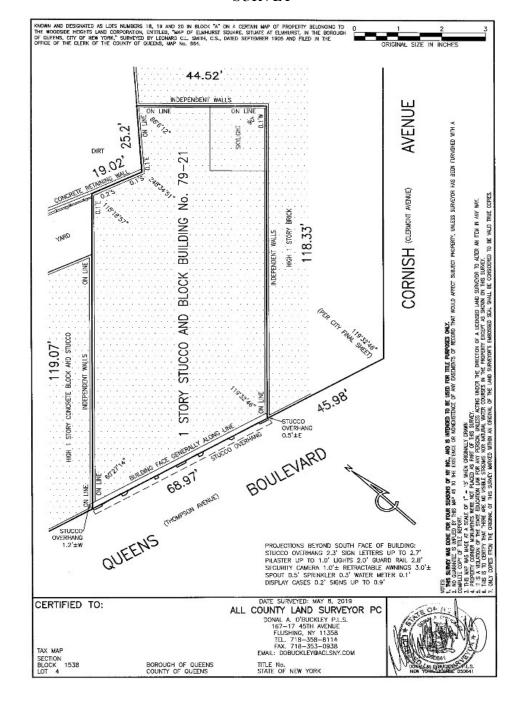


SUBWAY DISTANCE MAP





SURVEY



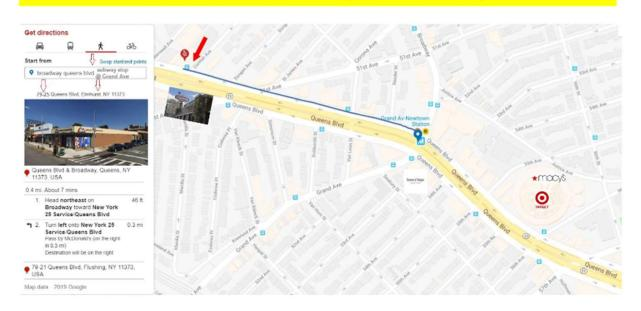


AREA STORES - LANDMARKS - TRANSPORTION MAP WITHIN 10 BLOCKS FROM THE SUBJECT





BUS STOP IS IN FRONT OF THE PROPERTY. SUBWAY IS 0.3 MILES (5 Minute walk)



Elmhurst Hospital:0.7 MilesQueens Center Mall:0.7 MilesLaGuardia Airport:3.9 MilesKennedy Airport:9.6 MilesMidtown Manhattan:5.1 MilesQueens College:4.6 MilesLong Island Expsway:0.7 MilesBQE Expressway:0.8 milesGrand Central Pkwy:1.3 Miles

Nearby

TRANSPORTATION

🙆 🕟 at Elmhurst Av 0.32 miles

🙆 🕟 at Grand Av 0.41 miles

귥 at 82nd St-Jackson Heights 0.65 miles

📵 🙆 🔼 🕝 at Roosevelt Av-Jackson Hts 0.68 miles

🗈 🙆 🙆 🥷 👩 at Broadway-74th St 0.71 miles

SCHOOLS

District 24 - Schools zoned for this address:

I.S. 5 - the Walter Crowley Intermediate School (06,07,08,SE)

P.S. 007 Louis F. Simeone (PK,0K,01,02,03,SE)

Newtown High School (09,10,11,12,SE)

the 51 Avenue Academy (the Path to Academic Excellence) (04,05,SE)

Disclaimer: School attendance zone boundaries are not guaranteed to be accurate – they are provided by a third party and subject to change. Check with the applicable school district prior to making a decision based on these boundaries.