

### AVAILABLE: 20,725 SF



#### **PROJECT HIGHLIGHTS:**

- Easy access to and from Interstate 17
- Located between Lowe's, Home Depot, Best Buy and Fry's Electronics Store
- Preferred C-2 zoning
- Perfect for large box users that don't want to be buried by, but want to be close to Metro Center
- Large monument signage available
- Full signal for easy ingress/egress
- 2nd generation grocery space with ample parking and single truck well

<b>DEMOGRAPHICS</b>	<u>1 MILE</u>	<u>3 MILES</u>	<u>5 MILES</u>	
2016 Population	21,109	142,983	408,237	
Employee Population	5,640	72,486	186,492	
Average HH Income	\$48,372	\$58,770	\$61,853	

#### TRAFFIC COUNTS:

Thunderbird Rd: 45,658 VPD | I-17: 164,000 VPD

lated by your tax, financial and legal advisors. You and your advisors should conduct a co



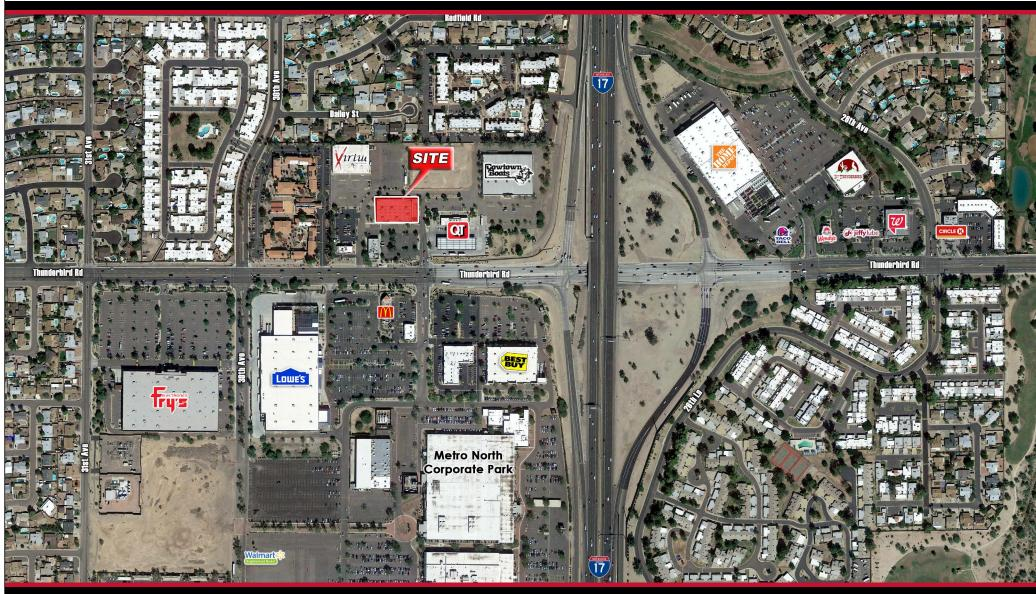
#### FOR INFORMATION CONTACT:

Martin Leon Associate 480.405.2098 - office mleon@gpsaz.com

#### www.gpsaz.com

guarantee, warranty or representation about it. It is your responsibility to of the property. The value of this transaction to you depends on tax and a our activation the visitability the account for warrande CPB Patril





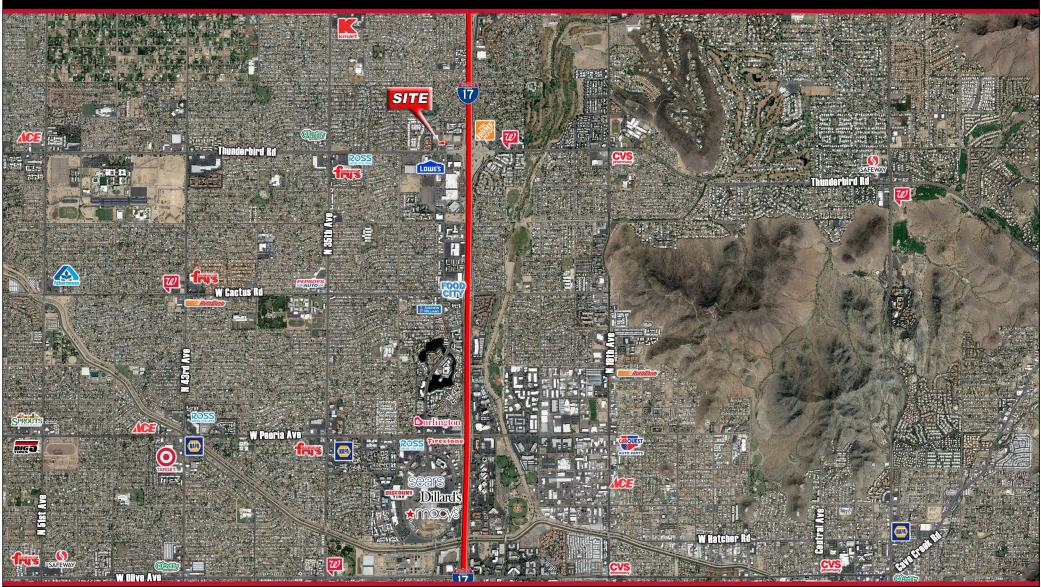
#### FOR INFORMATION CONTACT:

Martin Leon Associate 480.405.2098 - office mleon@gpsaz.com



GPS RETAIL ADVISORS 6900 E. 2nd Street Scottsdale, AZ 85251 www.gpsaz.com





#### FOR INFORMATION CONTACT:

Martin Leon Associate 480.405.2098 - office mleon@gpsaz.com

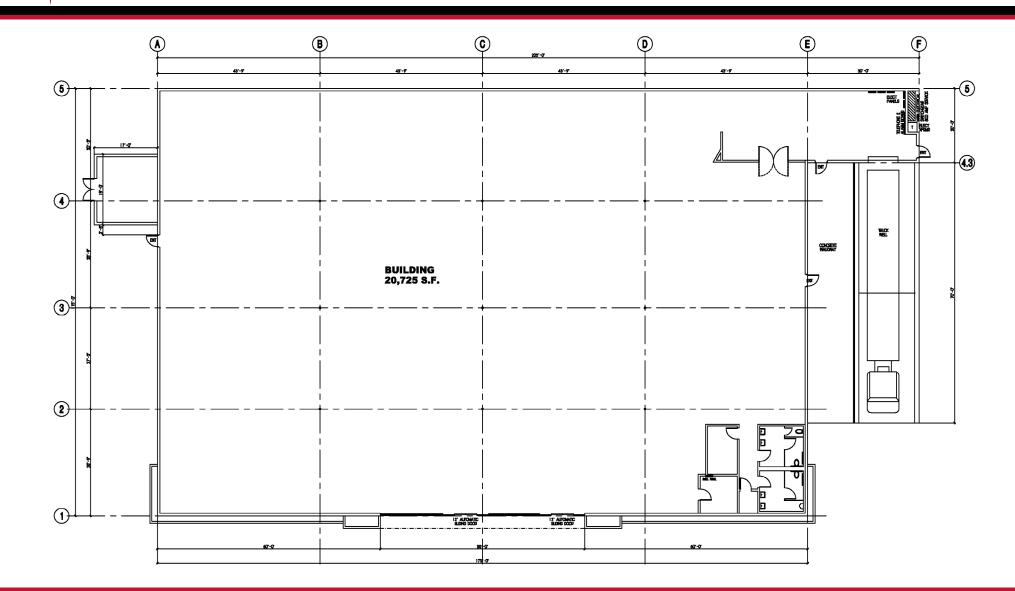


GPS RETAIL ADVISORS 6900 E. 2nd Street Scottsdale, AZ 85251 www.gpsaz.com

# RETAILADVISORS

## RARE ANCHOR SPACE OPPORTUNITY

NWC I-17 & THUNDERBIRD RD | PHOENIX, AZ



FOR INFORMATION CONTACT:

Martin Leon Associate 480.405.2098 - office mleon@gpsaz.com



GPS RETAIL ADVISORS 6900 E. 2nd Street Scottsdale, AZ 85251 www.gpsaz.com



	1 MILE RING 3.14 SQ/MI	3 MILE RING 28.27 SQ/MI	5 MILE RING 78.53 SQ/MI
POPULATION	0.14 0 0.11	20.27 0 001	10.00 0 4 111
2016 Population	21,109	142,983	408,237
2010 Population	19,160	131,066	378,523
% Proj Growth 2016 - 2021	10.6%	9.2%	8.4%
HOUSEHOLDS			
2016 Households	8,370	54,451	158,956
Family Households w Children	2,479	16,471	44,869
Persons Per Household	2.5	2.6	2.6
Employees	5,640	72,486	186,492
Employers	230	3,115	8,125
RACE			
% White	62.3%	62.4%	63.8%
% Black	4.2%	3.9%	4.1%
% Asian	2.9%	3.2%	3.4%
% Hispanic	26.1%	26.3%	24.6%
INCOME			
2016 Median Household Income	\$40,207	\$48,322	\$50,961
2016 Average Housheold Income	\$48,372	\$58,770	\$61,853
2016 Per Capita Income	\$19,222	\$23,027	\$24,703
HIGHEST EDUCATIONAL ATTAINMENT			
Education Base - Age 25+	13,717	93,599	270,948
Less than 9th Grade	5.2%	4.9%	4.8%
Some High School	7.7%	8.4%	7.8%
High School or GED	28.7%	29.0%	27.2%
Some College	30.5%	27.8%	27.6%
Associates Degree	8.6%	8.0%	8.9%
Bachelors Degree or Higher	19.2%	21.8%	23.7%
POPULATION by EMPLOYMENT TYPE			
% White Collar	59.3%	62.1%	64.3%
% Blue Collar	40.7%	37.9%	35.7%
AGE			
Median Age	35.0	36.9	37.8
HOUSING			
% Renter Occupied Housing Units	45.4%	38.5%	36.2%
% Owner Occupied Housing	44.5%	52.1%	54.2%