# AVAPAI RANCH EAST CUSIVE LISTING | PRESCOTT, ARIZONA

**LOCATION** Property is located just outside of Prescott, Arizona

**PRICE** Upon request

**SIZE** ±14,753 deeded acres

#### COMMENTS

- Adjacent to Prescott National Forest, State and private holdings
- Convenient access to I-40 via Williams Vallev Rd
- Wildlife, beautiful scenery and vistas
- Unique offering -close proximity to Juniper Mesa Wilderness area.



#### Pete Johnson | pjohnson@landadvisors.com 4900 North Scottsdale Road, Suite 3000, Scottsdale, Arizona 85251 ph. 480.483.8100 | www.landadvisors.com

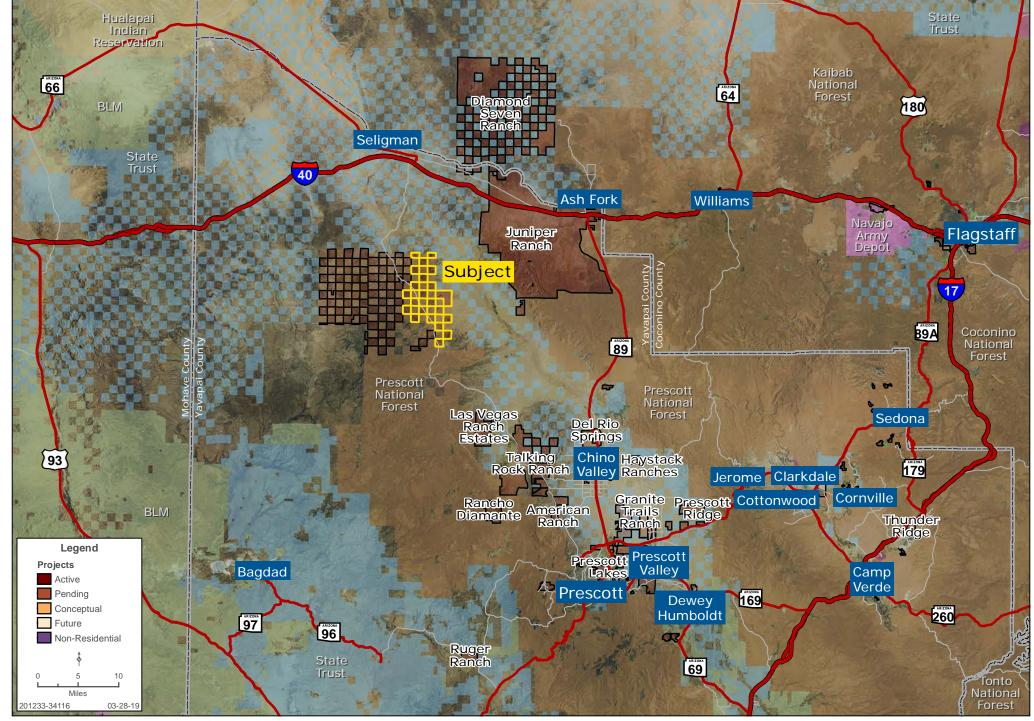
The information contained herein is from sources deemed reliable. We have no reason to doubt its accuracy but do not guarantee it. It is the responsibility of the person reviewing this information to independently verify it. This package is subject to change, prior sale or complete withdrawal. AZYavapai201233 - 5.29.19



#### **REGIONAL MAP**

Pete Johnson | 480.483.8100 | www.landadvisors.com



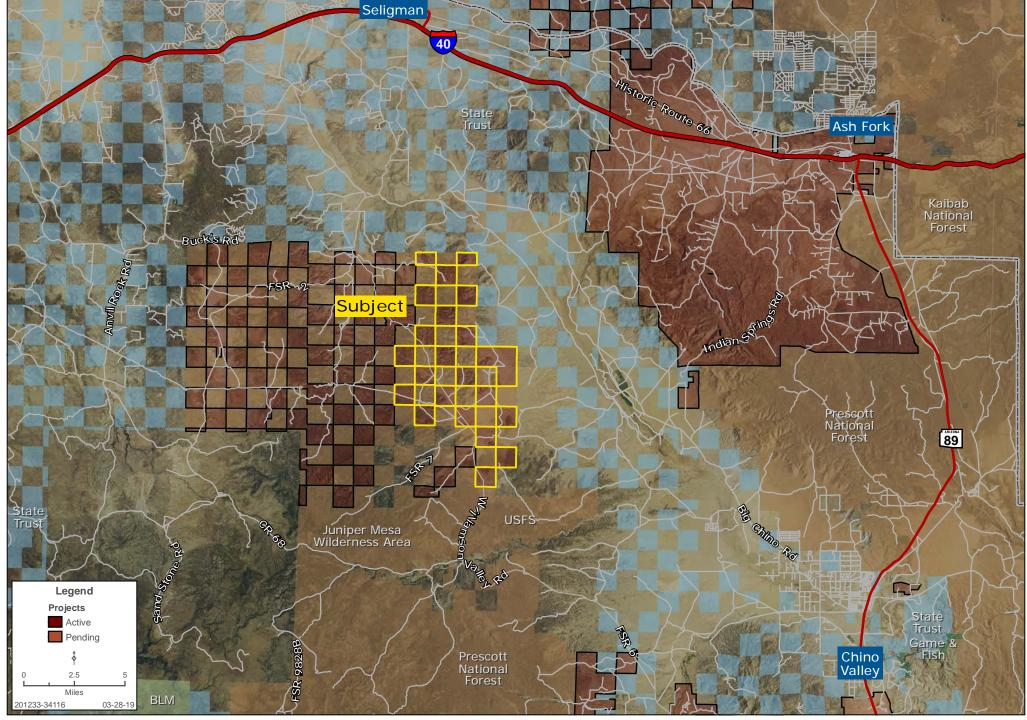


While the Land Advisors® Organization makes every effort to provide accurate and complete information, there is no warranty, expressed or implied, as to the accuracy, reliability or completeness of furnished data. This information can not be reproduced in part or whole without prior written permission. © 2019 The Land Advisors Organization. All rights reserved.

#### **SURROUNDING AREA MAP**

Pete Johnson | 480.483.8100 | www.landadvisors.com





While the Land Advisors® Organization makes every effort to provide accurate and complete information, there is no warranty, expressed or implied, as to the accuracy, reliability or completeness of furnished data. This information can not be reproduced in part or whole without prior written permission. © 2019 The Land Advisors Organization. All rights reserved.

#### **PROPERTY DETAIL MAP**

Pete Johnson | 480.483.8100 | www.landadvisors.com






While the Land Advisors® Organization makes every effort to provide accurate and complete information, there is no warranty, expressed or implied, as to the accuracy, reliability or completeness of furnished data. This information can not be reproduced in part or whole without prior written permission. © 2019 The Land Advisors Organization. All rights reserved.

### LOOKING NORTHEAST





## ACROSS THE CHINO VALLEY






# **YAVAPAI PRONGHORN**





# **ATKINS CAMP**





#### **HIDDEN VALLEY BEHIND ADKINS**





**JAVELINA** 





# **TYPICAL RANGE**



