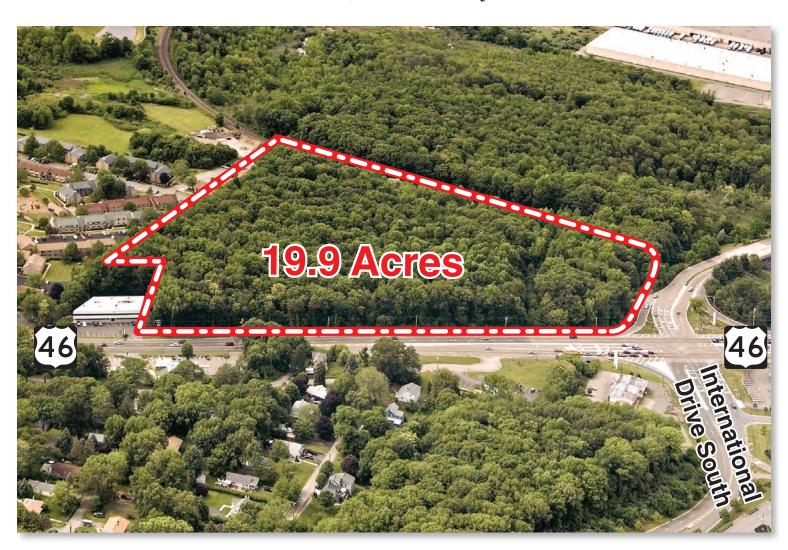
Vacant Land Mount Olive, New Jersey 07828



Demographics	3 mile	5 mile	7 mile
Population			
2024 (projection)	32,634	75,110	123,498
2019 (estimate)	32,626	75,045	123,602
2010 (census)	32,064	74,285	123,238
Number of HH			
2024 (projection)	13,321	30,036	49,341
2019 (estimate)	13,057	29,445	48,476
2010 (census)	12,364	27,896	46,121
Average HH Income			
2024 (projection)	\$130,865	\$156,045	\$161,594
2019 (estimate)	\$108,250	\$125,608	\$130,203
2010 (census)	\$87,642	\$94,903	\$99,863
Median Age			
2019 (estimate)	38.1	40.3	41.1
Daytime Population			
2019 (estimate)	18,750	46,333	79,559



Mount Olive, NJ

Vacant Land



Location:

Adjacent to the International Trade Zone in Morris County at 56 Route 46 at the intersection of Rt. 46 and I-80 in Mount Olive, New Jersey 07828.

Type:

GLA:

Parking:

Traffic:

Area Retailers:

Vacant Land – 19.9 Acres

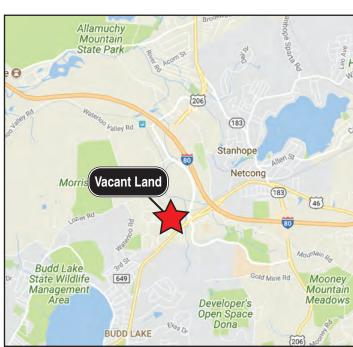
To be determined

To be determined

Two way average daily traffic 45,000 cars per day

ITC Crossing:

Walmart, TJ Maxx, Michael's, Bed Bath & Beyond, Lowe's, Old Navy, PetSmart, Pier 1 Imports, Panera Bread



RD Management LLC

Darren Sasso

212-265-6600 x354 dsasso@rdmanagement.com

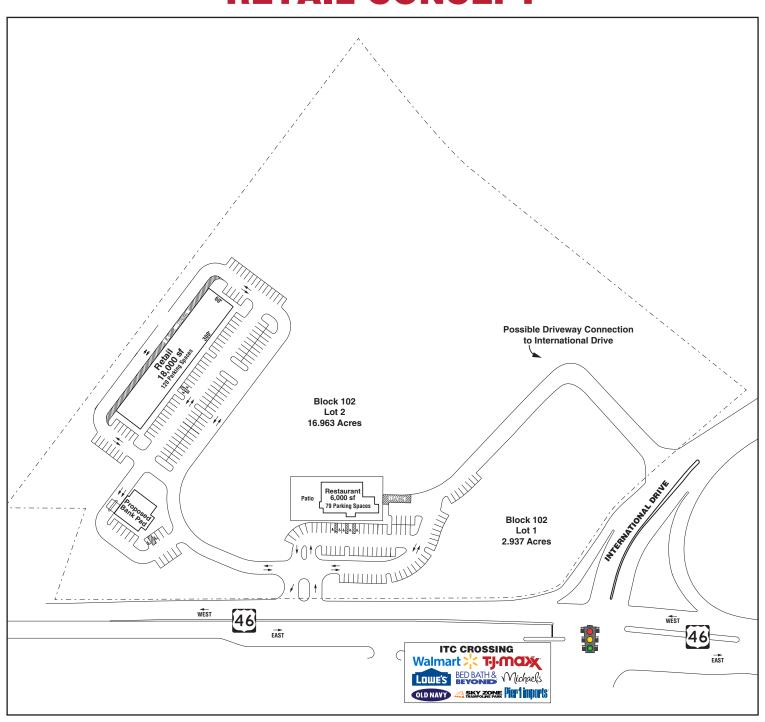
810 Seventh Avenue, 10th floor New York, NY 10019

Vacant Land

Route 46 & I-80 Mount Olive, New Jersey 07828



RETAIL CONCEPT



RESTAURANT CONCEPT

