

For SaleLight Industrial Building
74,210 SF



Fully Conditioned Industrial Building

100 Chesapeake Blvd., Elkton, Maryland 21921

Property Features

Upper Chesapeake Corporate Center

Land Size: 15.85 acresBuilding Size: 74,210 sf

Office Area (66 Offices): 23,025 sf

Production Area: 27,000 sfClean Rooms: 17,000 sf

Lab Area: 4,800 sf

Warehouse Area: 2,575 sf

• Cafeteria Area: 2,110 sf Secure Computer Server Room

Parking: 158 spaces with expansion possible



For more information:

David Morrison, CCIM

302 322 9500 x302 • C: 302 668 8700 • davemorrison@emoryhill.com



Property Summary

Sale Price: \$3,900,000

Lot Size: 15.85 Acres

Building Size: 74,210 SF

Dock High Doors:

Ceiling Height: 24.0 FT

Year Built: 1990

Renovated: 1997

Zoning: BI

Property Overview

74,210 SF Production/Office/Lab Facility on +/-15.85 Acres of Land zoned Business Industrial. Fully conditioned building. Equipped with 4 mezzanine wet lab spaces. Heavy Power. All utilities. Room for expansion. Will sell building or land separately. In Enterprise Zone.

Location Overview

Location: Upper Chesapeake Corporate Center

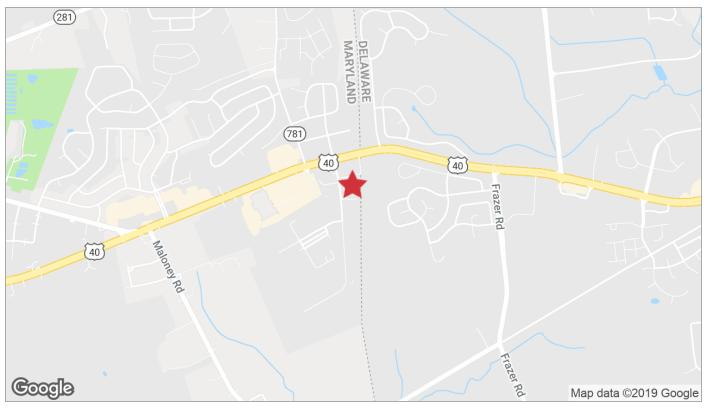
Municipality: Town of Elkton

Parcel Numbers: Maryland: 2340 1A; Delaware: 1102500025 &

1102500030

Year Built: 1989 & 1997







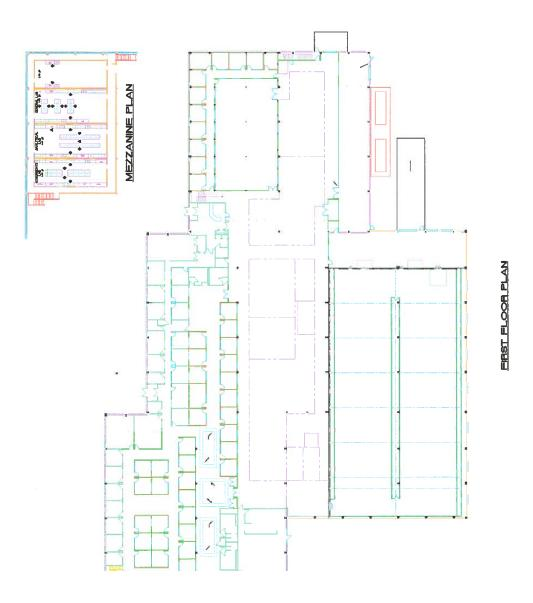




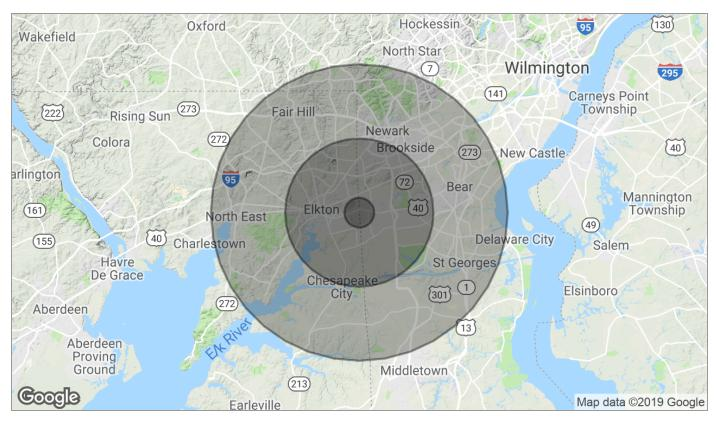




UPPER CHESAPEAKE PLANT DA	23,100 90, FT. 23,400 90, FT. 74,500 90, FT.	סבמר כסתאוו,	MUNICIPAL	MUNICHAL	21.13	M-I, MANUFACTURNG/R & D	ALACED ON THE RECOVERY PURCHA
UPPER CHES	STUARE FOOTAGES. PHODUCTION AND OPTICE ANDA. TOTAL BUILDING	ZONING HPOTMATICH: MANGEPALITY	WATER	SEW28	ACREACE	ZOMBNC	POSSIBLE EXPANSION







Population	1 Mile	5 Miles	10 Miles
TOTAL POPULATION	3,578	79,495	286,760
MEDIAN AGE	33.7	34.2	33.4
MEDIAN AGE (MALE)	32.9	33.5	32.7
MEDIAN AGE (FEMALE)	33.8	34.8	34.3
Households & Income	1 Mile	5 Miles	10 Miles
TOTAL HOUSEHOLDS	1,209	28,026	99,919
# OF PERSONS PER HH	3.0	2.8	2.9
AVERAGE HH INCOME	\$89,851	\$83,157	\$79,306
AVERAGE HOUSE VALUE		\$279,730	\$284,409
Race	1 Mile	5 Miles	10 Miles
% WHITE	73.6%	73.6%	72.9%
% BLACK	16.1%	16.8%	18.2%
% ASIAN	7.3%	6.1%	5.1%
% HAWAIIAN	0.1%	0.0%	0.1%
% INDIAN	0.3%	0.3%	0.2%
% OTHER	1.4%	1.1%	1.8%
Ethnicity	1 Mile	5 Miles	10 Miles
% HISPANIC	3.4%	4.6%	6.8%

^{*} Demographic data derived from 2010 US Census

