### ± 8,620 SF WAREHOUSE ± 20,314 SF YARD

# FOR LEASE







### **INDUSTRIAL WAREHOUSE/YARD**

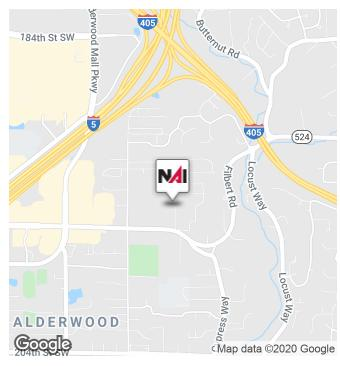


### Standalone Lynnwood Warehouse

19420 21st Ave W, Lynnwood, WA 98036

### **Property Highlights**

- +/- 8,620 SF total
  - +/- 5,360 SF warehouse
  - +/- 419 SF storage
  - +/- 2,841 SF office/showroom
- +/- 20,314 SF yard fenced & graveled
- Additional covered storage/lean-to area
- Warehouse ceiling height: +/- 14'
- Heavy 3-phase power ideal for manufacturing
- Zoning: General Commercial (Snohomish County)
- Immediate Access to I-5 via 196th Street SW and I-405
- Available Immediately
- Asking Rental Rate: \$11,900 + NNN, per month





**Talor Okada** 

Associate Vice President | 425.586.5605 tokada@nai-psp.com

John Rochford

Vice President | 425.586.5612 jrochford@nai-psp.com

Darrell Okada, CCIM Richie Sander

Partner | 425.586.5623 dokada@nai-psp.com

Associate | 425.586.5609 rsander@nai-psp.com

# ± 8,620 SF WAREHOUSE ± 20,314 SF YARD FOR LEASE







### INDUSTRIAL WAREHOUSE/YARD









### ± 8,620 SF WAREHOUSE ± 20,314 SF YARD

# FOR LEASE

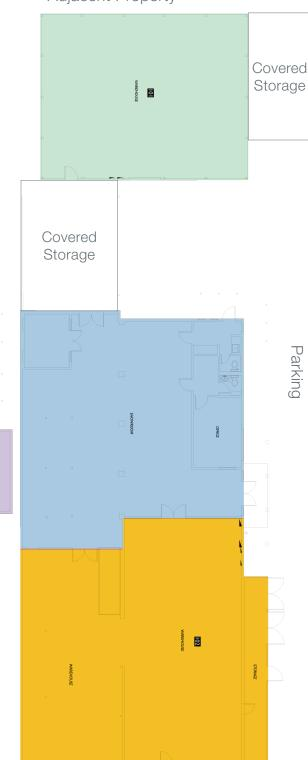






### **INDUSTRIAL WAREHOUSE/YARD**

### Adjacent Property







John Rochford Vice President | 425.586.5612 jrochford@nai-psp.com

Driveway

Associate Vice President | 425.586.5605 tokada@nai-psp.com

STORAGE NO ACCESS ASSUMED WALL THEODNESS (TIP)

 Darrell Okada, CCIM
 Richie Sander

 Partner | 425.586.5623
 Associate | 425.586.5609

 dokada@nai-psp.com
 rsander@nai-psp.com

### ± 8,620 SF WAREHOUSE ± 20,314 SF YARD

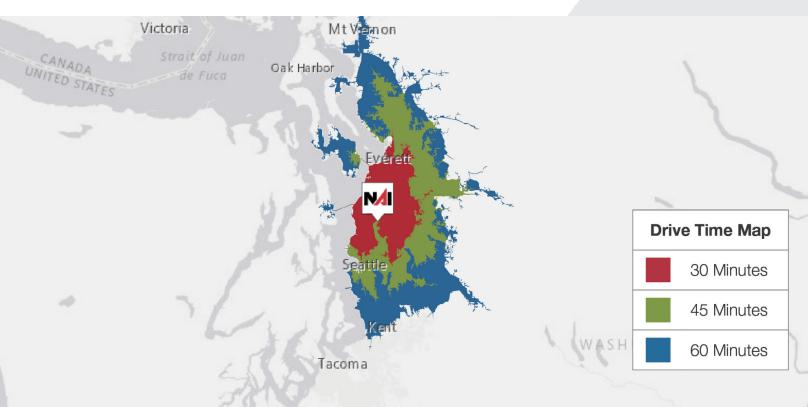
# FOR LEASE







### **INDUSTRIAL WAREHOUSE/YARD**



POPULATION	1 MILE	3 MILES	5 MILES
Total Population	10,947	110,507	309,826
Median age	37.1	35.8	36.4
Median age (Male)	36.1	34.9	35.4
Median age (Female)	38.4	36.4	37.2
HOUSEHOLDS & INCOME	1 MILE	3 MILES	5 MILES
Total households	4,069	41,963	122,504
# of persons per HH	2.7	2.6	2.5
Average HH income	\$83,958	\$78,404	\$78,251
	400,000	· -, -	
Average house value	\$406,225	\$366,511	\$386,379

<sup>\*</sup> Demographic data derived from 2010 US Census

