
FOR LEASE

Northgate Square

9600-9620 Colerain Avenue Cincinnati, OH 45251



Office Space in Adjacent Mixed-Use Buildings

Property Highlights

- 1,922 3,847 rsf on first floor at 9600 Colerain Avenue at \$15.95/sf Gross
- 1,600 rsf suite on first floor at 9620 Colerain Avenue with potential to add 478 rsf at \$18.50/sf Modified Gross + utilities and janitorial
- · Recent renovations
- Onsite management
- Located across from Northgate Mall in revitalized Colerain Township with more improvements planned
- Pedestrian footbridge connects Northgate Square and Northgate Mall
- Multi-million dollar beautification project underway for Colerain Avenue in 2019
- Easy access to I-275; between I-74 and I-75 and near OH-126
- More than 10 airports within 1 hour



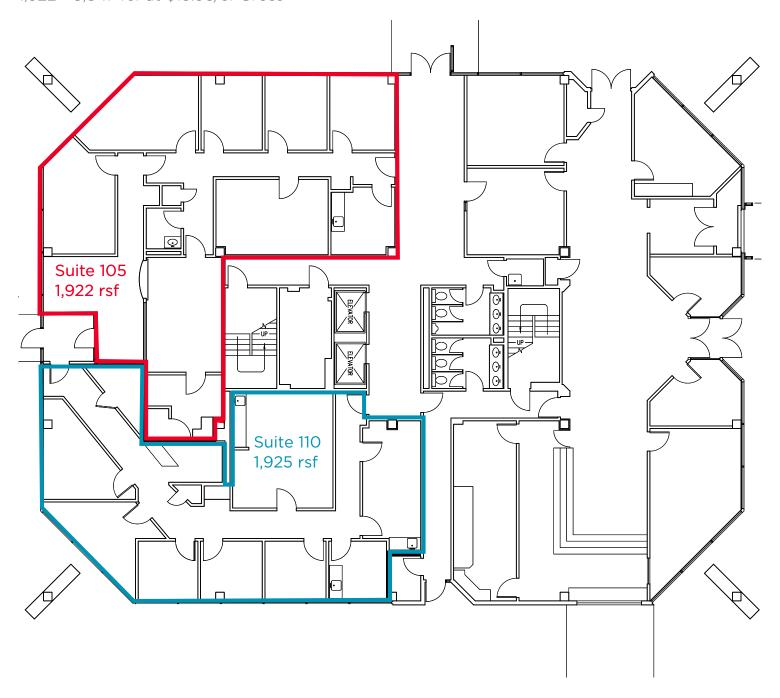
Northgate Square

9600-9620 Colerain Avenue Cincinnati, OH 45251

9600 Colerain Avenue

First Floor Plan

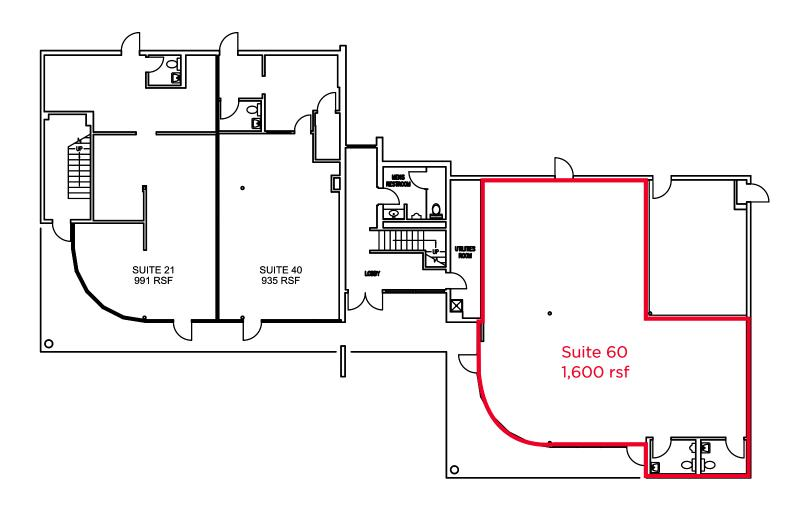
1,922 - 3,847 rsf at \$15.95/sf Gross



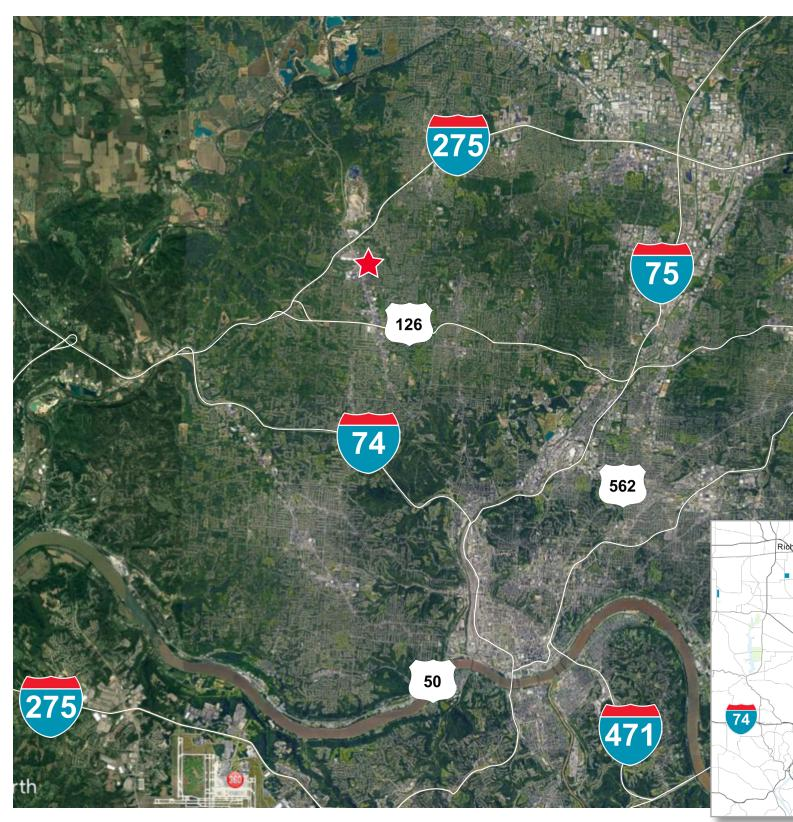
9620 Colerain Avenue

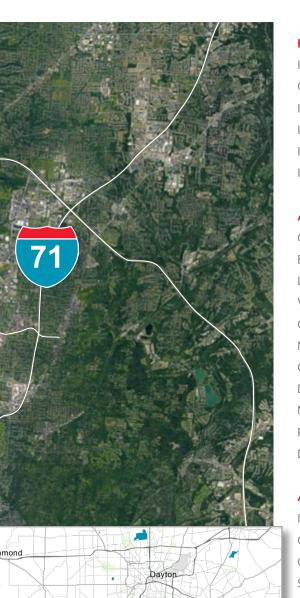
First Floor Plan

1,600 rsf with potential to add 478 rsf at \$18.50/sf Modified Gross + utilities and janitorial



Location, Traffic and Demographics





Washington Twp

Middletown

Hamilton

Cincinnati

Oxford

Highways		Distance	Drive Time
I-275		0.7 mi	4 min
OH-126/Ronald Reagan Cross County H	ghwy	1.4 mi	6 min
I-74		6.5 mi	13 min
I-75 at OH-126		8.3 mi	14 min
I-75 at I-275		10.6 mi	14 min
I-71 at I-275		15.8 mi	20 min
Airports		Distance	Drive Time
Cincinnati West Airport (167)		13.6 mi	18 min
Butler County Regional Airport (KHAO)		10.8 mi	21 min
Lunken Airport (LUK)		18.1 mi	33 min
Warren County Airport (168)		29.3 mi	34 min
Cincinnati/Northern Kentucky Int'l Airpo	ort (CVG)	31.5 mi	34 min
Miami University Airport (OXD)		24.4 mi	36 min
Clermont County Airport (169)		35.1 mi	40 min
Dayton Wright Brothers Airport (KMGY)	36.9 mi	40 min
Middletown Regional Airport (MWO)		27.1 mi	45 min
Richmond Muncipal Airport (RID)		43.1 mi	58 min
Dayton International Airport (DAY)		60.7 mi	1 hr
Annual Average Daily Traffic Count (20	18)		
I-275 west of Colerain Ave			78,156
Colerain Ave south of I-275			38,922
Colerain Ave north of Compton Rd			33,741
Springdale Rd west of Loralinda Dr			15,577
Demographics	1 Mile	3 Mile	5 Mile

11,735

11,525

4,759

4,620

\$74,590

\$99,855

37.4

65,089

64,586

26,684

26,136

\$73,936

\$90,923

37.8

158,486

158,548

66,023

65,173

\$77,824

\$98,347

38.2



Wilmington

Airports

Estimated Population (2018)

Projected Population (2023)

Estimated Households (2018)

Projected Households (2023)

Median Age (2018)

Estimated Avg HH Income (2018)

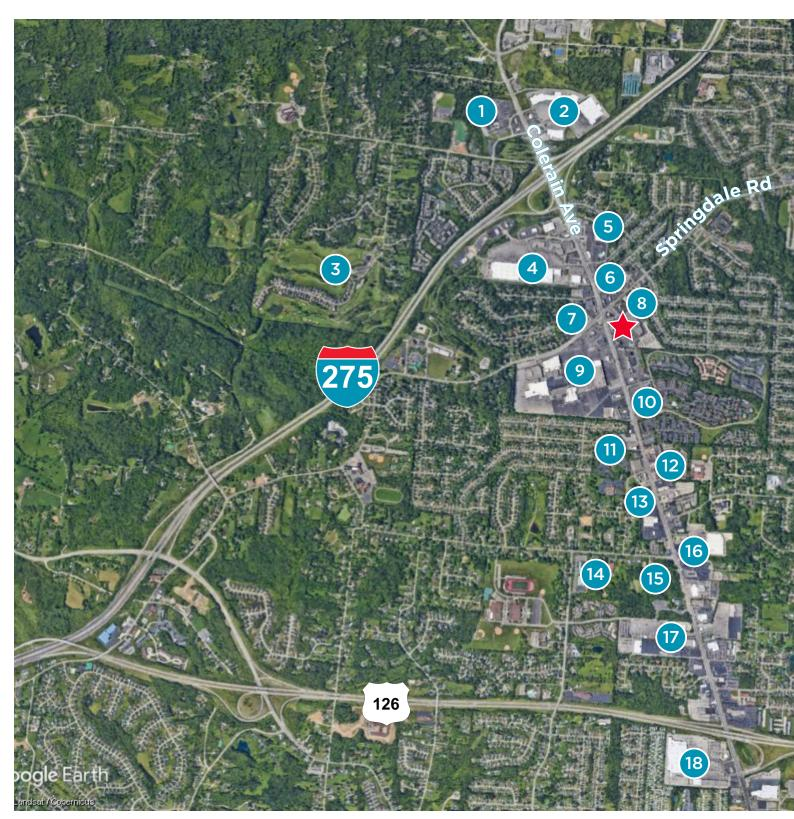
Projected Avg HH Income (2023)

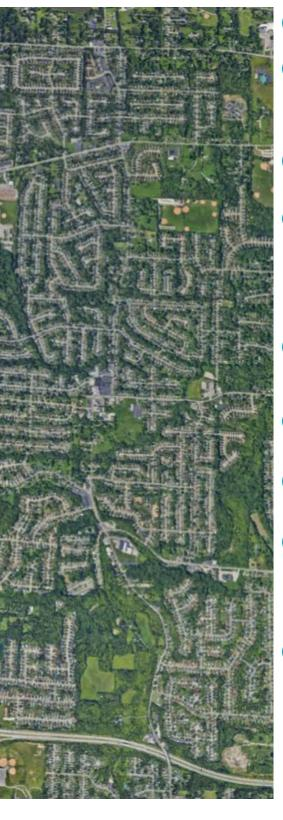
FOR LEASE

Northgate Square

9600-9620 Colerain Avenue Cincinnati, OH 45251

Area Amenities





- Lowe's, Skyline Chili
- Colerain Towne Center Walmart Supercenter, PetSmart, Sears Outlet, Dick's Sporting Goods, Burger King, Wendy's
- Pebble Creek Golf Course, Restaurant & Event Center
- Stone Creek Towne Center Quaker Steak & Lube, Olive Garden, TGI Friday's, Logan's Roadhouse, Buffalo Wild Wings, LaRosa's, Starbucks, Raising Cane's, Best Buy, JCPenney, Meijer
- **Central Plaza Shopping Center** Bob Evans, Outback Steakhouse, Hobby Lobby,
- Frisch's, Dunkin' Donuts, Popeyes Louisiana Kitchen, Red Lobster
- Kroger Marketplace, Fifth-Third Bank, Starbucks, Walgreens
- Northgate Square Shopping Center Half Price Books, PNC Bank, Huntington Bank, Pizza Hut, GameStop, Honey Baked Ham, IHOP, Panera Bread
- Northgate Mall Macy's, Marshalls, DSW, Ulta Beauty, Aeropostale, Xscape Theatres, First Watch, Cheddar's, Noodles and Company, Taco Bell, Kabuto Japanese Steakhouse, McDonald's

- 10 Aldi, Chick-fil-A, Chipotle
- Planet Fitness
- 12 Graeter's Ice Cream, Wingstop
- Colerain Bowl, Speedway
- 14 Clippard Family YMCA
- 15 Farbach-Werner Nature Preserve
- 16 Target, Mike's Carwash, Penn Station
- 17 US Postal Service, The Home Depot
- 18 Walmart Supercenter, Staples



9600-9620 Colerain Avenue

FOR LEASE

Northgate Square

9600-9620 Colerain Avenue Cincinnati, OH 45251



