

22.57 ACRES ON U.S. HIGHWAY 16 (BANDERA ROAD) NEAR HELOTES, TEXAS

LOCATION: The property is located on the south side of U. S. Highway 16,

on the immediate west side of Shadow Canyon residential community. It is approximately three miles east of U. S. Highway 211 and approximately 9 miles northwest of Loop

1604.

SIZE: 22.57 Acres

DIMENSIONS: Frontage: Approximately 2430 feet of frontage along Bandera

Road (U.S. Highway 16)

UTILITIES: Electricity: 3-phase electric on Highway 16 is in front of the

property.

Water: A San Antonio Water System main is on the front

of the property on Highway 16.

Sewer: Not currently available.

Prospective buyers should retain an independent engineer to verify the location,

accessibility and capacity of all utilities.

ZONING: The property is outside the San Antonio city limits, but in its

Extraterritorial Jurisdiction.

Prospective buyers should verify the zoning and permitted uses for this property

with the appropriate governing authority.

DEMOGRAPHICS:

	3 Miles	5 Miles	7 Miles
Population 2017 Estimate:	12,776	32,032	47,461
5 Year Projection:	15,371	38,055	56,551
Average Household Income:	\$110,406	\$124,400	\$133,411

Source: U.S. Bureau of the Census, 2010 Census of Population and Housing. ESRI forecasts for 2017 and 2022.



TRAFFIC COUNT: Most recent Texas Department of Transportation maps indicate

13,479 vehicles per day on Bandera Road (Highway 16) at the northern end of the Helotes city limits and 5,762 vehicles per day

west of Highway 211 at the Bexar County Line.

FLOOD PLAIN: Federal Emergency Management Agency maps do not appear to

indicate any 100 year flood plain on the property.

TOPOGRAPHY: This "Hill Country" tract varies from level to grades in excess of 10

percent.

EASEMENTS: Water easement pending. Contact Broker

DEED

RESTRICTIONS: None of record, other than water well rules and specifications.

AREA

DEVELOPMENT: This property is surrounded by subdivision residential

development, private acreage estates and some light commercial/

industrial along Highway 16

POTENTIAL USE: The beautiful, wooded hill country setting makes the property very

appealing for residential development. The exceptional frontage on Highway 16 would be attractive for uses such as light

commercial, churches, etc.

INVESTMENT: \$37,500 per acre; \$846,375.00

COMMENTS:

The tract is in the Northside Independent School District and

is served by the following schools: Helotes Elementary School,

Garcia Middle School and O'Connor High School.

☐ The property is on the transition zone of the Edward's Aquifer

Recharge Zone.

☐ The tract is in front of the new Helotes Canyon Residential

Project.

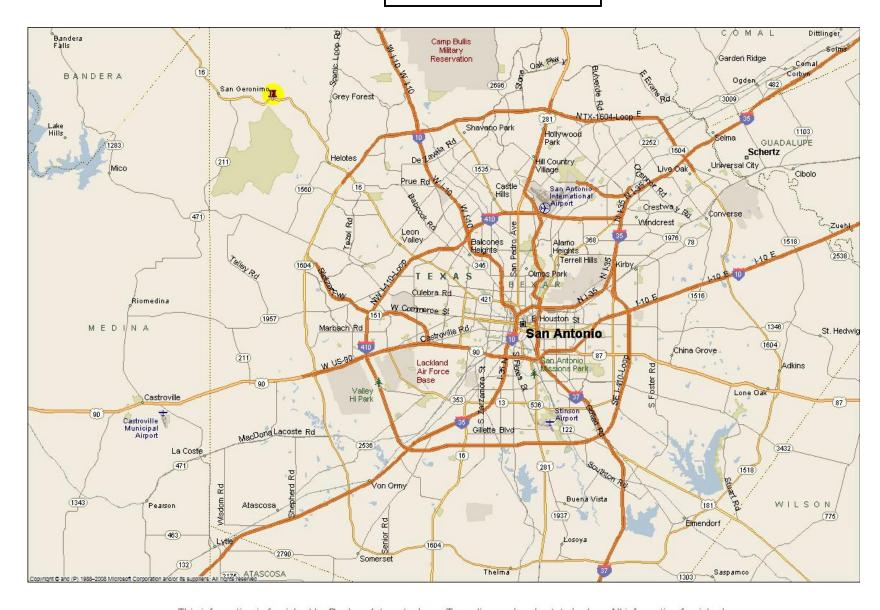
FOR INFORMATION CONTACT: ELDON ROALSON, CCIM

Phone: (210) 496-5800 • **Fax:** (210) 496-5809 • **Email:** eldon@roalson.com

www.roalson.com

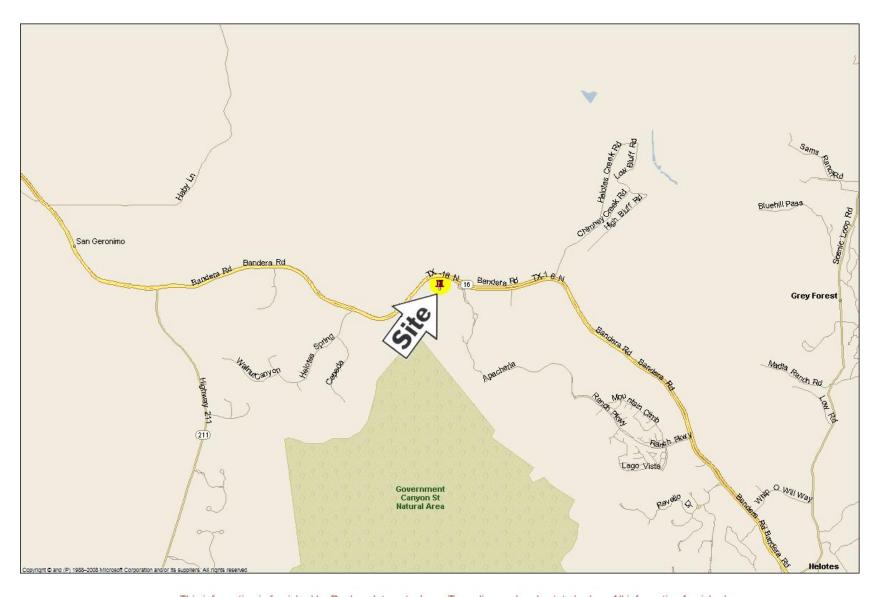


Location Map



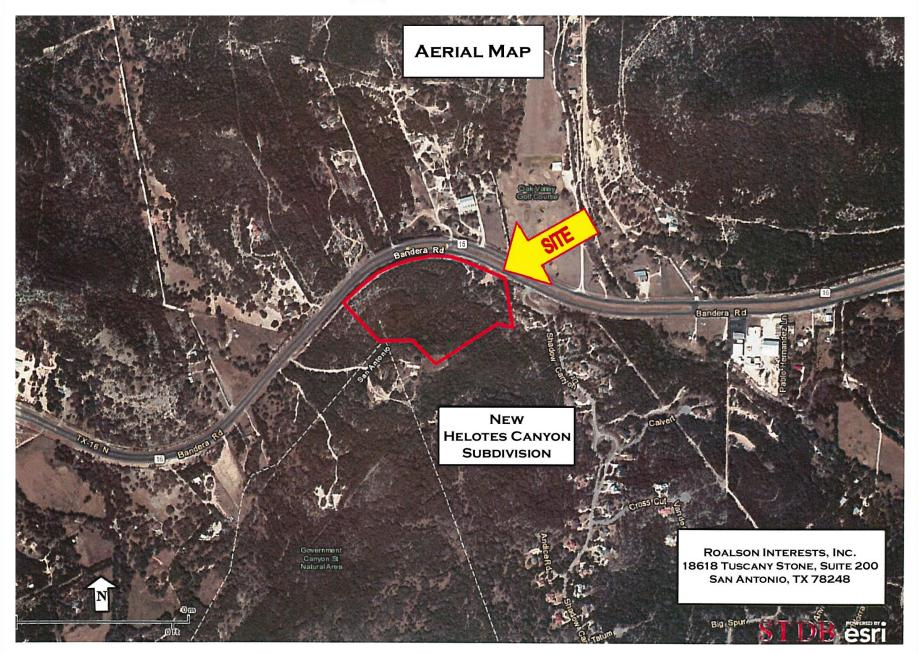


Area Map

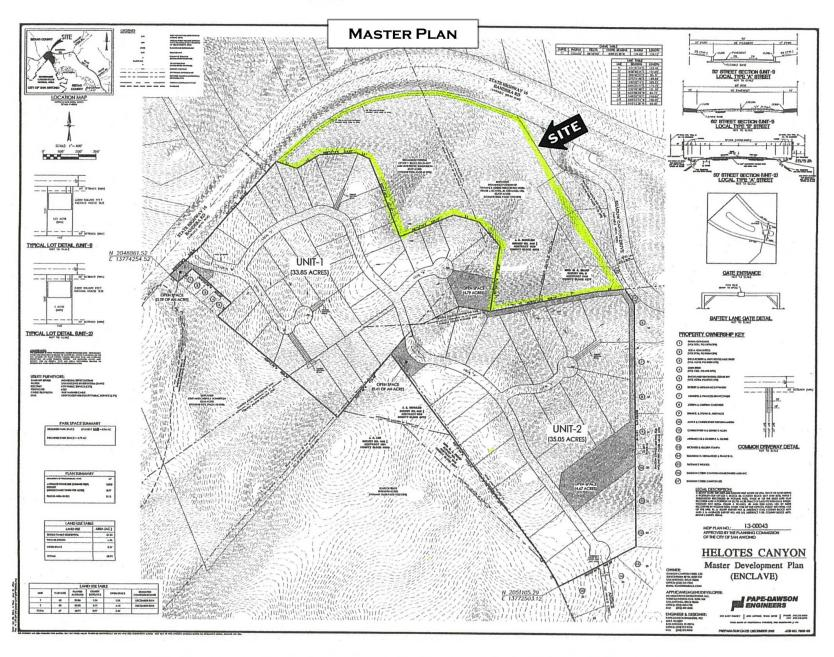














DEMOGRAPHIC OVERVIEW

April 18, 2018

18725 BANDERA ROAD, HELOTES, TX

	3.0 Miles:	5.0 Miles:	7.0 Miles:
Population			
2010 Census	9,604	24,298	33,262
2017 Estimate	12,776	32,032	47,461
5 Year Projection	15,371	38,055	56,551
Households			
2010 Census	3,403	9,161	12,381
2017 Estimate	4,742	12,031	17,466
5 Year Projection	5,694	14,285	20,787
2017 Population by Race			
White	87.1%	89.3%	89.3%
Black	0.5%	0.6%	0.8%
Asian or Pacific Islander	1.4%	2.1%	1.9%
American Indian	0.6%	0.6%	0.6%
2017 Population by Ethnicity			
Hispanic Origin	31.8%	26.0%	26.7%
2017 Total Housing Units			
Owner-Occupied	3,102	8,690	13,706
Renter-Occupied	1,641	3,341	3,760
Average Household Size	2.65	2.63	2.69
2017 Household Income			
Income \$ 0 - \$15,000	4.0%	4.2%	4.0%
Income \$ 15,000 - \$24,999	7.4%	6.3%	5.0%
Income \$ 25,000 - \$34,999	5.5%	5.8%	4.7%
Income \$ 35,000 - \$49,999	12.8%	10.4%	9.1%
Income \$ 50,000 - \$74,999	14.3%	13.4%	12.9%
Income \$ 75,000 - \$99,999	14.0%	13.1%	13.5%
Income \$ 100,000 - \$149,999	20.0%	20.0%	21.1%
Income \$ 150,000 - \$199,999	10.3%	11.8%	12.0%
Income \$200,000 +	11.7%	15.0%	17.7%
Average Household Income	\$110,406	\$124,400	\$145,844
Median Household Income	\$83,872	\$92,547	\$106,088
Per Capita Income	\$41,463	\$47,170	\$53,839

Source: U.S. Bureau of the Census, 2010 Census of Population and Housing. ESRI forecasts for 2017 and 2022.

PROPERTY DISCLOSURE STATEMENT

As to the subject property, Roalson Interests, Inc. ("Broker") makes no warranties, representations or guarantees regarding the structural integrity, soundness or suitability, for any purpose, of any improvements which may be located on the property. Furthermore, Broker makes no warranties, representations or guarantees regarding any prior uses of the property or the nature and condition of the property, including, without limitation, (1) the water, soil and geology and the existence of any environmental hazards or conditions thereon (including, but not limited to, the presence of underground storage tanks, asbestos, radon, contaminated soil or hazardous substances), or the property's compliance with any applicable laws rules or regulations regarding such substances; and (2) the compliance of the property or its operation (past, present or future) with any building codes, laws, ordinances or regulations of any government or other body.

Broker does not have the technical expertise to either determine whether any improvements are in compliance with ADA requirements or to advise a principal on the requirements of the ADA. You are advised to contact an attorney, contractor, architect, engineer or other qualified professional of your own choosing to determine to what degree, if at all, ADA impacts the subject property.

Regarding the above items, any potential PURCHASER will rely solely on its own investigation of the property. Any information provided or to be provided, with respect to the property by Broker was obtained from sources deemed reliable but is in no way warranted or guaranteed by Broker. Broker has not made any independent investigation or verification of such information, and does not make any representations as to the accuracy or completeness of such information.

BROKER: ROALSON INTERESTS, INC. 18618 TUSCANY STONE, SUITE 200 SAN ANTONIO, TEXAS 78258



Information About Brokerage Services

Texas law requires all real estate licensees to give the following information about brokerage services to prospective buyers, tenants, sellers and landlords.

TYPES OF REAL ESTATE LICENSE HOLDERS:

- A BROKER is responsible for all brokerage activities, including acts performed by sales agents sponsored by the broker.
- A SALES AGENT must be sponsored by a broker and works with clients on behalf of the broker.

A BROKER'S MINIMUM DUTIES REQUIRED BY LAW (A client is the person or party that the broker represents):

- Put the interests of the client above all others, including the broker's own interests;
- Inform the client of any material information about the property or transaction received by the broker;
- Answer the client's questions and present any offer to or counter-offer from the client; and
- Treat all parties to a real estate transaction honestly and fairly.

A LICENSE HOLDER CAN REPRESENT A PARTY IN A REAL ESTATE TRANSACTION:

AS AGENT FOR OWNER (SELLER/LANDLORD): The broker becomes the property owner's agent through an agreement with the owner, usually in a written listing to sell or property management agreement. An owner's agent must perform the broker's minimum duties above and must inform the owner of any material information about the property or transaction known by the agent, including information disclosed to the agent or subagent by the buyer or buyer's agent.

AS AGENT FOR BUYER/TENANT: The broker becomes the buyer/tenant's agent by agreeing to represent the buyer, usually through a written representation agreement. A buyer's agent must perform the broker's minimum duties above and must inform the buyer of any material information about the property or transaction known by the agent, including information disclosed to the agent by the seller or seller's agent.

AS AGENT FOR BOTH - INTERMEDIARY: To act as an intermediary between the parties the broker must first obtain the written agreement of each party to the transaction. The written agreement must state who will pay the broker and, in conspicuous bold or underlined print, set forth the broker's obligations as an intermediary. A broker who acts as an intermediary:

- Must treat all parties to the transaction impartially and fairly;
- May, with the parties' written consent, appoint a different license holder associated with the broker to each party (owner and buyer) to communicate with, provide opinions and advice to, and carry out the instructions of each party to the transaction.
- Must not, unless specifically authorized in writing to do so by the party, disclose:
 - that the owner will accept a price less than the written asking price;
 - that the buyer/tenant will pay a price greater than the price submitted in a written offer; and
 - any coincidental information or any other information that a party specifically instructs the broker in writing not to disclose, unless required to do so by law.

AS SUBAGENT: A license holder acts as a subagent when aiding a buyer in a transaction without an agreement to represent the buyer. A subagent can assist the buyer but does not represent the buyer and must place the interests of the owner first.

TO AVOID DISPUTES, ALL AGREEMENTS BETWEEN YOU AND A BROKER SHOULD BE IN WRITING AND CLEARLY ESTABLISH:

- The broker's duties and responsibilities to you, and your obligations under the representation agreement.
- Who will pay the broker for services provided to you, when payment will be made and how the payment will be calculated.

LICENSE HOLDER CONTACT INFORMATION: This notice is being provided for information purposes. It does not create an obligation for you to use the broker's services. Please acknowledge receipt of this notice below and retain a copy for your records.

Roalson Interests, Inc.	0338503		(210)496-5800
Licensed Broker /Broker Firm Name or	License No.	Email	Phone
Primary Assumed Business Name			
Designated Broker of Firm	License No.	 Email	Phone
Eldon Roalson	214067	eldon@roalson.com	(210)445-5858
Licensed Supervisor of Sales Agent/	License No.	Email	Phone
Associate			
Matthew Howard	603462	mhoward@roalson.com	(210)865-4411
Sales Agent/Associate's Name	License No.	Email	Phone
	Buyer/Tenant/Seller/Landlord Initials	Date	

Regulated by the Texas Real Estate Commission

Information available at www.trec.texas.gov