



PROPERTY SUMMARY



LOCATION

1437 West F Street, Oakdale CA 95361 – This property is located off of West F Street/Highway 108, a highly trafficked road that runs through Oakdale. Oakdale is the Cowboy Capital of California and is the gateway to the Sierra National Forest and Yosemite National Park. It is also in close proximity to Oak Valley Hospital and a variety of medical offices. Additional surrounding tenants to the property include Dominos, Circle K, Rite Aid, Subway, 7 Eleven, Dollar General and more. The city of Oakdale has a high average household income and within a 1-mile radius of the property the average income is over \$80,000. (See additional demographics on last page)

AVAILABLE SF

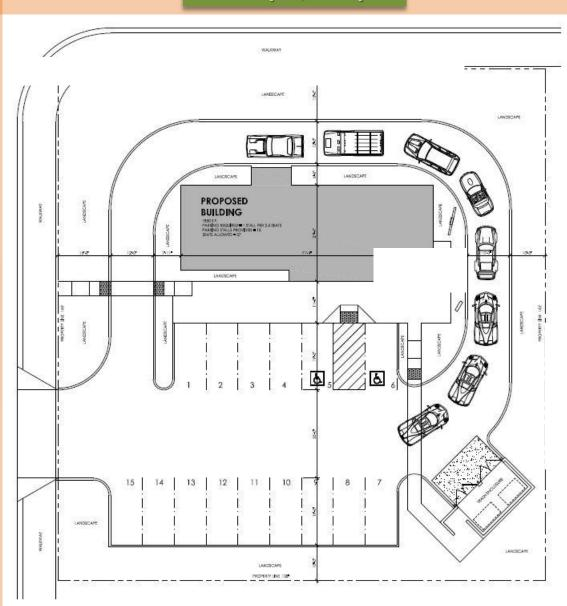
4,500 SF of Single Tenant or Multi-Tenant Retail/Office Space on a corner parcel

STREET FRONTAGE & ACCESS

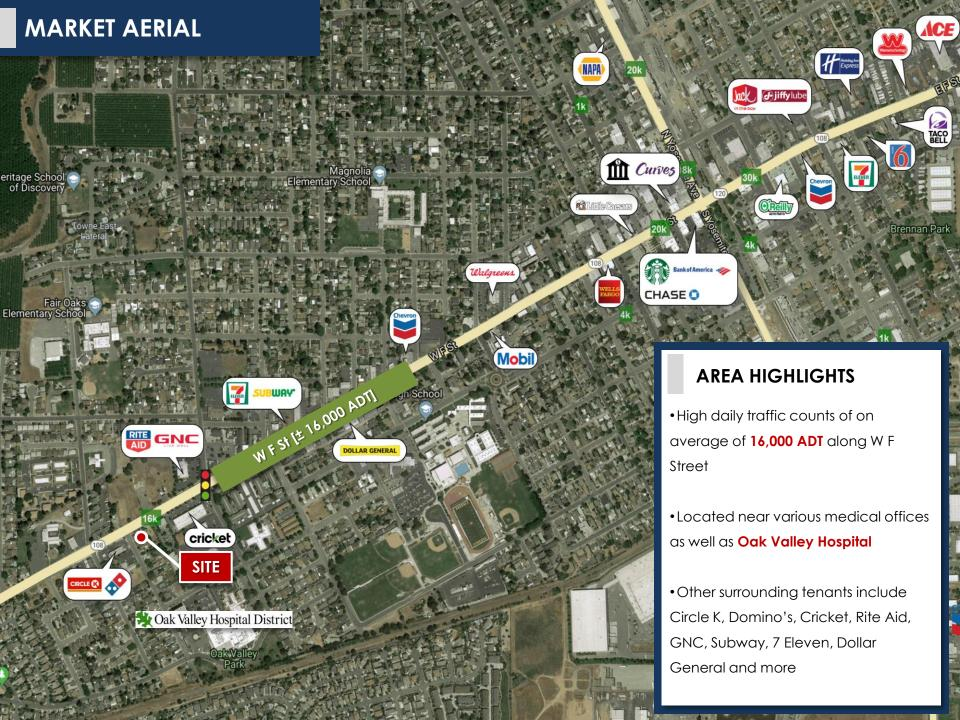
- Fronts West F Street/California State Highway 108 with traffic counts of approximately 16,000 vehicles daily (CPD)
- Full access from F Street and Ash Avenue
- •F Street runs through the City of Oakdale

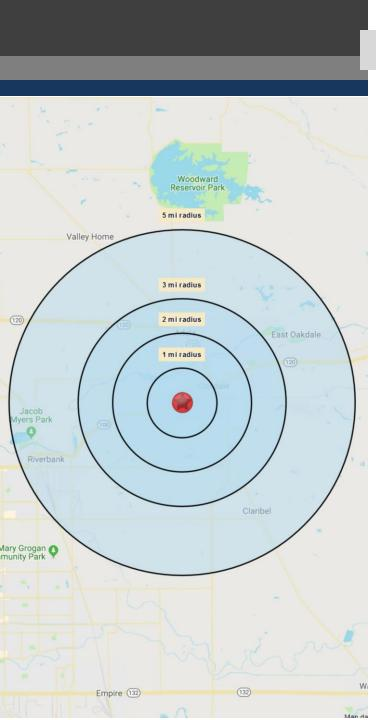


W F St [± 16,000 ADT]



Ash Avenue





DEMOGRAPHICS



POPULATION	1 Mi	2 Mi	3 Mi	5 Mi
2018 Estimated Population	<u>13,470</u>	<u>22,753</u>	26,920	<u>46,566</u>
2023 Projected Population	14,187	23,944	<u>28,334</u>	<u>49,057</u>
2010 Census Population	11,582	19,987	<u>23,876</u>	<u>41,846</u>
HOUSEHOLDS				
2018 Estimated Households	<u>4,668</u>	<u>7,997</u>	<u>9,441</u>	<u>15,437</u>
2023 Projected Households	<u>4,740</u>	8,114	<u>9,579</u>	<u>15,679</u>
2010 Census Households	<u>4,051</u>	<u>7,081</u>	<u>8,438</u>	13,984
AVERAGE HOUSEHOLD INCOM	IE			
2018 Est Avg HH Income	<u>\$80,740</u>	<u>\$78,415</u>	<u>\$83,018</u>	<u>\$86,330</u>
2018 Est Median HH Income	<u>\$66,652</u>	<u>\$64,913</u>	<u>\$67,071</u>	<u>\$66,754</u>
DAYTIME DEMOGRAPHICS				
2018 Est Total Businesses	<u>337</u>	932	<u>1,023</u>	1,387
2018 Est Total Employees	<u>3,874</u>	<u>8,299</u>	9,064	<u>11,442</u> PG 5