


Presented By:

REMODELED AUTO SHOP 5190 MORRISON RD, DENVER, CO 80219



EXECUTIVE SUMMARY



OFFERING SUMMARY

Sale Price: \$950,000

Lot Size: 0.19 Acres

Year Built: 1947

Building Size: 3,186

Renovated: 2016

Zoning: EMX

Market: Denver

Submarket: Morrison Rd

Corridor

Price / SF: \$298.18

PROPERTY OVERVIEW

Prime, high visibility corner with lighted 6X12 billboard for owner renovated with 200 single phase electric, new rooftop swamp cooler, new overhead gas fired heater and new water heater. Comes with 400 SF of basement storage as well as a large secured parking area with access from both Morrison Rd and Mississippi Ave.

PROPERTY HIGHLIGHTS

- 3 Drive in doors
- 3,186 SF Building
- 5,173 SF Fenced Yard
- Dual Entry
- 1 Lift
- · Newly renovated

Presented By:

REMODELED AUTO SHOP 5190 MORRISON RD, DENVER, CO 80219




ADDITIONAL PHOTOS













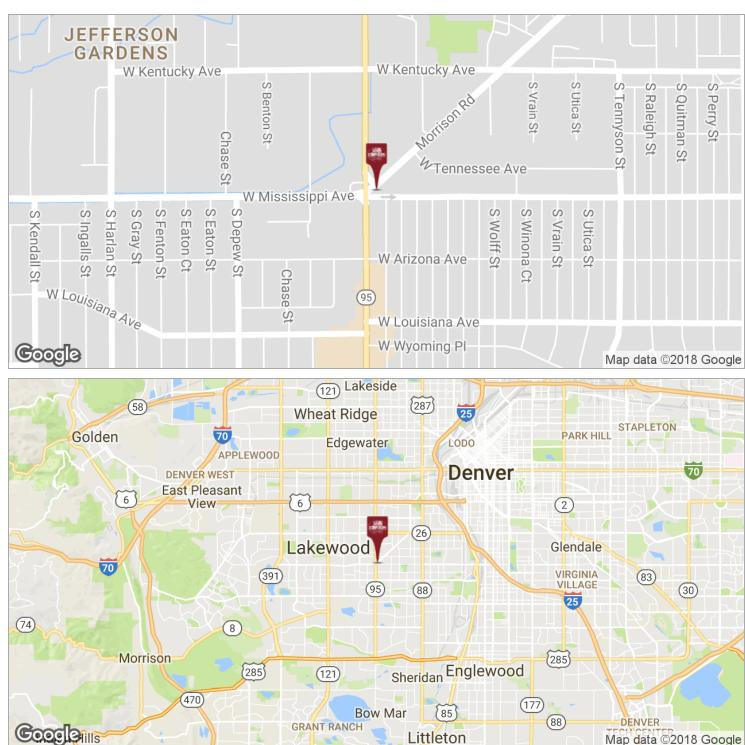
Presented By:

REMODELED AUTO SHOP 5190 MORRISON RD, DENVER, CO 80219



Map data ©2018 Google

LOCATION MAPS



Presented By:

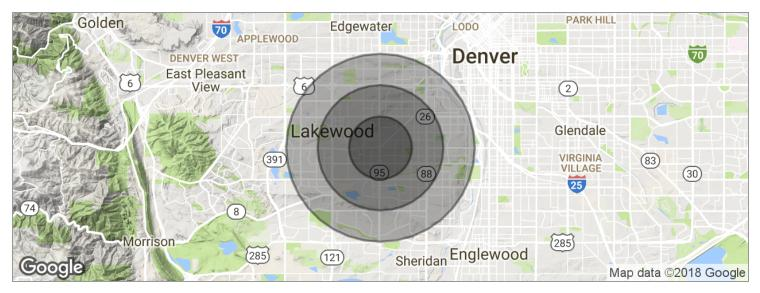
JAY M. SONEFF. MBA PRESIDENT 303.295.1815 JAY@JAMISCO.COM

Littleton

REMODELED AUTO SHOP 5190 MORRISON RD, DENVER, CO 80219



DEMOGRAPHICS MAP



POPULATION	1 MILE	2 MILES	3 MILES
Total population	21,625	84,374	172,883
Median age	33.4	32.3	33.3
Median age (male)	32.2	31.0	32.0
Median age (Female)	34.8	34.3	35.2
HOUSEHOLDS & INCOME	1 MILE	2 MILES	3 MILES
Total households	7,384	29,926	62,349
# of persons per HH	2.9	2.8	2.8
Average HH income	\$49,432	\$52,397	\$53,352
Average house value	\$199,067	\$209,544	\$214,348

^{*} Demographic data derived from 2010 US Census

Presented By: