

COMMERCIAL & INVESTMENT DIVISION

For Lease

Retail Space



Mowery Wyatt Center | 1311 Albert Pike | Hot Springs, AR 71913

OFFERING SUMMARY

Available SF:

5,000 SF @ \$8.00 psf + CAM

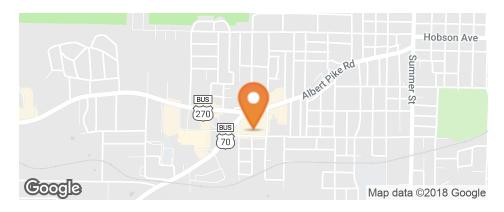
2,500 SF @ \$5.52 psf + CAM

> 2,607 SF @ \$3.65 psf + CAM

Restaurant out-parcel 2,137 SF @ \$10 psf + CAM

PROPERTY HIGHLIGHTS

- Traffic Counts: 28,000 Albert Pike
- Excellent location close to Wal-Mart, Hot Springs Shopping Center, Kroger and other area retail and restaurants.



Information is deemed reliable but is not guaranteed. Agency Disclosure: RPM Group is the agent for the owner of the property described herein.

File Num: 99-26-066

VAUGHN MCQUARY, SIOR

(0)501.664.7807

vmcquary@rpmgroup.com

1501 N. University Avenue, Ste. 800 Little Rock, AR 72207 501.664.7807 www.rpmgroup.com







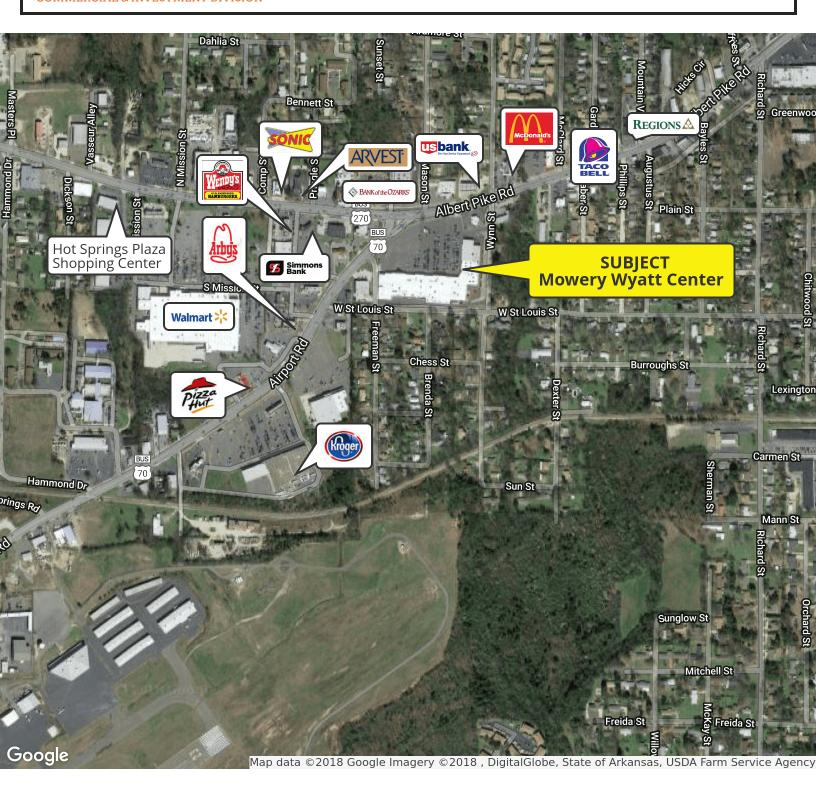






Retailer Map

COMMERCIAL & INVESTMENT DIVISION



Information is deemed reliable but is not guaranteed. Agency Disclosure: RPM Group is the agent for the owner of the property described herein.

VAUGHN MCQUARY, SIOR

(0)501.664.7807 vmcquary@rpmgroup.com 1501 N. University Avenue, Ste. 800 Little Rock, AR 72207 501.664.7807 www.rpmgroup.com







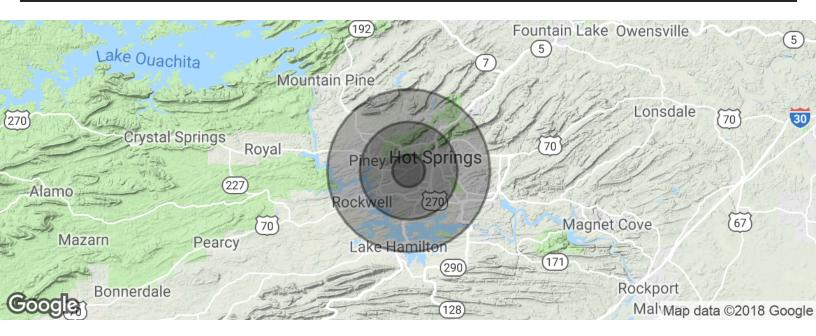






Demographics Map & Report

COMMERCIAL & INVESTMENT DIVISION



POPULATION	1 MILE	3 MILES	5 MILES
Total population	4,296	26,031	49,179
Median age	38.5	41.8	42.2
Median age (Male)	38.9	40.0	40.4
Median age (Female)	38.0	44.9	45.0
HOUSEHOLDS & INCOME	1 MILE	3 MILES	5 MILES
Total households	1,897	11,858	21,514
# of persons per HH	2.3	2.2	2.3
Average HH income	\$40,508	\$42,127	\$46,700
Average house value	\$133,858	\$141,594	\$165,745

^{*} Demographic data derived from 2010 US Census

Information is deemed reliable but is not guaranteed. Agency Disclosure: RPM Group is the agent for the owner of the property described herein.

(0)501.664.7807 vmcquary@rpmgroup.com











