For Sale



390 Reed Road Broomall, PA 19008



- Investment Opportunity
- +/- 17,000 Sq/Ft Mixed Use Building
- Located in the Highly Sought After Lawrence Park Business Park
- Solid Tenant Base with Long-Term Leases
- Logistically Located Near I-476 & I-95

Agent Contact:


Chris Yangello Cell: 610-716-4020 Email: cyangello@capitalcomre.com

CAPITAL COMMERCIAL REAL ESTATE

3748 West Chester Pike Newtown Square, PA 19073 Phone: 610-359-9700 Fax: 610-359-9750 www.CapitalComRe.com

		0 Reed Road, Broomall, PA 19 vestment	008						
it #	Tenant Name	Lease Type	NRSF	Start Date	End Date	Renewal Option	Моі	nthly Rent	Comments (Rent Escalations, Extension Options, Reimbursements, Earl Termination, % of Sale
1	National Mailing		8,000	1/1/2018	12/31/2023	(2) 5 YR	\$	7,756	2.5% YR
2	Bradley Communications		4,000	3/31/2017	3/30/2022		\$	3,416	2.5% YR
3	Available (Office)	Contract Out	4,200				\$	5,103	
4	Flex Space		1,200				\$	1,000	
	AT&T Cell Tower			11/1/2017	10/31/2022	(1) 5 YR - (1) 4 YR	\$	1,883	3% YR
			17,400				\$	19,158	
	GROSS ANNUAL INCOME:					FINANCING CRITERIA:			
	Rental Income				\$ 229,890	Purchase Price:			\$ 1,600,00
	Vacancy (5%)				\$ 11,495				\$ 400,00
	CAM Reconciliation				\$ 24,488	Amount Financed:			\$ 1,200,000
	Tax Reimbursement - AT&T Cell Tov	wer			\$ 2,047	Annual Principal and Interest:			\$ 82,080
	Gross Income				\$ 244,931				
	ANNUAL EXPENSES:					_			
	Taxes (Both Parcels)				\$ 46,147				
	Insurance (Khaj Panossian - The Bla	ike Agency)			\$ 5,886				
	Water				\$ 2,366				
	Gas				\$ 3,059				
	Electric				\$ 24,488				
	Landscape/Snow Removal				\$ 10,003				
	Repairs/Maintenance (5%)				\$ 11,495				•
	Capital Reserve (4%)					NOI:			\$ 128,68
	Trash (Opdenaker - New Contractor	- 610-459-3515 (ext. 508 - Brad)				Less P&I:			\$ 82,08
	Pump Maintenance Contract					ROI:			\$ 46,60
	Commercial Utilities Consultants				\$ 673				1'
	Misc. Misc.					4.75% - 25 Year Amortization			
	Misc.					_			
	Misc.					-			
	Total Expenses				\$ 116,242				
					\$ 110,242				
					1	-1			
	Net Operating Income				\$ 128,689	1			

Bird's Eye Map View 390 REED RD BROOMALL PA 19008

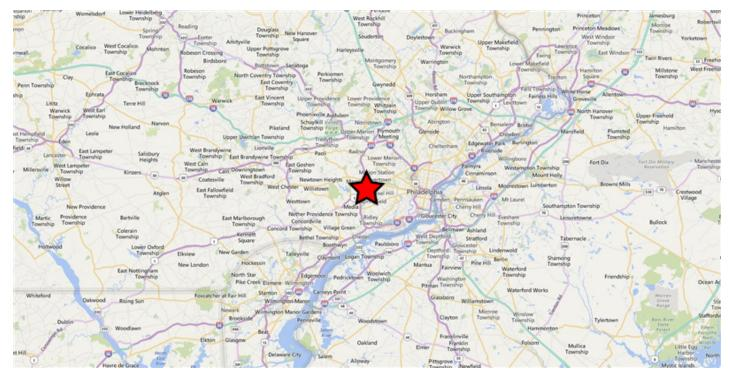


Neighborhood & Regional Map 390 REED RD BROOMALL PA 19008

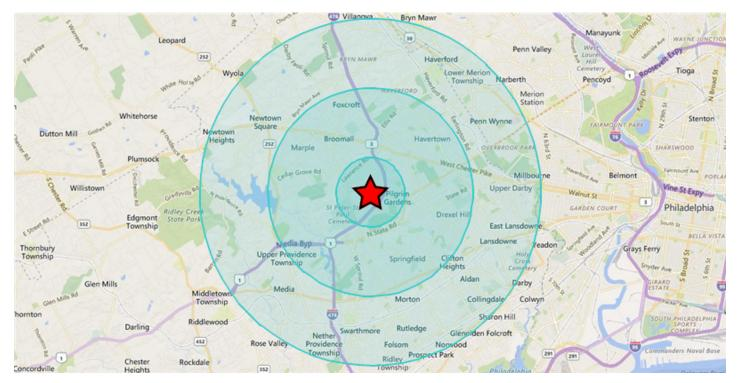
Neighborhood



Regional



Demographics 390 REED RD BROOMALL PA 19008



Area and Density

	1 Mile	3 Miles	5 Miles
Area (Square Miles)	2.89	29.29	77.02
Density(Population Per	3,252	4.164	4,554
Square Mile)	5,252	4,104	4,554
General Population Characteristics			
	1 Mile	3 Miles	5 Miles
Male	4,594	58,616	166,803
Female	4,795	63,336	183,934
Density	3,252	4,164	4,554
Urban	9,389	121,952	350,725
Rural			12

Site Profile Report

Population By Year

	1 Mile	3 Miles	5 Miles
Population (1990)	9,368	123,946	348,133
Population (2000)	9,321	122,439	346,176
Population (2010)	9,200	120,623	346,563
Population (Current)	9,389	121,952	350,737
Population (5 Yr. Forecast)	9,751	126,730	364,263
Percent Growth (Current	2.17%	1.07%	1.12%
Yr./Previous Yr.)	2.1770	1.07%	1.12.70
Percent Forecast (5 Yr.	3.84%	3.93%	3.86%
Forecast/Current Yr.)	5.0470	5.55%	5.0070

Population By Age

	1 Mile	3 Miles	5 Miles
Median Age	45	43	40
Aged 0 to 5	543	8,129	24,173
Aged 6 to 11	629	8,621	25,502
Aged 12 to 17	767	9,434	27,056
Aged 18 to 24	685	8,599	32,925
Aged 25 to 34	950	14,530	45,668
Aged 35 to 44	1,060	14,378	42,509
Aged 45 to 54	1,437	17,513	48,496
Aged 55 to 64	1,284	17,228	46,892
Aged 65 to 74	1,088	11,500	29,636
Aged 75 to 84	693	7,555	17,912
Aged 85+	253	4,465	9,968
Total Population	9,389	121,952	350,737
Population By Race			
	1 Mile	3 Miles	5 Miles
White Alone	8,214	107,055	247,124
Black Alone	292	5,122	64,135
Asian Alone	731	7,154	26,355
Native American and Alaska	0	4.42	550
Native Alone	6	143	559
Other Race Alone	25	513	3,359
Two or More Races	121	1,965	9,205
Population By Ethnicity			
	1 Mile	3 Miles	5 Miles
Hispanic	120	2,262	10,945
White Non-Hispanic			

Site Profile Report

General Income Characteristics

	1 Mile	3 Miles	5 Miles
Median Household Income	\$107,450	\$103,499	\$94,528
Total Household Income	\$417,984,570	\$5,607,825,998	\$15,379,874,859
Average Household Income	\$122,218	\$120,177	\$114,069
Per Capita Income	\$44,519	\$45,984	\$43,850
Avg Family Income	\$137,649	\$139,630	\$136,227
Family Income, Per Capita	\$43,001	\$43,666	\$43,066

Families by Income

	1 Mile	3 Miles	5 Miles
Family High Income Avg	\$282,218	\$283,209	\$285,498
Under \$15,000	95	524	2,754
\$15,000 - \$24,999	62	650	2,777
\$25,000 - \$34,999	74	997	3,896
\$35,000 - \$49,999	173	2,131	7,132
\$50,000 - \$74,999	309	4,149	12,479
\$75,000 - \$99,999	320	4,353	12,342
\$100K - \$125K	317	4,262	11,043
\$125K - \$150K	348	4,051	9,528
\$150K - \$200K	434	5,219	11,405
Over \$200K	490	6,669	16,928

General Household Characteristics

	1 Mile	3 Miles	5 Miles
Households (Current)	3,420	46,663	134,830
Families	2,622	33,005	90,284
Average Size of Household	2.76	2.63	2.57
Median Age of Householder	57	56	53
Median Value Owner	¢222.400	¢205.045	¢200.115
Occupied	\$322,460	\$285,945	\$268,115
Median Rent	\$879	\$937	\$935
Median Vehicles Per	2	2	2
Household	2	2	2
Housing Units	3,513	48,945	143,771
Owner Occupied Units	2,784	37,110	94,829
Renter Occupied Units	636	9,553	40,001
Vacant Units	93	2,282	8,941