

FOR LEASE

CBCWORLDWIDE.COM

NEW TO THE MARKET: OFFICE/FLEX SPACE

6325 Cochran Rd, Solon, OH 44139

AVAILABLE SPACE 1,421 SF



Sherrie Mendenhall Commercial Sales & Leasing Specialist O: 216 292 3700 x17 | C: 216 224 9650 sherrie@emmcorealtygroup.com

©2021 Coldwell Banker. All Rights Reserved. Coldwell Banker and the Coldwell Banker Commercial logos are trademarks of Coldwell Banker Real Estate LLC. The Coldwell Banker® System is comprised of company owned offices which are owned by a subsidiary of Realogy Brokerage Group LLC and franchised offices which are independently owned and operated. The Coldwell Banker System fully supports the principles of the Equal Opportunity Act.

COLDWELL BANKER COMMERCIAL EMMCO REALTY GROUP 3681 S. Green Road, Suite 201, Beachwood, OH 44122 216.292.3700



6325 COCHRAN ROAD

Solon, OH 44139



PROPERTY DESCRIPTION

The available space is well suited for medical use including podiatry, physical therapy, and other uses such as architect, insurance agency, attorneys and other general office use.

PROPERTY HIGHLIGHTS

- Located 1.3 miles from Nestle/Stouffer's Corporate office as well as Cleveland Clinic's Family Health Center.
- 1.5 miles from US Rte. 422
- Surrounded by Solon's industrial zone.
- Home to Swagelock, King Nut, Great Lakes Cold Storage, and Mont Granite.
- Space is currently open with restroom and warehouse space in rear.
- Can be built to suit.

OFFERING SUMMARY

Lease Rate:		Price Upon R	lequest
Available SF:		1,421 SF	
DEMOGRAPHICS	1 MILE	5 MILES	10 MILES
Total Households	341	44,562	190,231
Total Population	751	111,151	472,463
Average HH Income	\$96,244	\$84,000	\$82,741

CBCWORLDWIDE.COM

sherrie@emmcorealtygroup.com



RETAILER MAP

6325 Cochran Road, Solon, OH 44139



CBCWORLDWIDE.COM

Sherrie Mendenhall Commercial Sales & Leasing Specialist O: 216 292 3700 x17 | C: 216 224 9650 sherrie@emmcorealtygroup.com

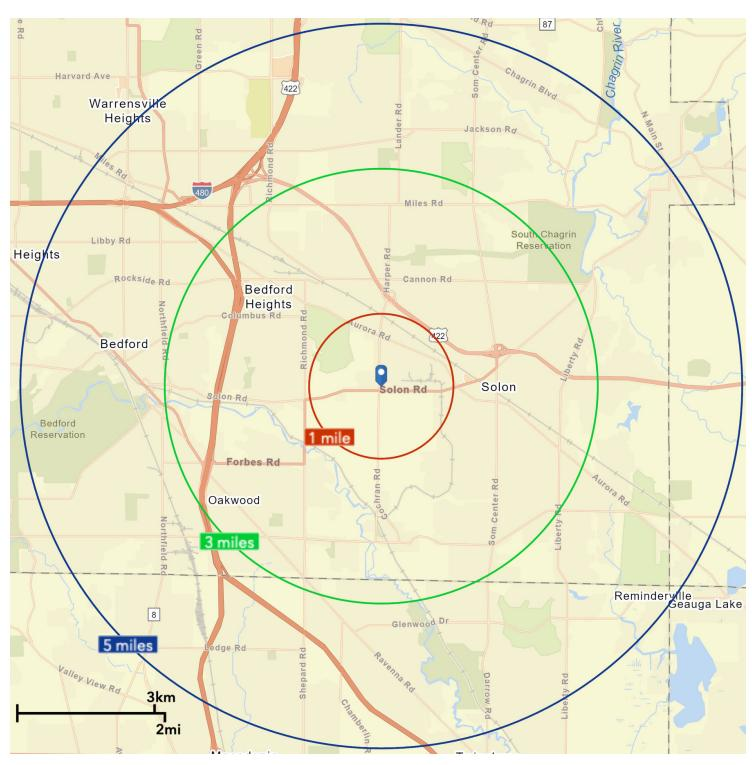




LEASE

DEMOGRAPHICS: RADIUS 1, 3, 5 MILES

6325 Cochran Rd., Solon, OH 44139









LEASE

RADIUS: 5 MILES

6325 Cochran Rd., Solon, OH 44139

KEY FACTS		EDUCATION				
36,784 Population 2.5 Average Household Size		45.3 Median Age \$72,524 Median Household Income	6% No High School Diploma	22% High School Graduate	25% Some College	46% Bachelor's/Grad/Pr of Degree
	BUSINESS		EMPLOYMENT			
			White Collar		73% 15%	4.1%
2,097 Total Businesses		39,867 Total Employees	Blue Collar Services		12%	Unemployment Rate
	INCOME		Households By Incom: The largest group: \$50,00 The smallest group: <\$15 Indicator <\$15,000 \$15,000 - \$24,999 \$25,000 - \$34,999 \$35,000 - \$49,999 \$50,000 - \$74,999 \$75,000 - \$99,999	0 - \$74,999 (17	7.5%) Difference -8.5% -2.9% -1.7% -3.8% +1.4% +1.2%	
\$72,524	\$42,000	\$228,386	\$100,000 - \$149,999 \$150,000 - \$199,999 \$200,000+	17.1% 7.7% 11.3%	+4.9% +3.3% +6.1%	
Median Household Income	Per Capita Income	Median Net Worth	(*********	1.11070		Bars show deviation from Cuyahoga County

This infographic contains data provided by Esri, Esri and Infogroup. The vintage of the data is 2019, 2024.

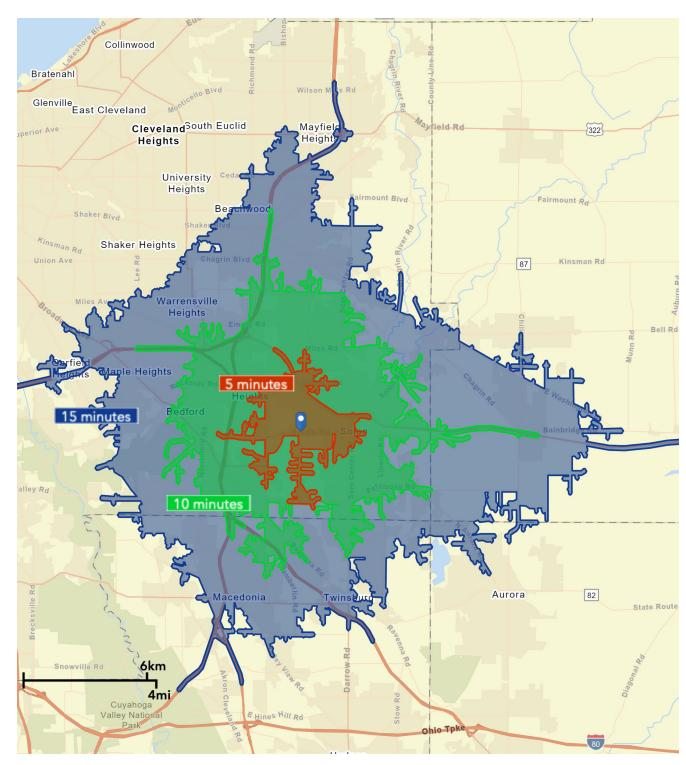
© 2020 Esri





DEMOGRAPHICS: DRIVE TIMES 5, 10, 15 MINUTES

6325 Cochran Rd., Solon, OH 44139









LEASE

DRIVE TIMES: 10 MINUTES

6325 Cochran Rd., Solon, OH 44139

KEY FACTS		EDUCATION				
56,688 Population 2.4 Average Household Size		44.3 Median Age \$64,124 Median Household Income	6% No High School Diploma	25% High School Graduate	27% Some College	43% Bachelor's/Grad/Prof Degree
BUSINESS		EMPLOYMENT				
44			White Collar		70% 17%	4.7%
3,362 Total Businesses	5	55,511 Total Employees	Blue Collar Services		13%	Unemployment Rate
	INCOME		Households By Incom The largest group: \$50,00 The smallest group: \$150 Indicator <\$15,000 \$15,000 - \$24,999 \$25,000 - \$34,999 \$35,000 - \$49,999 \$50,000 - \$74,999	00 - \$74,999 (16		
\$64,124	\$39,941	\$154,937	\$100,000 - \$149,999 \$150,000 - \$199,999 \$200,000+	15.5% 6.6% 10.0%	+3.3% +2.2% +4.8%	
Median Household Income	Per Capita Income	Median Net Worth	<u></u> \$200,000+	10.0%		Bars show deviation from Cuyahoga County

This infographic contains data provided by Esri, Esri and Infogroup. The vintage of the data is 2019, 2024.

© 2020 Esri





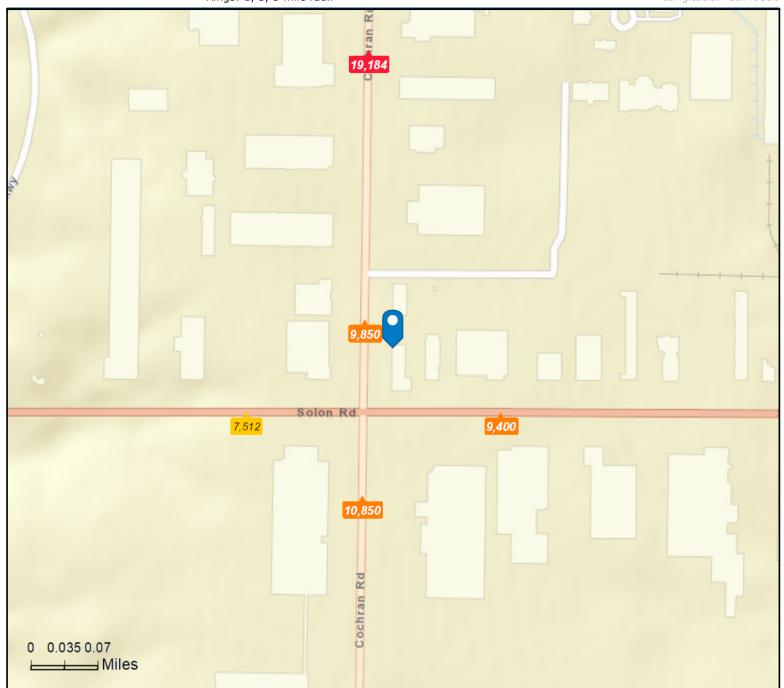
Traffic Count Map - Close Up

6325 Cochran Rd, Solon, Ohio, 44139 2 6325 Cochran Rd, Solon, Ohio, 44139

Rings: 1, 3, 5 mile radii

Prepared by Esri Latitude: 41.38813

Latitude: 41.38813 Longitude: -81.46850





Source: ©2019 Kalibrate Technologies (Q4 2019).

Average Daily Traffic Volume

▲Up to 6,000 vehicles per day ▲6,001 - 15,000

▲ 15,001 - 30,000

▲ 30,001 - 50,000

▲50,001 - 100,000

▲More than 100,000 per day



June 01, 2020