

735 CERAMIC PL

Westerville, OH 43081



| LEASE RATE | \$12.00 SF/YR |
|------------|---------------|
|------------|---------------|

OFFERING SUMMARY

| Available SF: | 460 - 4,256 SF |
|----------------|------------------------|
| Lease Rate: | \$12.00 SF/yr (NNN) |
| Lot Size: | 2.3 Acres |
| Year Built: | 1991 |
| Building Size: | 34,000 SF |
| Renovated: | 2004 |
| Zoning: | PID-Planned Industrial |

LOCATION OVERVIEW

The property is located in a primarily office area with some retail along W Schrock Road. It is located in close proximity to Mount Carmel St. Ann's hospital. There is easy access to I-270. The elevation is at street level and the terrain is flat. The traffic is normal and multiple public utilities are available.

PROPERTY HIGHLIGHTS

- 4,200 SF available 1st floor
- 500 SF available 1st floor
- 2,500 SF can be made available on 2nd floor
- Flexible floor plans

PROPERTY WEBSITE

bit.ly/735CeramicPl

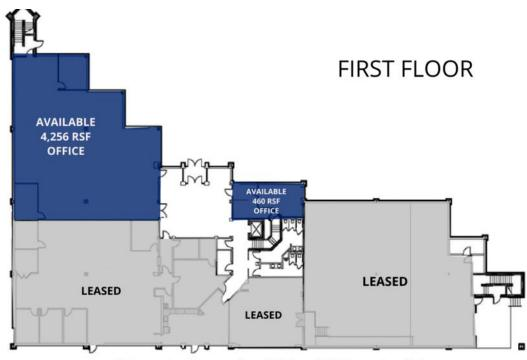
CBC-ASPIRE.COM





735 CERAMIC PL

Westerville, OH 43081



All sizes are based on approximate RSF using a 1.107 Common Area Factor

AVAILABLE SPACES

| SUITE | TENANT | SIZE (SF) | LEASE TYPE | LEASE RATE | DESCRIPTION |
|----------------------|-----------|-----------|------------|---------------|------------------|
| First Floor Office 1 | Available | 4,256 SF | NNN | \$12.00 SF/yr | 4,256 RSF Office |
| First Floor Office 2 | Available | 460 SF | NNN | \$12.00 SF/yr | 460 RSF Office |

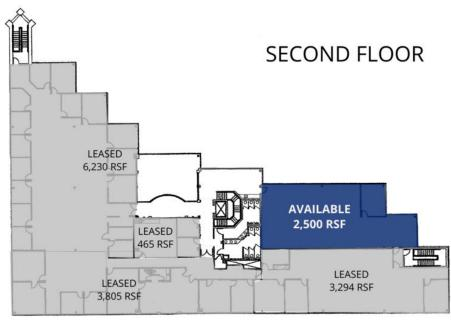
CBC-ASPIRE.COM





735 CERAMIC PL

Westerville, OH 43081



All sizes are based on approximate RSF using a 1.107 Common Area Factor

AVAILABLE SPACES

| SUITE | TENANT | SIZE (SF) | LEASE TYPE | LEASE RATE | DESCRIPTION |
|-----------------------|-----------|-----------|------------|---------------|------------------|
| Second Floor Office 1 | Available | 2,500 SF | NNN | \$12.00 SF/yr | 2,500 RSF Office |

CBC-ASPIRE.COM







735 CERAMIC PL


Westerville, OH 43081











CBC-ASPIRE.COM





735 CERAMIC PL

Westerville, OH 43081





CBC-ASPIRE.COM



735 CERAMIC PL

Westerville, OH 43081



| POPULATION | 1 MILE | 3 MILES | 5 MILES |
|---------------------|-----------|-----------|-----------|
| Total Population | 8,889 | 103,473 | 238,339 |
| Average age | 34.3 | 35.0 | 35.1 |
| HOUSEHOLDS & INCOME | 1 MILE | 3 MILES | 5 MILES |
| | | 0 1111220 | 0 1111220 |
| Total households | 3,837 | 40,847 | 94,961 |
| # of persons per HH | 2.3 | 2.5 | 2.5 |
| Average HH income | \$60,011 | \$64,087 | \$68,655 |
| Average house value | \$166,321 | \$174,722 | \$199,169 |
| | | | |

^{*} Demographic data derived from 2010 US Census

| CROSS STREETS | DIR | YEAR | COUNTS |
|------------------------------|-----|------|------------|
| Cleveland Ave & W Schrock Rd | N | 2010 | 47,880 ADT |
| W Schrock Rd & Lauffer Rd | Е | 2012 | 21,670 ADT |



CBC-ASPIRE.COM

