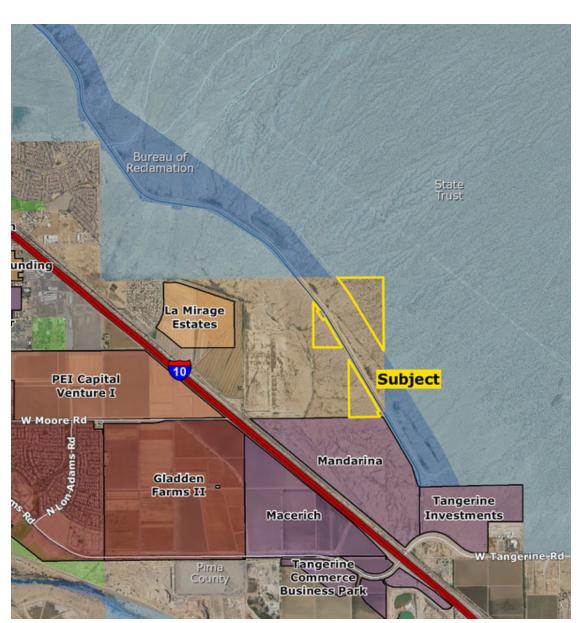




NORTH MARANA 104 ACRES | EXECUTIVE SUMMARY





OFFERING SUMMARY

Submit Sale Price:

Size: ±104.0 Acres

Parcel: 217-33-001E, 217-33-001F,

217-33-001D

Zoning: Zone E – Transportation Corridor Zone

PROPERTY OVERVIEW

These parcels are strategically located in the north Marana submarket area. This area is one of the fastest growing submarkets in Pima County and has experienced significant momentum over the past 36 months. With several developments planned on the eastside of Interstate 10 and new access roads in design, these parcels are positioned well for the areas future growth.

LOCATION

Located near the future intersection of Adonis and Tangerine Roads, east of Interstate 10

UTILITIES *

Electricity: Trico

Telephone: Century Link Cable: Comcast Company and Satellite Television

Solid Waste: Private Collector

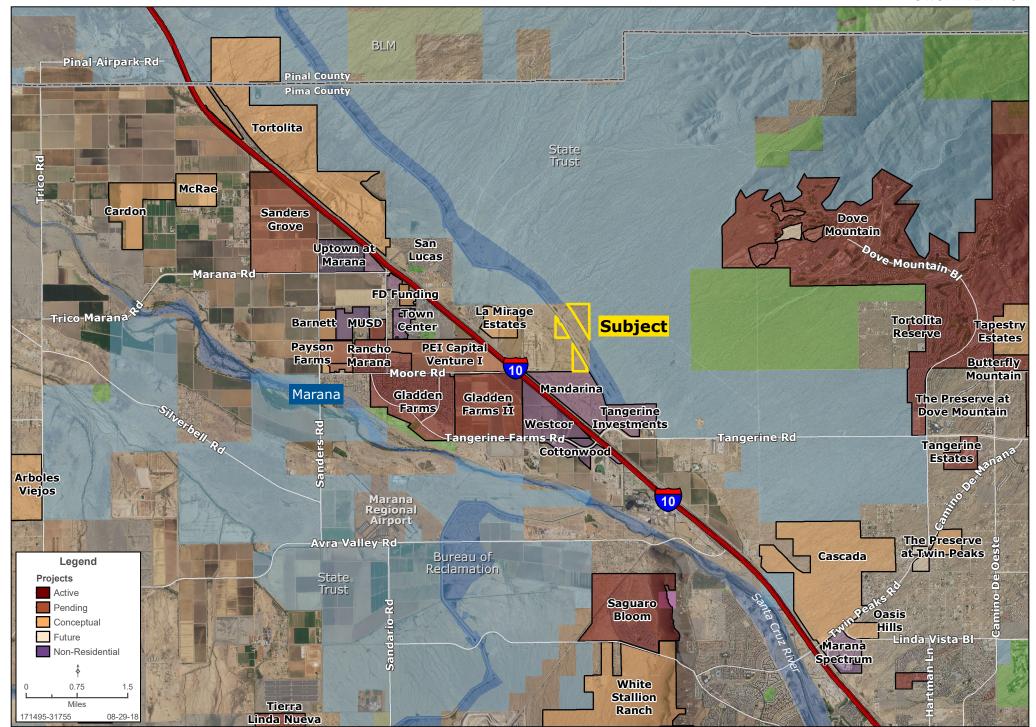
Water: Town of Marana Water Department
Sewer: Town of Marana Waste Water service
Fire/Emergency Vehicle Service: Northwest Fire District
Police: Town of Marana Police Department

* No Utility Infrastructure Currently to Site

MARANA 104 SURROUNDING DEVELOPMENT MAP

Will White | John Carroll | 480.483.8100 | www.landadvisors.com

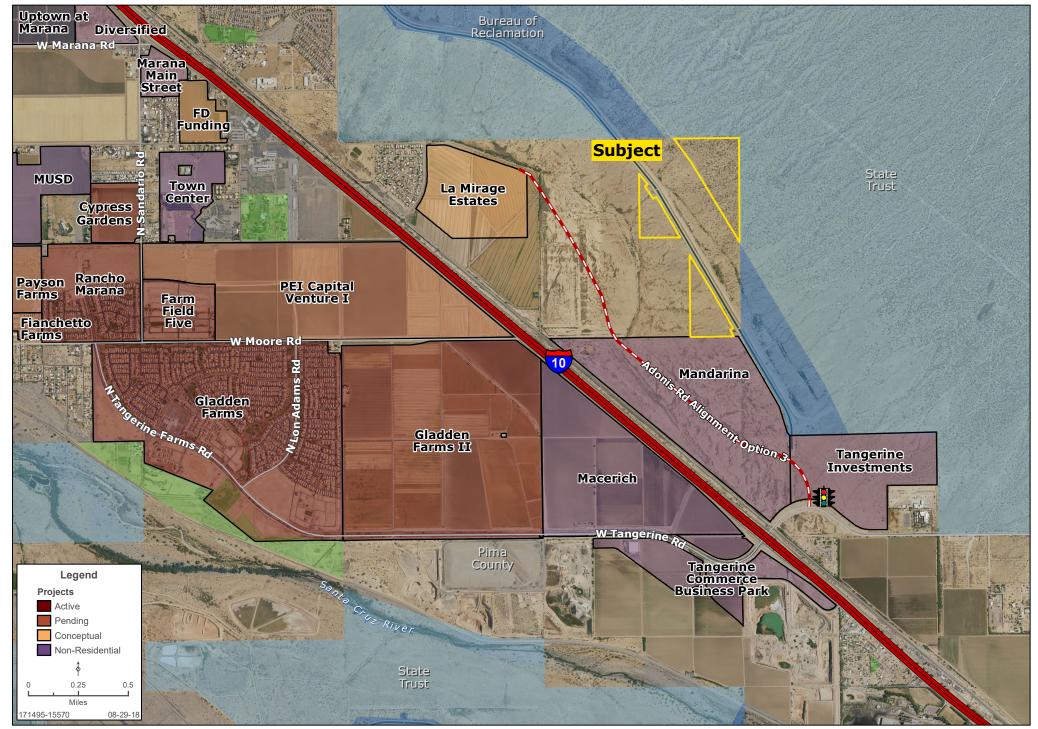




NORTH MARANA 104 ACRES SURROUNDING AREA MAP

Will White | John Carroll | 520.514.7454 | www.landadvisors.com





MARANA 104 PROPERTY DETAIL MAP

Will White | John Carroll | 480.483.8100 | www.landadvisors.com



