

SAL

CBCWORLDWIDE.COM

TALUS STREET BUSINESS LOT

\$250,000

1090 Talus Street Bogart, GA 30622

AVAILABLE SPACE 0.83 Acres

AREA

1090 Talus Street is a .83 acre lot zoned B-2 off of Highway 78 across from the Prince Avenue Christian School and adjacent to a Oconee Animal Hospital, New Image Dentistry, Dollar General and a large single family residential neighborhood. Located in Oconee County in between Athens & Monroe. Located on a pin corner at the entrance to the Oconee County approved Meadowlands Senior Living Community.



OFFICE

Jonathan Hogan 706 714 6956 jon.b.hogan@gmail.com GA #397149

©2021 Coldwell Banker. All Rights Reserved. Coldwell Banker and the Coldwell Banker Commercial logos are trademarks of Coldwell Banker Real Estate LLC. The Coldwell Banker® System is comprised of company owned offices which are owned by a subsidiary of Realogy Brokerage Group LLC and franchised offices which are independently owned and operated. The Coldwell Banker System fully supports the principles of the Equal Opportunity Act.

COLDWELL BANKER COMMERCIAL UPCHURCH REALTY 2405 West Broad Street, Athens, GA 30606 706.354.7870





1090 Talus Street, Bogart, GA 30622

Property Overview

Additional Photos

Location Map

Demographics Map & Report





SAL

TALUS STREET BUSINESS LOT

1090 Talus Street, Bogart, GA 30622





OFFERING SUMMARY

Sale Price: \$250,000

Lot Size: 0.83 Acres

Zoning: B-2

PROPERTY OVERVIEW

1090 Talus Street is a commercial lot zoned B-2 off of Highway 78 in Bogart, Georgia across from the Prince Avenue Christian School and adjacent to Oconee Animal Hospital, New Image Dentistry, Dollar General and a large single family residential neighborhood. This property is located on a pin corner at one of the entrances to the Oconee County approved Meadowlands Continued Care Retirement Community and shopping center. The retail component of the Meadowlands project includes 179,000 square feet of commercial space, which will be anchored by a 65,000-square-foot grocery store. The senior living component will consist of 517 residential units. There will be a total of 101 independent living units comprised of cottages, quadraplex buildings, mansion flats buildings, and Meriweather flat buildings. B-2 zoning allows for various uses including, but not limited to: medical centers, professional offices, food and beverage establishments, retail shops, auto parts stores. This property is located in Oconee County in between Athens-Clarke and Walton counties.

PROPERTY HIGHLIGHTS

- · Located on a pin corner at one of the entrances to the Meadowlands Continued Care Retirement Community.
- Zoned B-2 and adjacent to occupied commercial buildings and a large single family neighborhood.
- Off of Highway 78 with close proximity to Athens-Clarke & Walton counties.
- Oconee County is continually recognized a top school district in the State of Georgia.


CBCWORLDWIDE.COM

Jonathan Hogan 706 714 6956 jon.b.hogan@gmail.com GA #397149





1090 Talus Street, Bogart, GA 30622







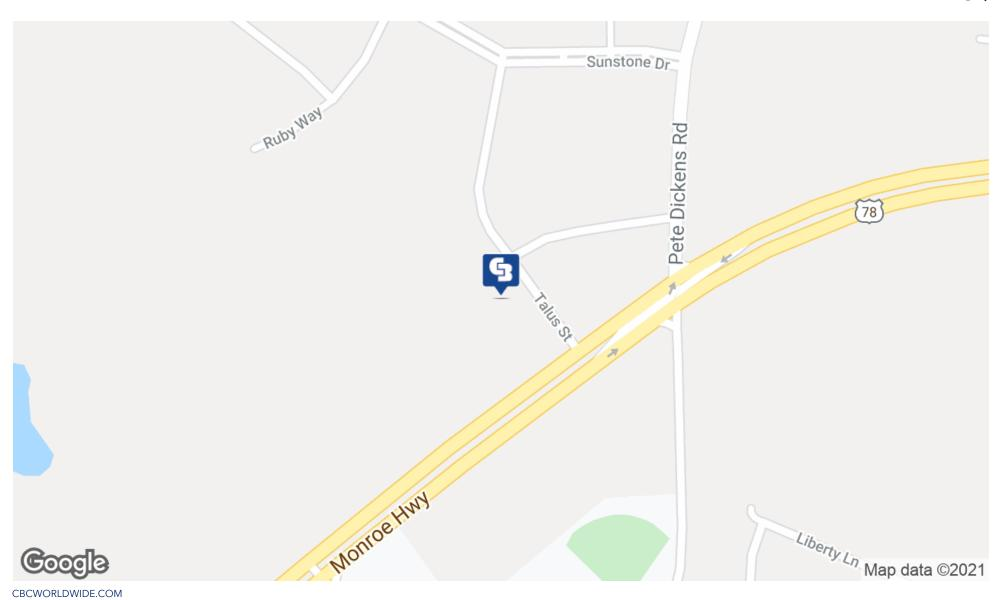
CBCWORLDWIDE.COM

Jonathan Hogan 706 714 6956 jon.b.hogan@gmail.com GA #397149





1090 Talus Street, Bogart, GA 30622



CBCWORLDWIDE.COM



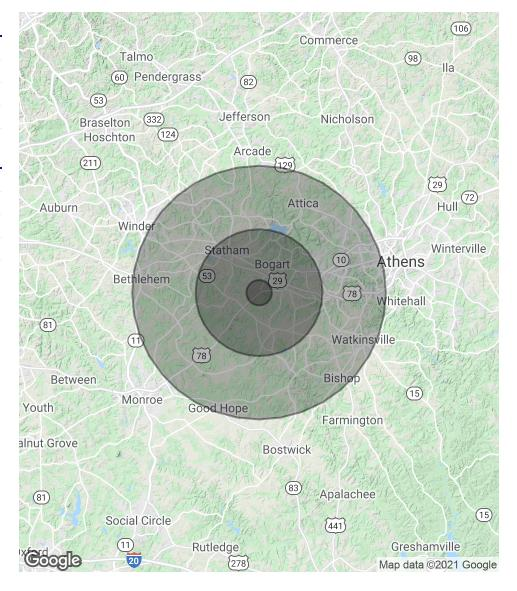




1090 Talus Street, Bogart, GA 30622

POPULATION	1 MILE	5 MILES	10 MILES
Total Population	728	19,745	85,309
Average age	39.0	37.1	35.8
Average age (Male)	38.4	36.2	34.7
Average age (Female)	39.3	37.5	36.5
HOUSEHOLDS & INCOME	1 MILE	E NAULEC	40 NAU EC
11003E110ED3 & II4COME	I WILE	5 MILES	10 MILES
Total households	265	7,192	31,973
Total households	265	7,192	31,973

^{*} Demographic data derived from 2010 US Census





Jonathan Hogan 706 714 6956 jon.b.hogan@gmail.com GA #397149

