

INDUSTRIAL PROPERTY

FOR LEASE

±4,000 SF SHOP / WAREHOUSE

46 Walman Avenue, Clifton, NJ 07011

For More Information, Contact

Kenneth F. Crimmins, CCIM, SIOR
Chairman & CEO

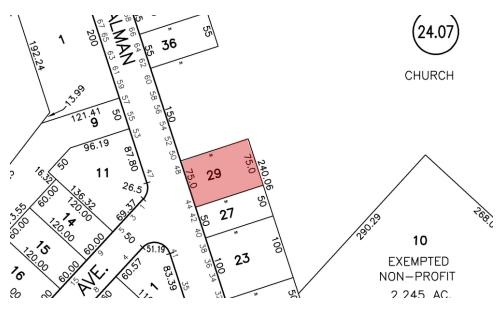
kfcrimmins@blauberg.com 973-379-6644 Ext. 111 Brian DiPinto
Executive Director
bdipinto@blauberg.com
Cell 732-672-0412



830 Morris Turnpike, Suite 201, Short Hills, NJ 07078

www.blauberg.com

46 Walman Avenue, Clifton, NJ 07011



Google Taxon State Pkwy (Toll road) Garden State Pkwy (Toll road) Fdison State Pkwy (Toll road) Faiget Ave Piaget Ave Map data ©2019

PROPERTY DESCRIPTION

±4,000 SF Shop / Warehouse

LOCATION DESCRIPTION

Less than 1 Mile to Garden State Parkway Exit 155B

Approx. 2 Miles to I-80

Approx. 0.5 Miles to Route 46

OFFERING SUMMARY

Lease Rate:	\$6,450 per month (Full Service)	
Available SF:	4,000 SF	
Building Size:	4,000 SF	

PROPERTY HIGHLIGHTS

• ±4,000 SF Shop / Warehouse

ALBION PLACE

- ±500 SF Office
- ±2,000 SF Outside Storage
- Ideal for Plumbers, Electricians and Other Tradesman
- Lot Size at ±0.19 Acres (Block 24.07, Lot 29)
- Zoned R-A3
- Lease at \$6,450 Per Month MG + Utilities



46 Walman Avenue, Clifton, NJ 07011








830 Morris Turnpike Suite 201 Short Hills, NJ 07078

THE BLAU & BERG COMPA

46 Walman Avenue, Clifton, NJ 07011












46 Walman Avenue, Clifton, NJ 07011

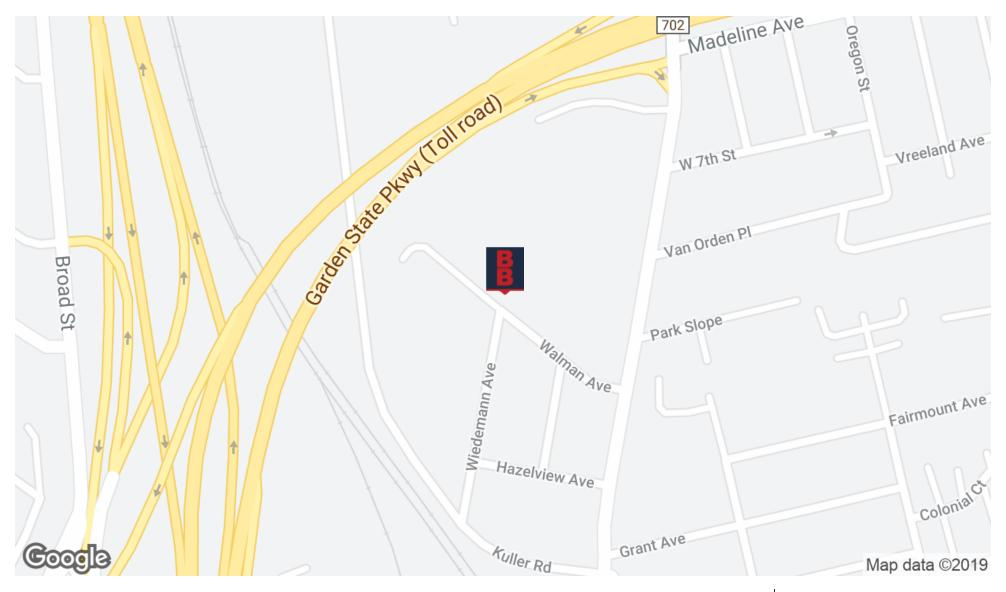


830 Morris Turnpike Suite 201 Short Hills, NJ 07078

www.blauberg.com

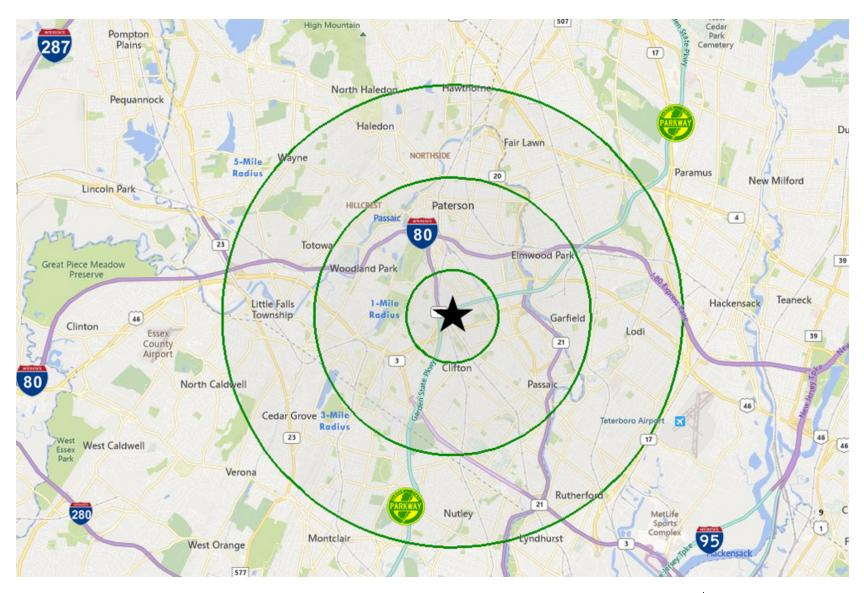


46 Walman Avenue, Clifton, NJ 07011





46 Walman Avenue, Clifton, NJ 07011





46 Walman Avenue, Clifton, NJ 07011

<u>Radius</u>	1 Mile	3 Mile	5 Mile
Population:			
2024 Projection	28,853	313,384	656,276
2019 Estimate	28,733	310,449	647,838
2010 Census	28,471	301,160	626,626
Growth 2019-2024	0.42%	0.95%	1.30%
Growth 2010-2019	0.92%	3.08%	3.39%
2019 Population Hispanic Origin	11,247	163,263	256,764
2019 Population by Race:			
White	22,416	220,625	479,945
Black	2,030	54,384	90,617
Am. Indian & Alaskan	314	5,694	8,136
Asian	2,794	18,587	49,574
Hawaiian & Pacific Island	38	712	1,133
Other	1,142	10,447	18,433
U.S. Armed Forces:	3	50	117
Households:			
2024 Projection	9,884	101,123	226,211
2019 Estimate	9,854	100,128	223,214
2010 Census	9,832	96,936	215,850
Growth 2019 - 2024	0.30%	0.99%	1.34%
Growth 2010 - 2019	0.22%	3.29%	3.41%
Owner Occupied	5,686	42,374	116,671
Renter Occupied	4,168	57,753	106,544
2019 Avg Household Income	\$85,991	\$74,024	\$92,319
2019 Med Household Income	\$64,976	\$53,854	\$68,131
2019 Households by Household Inc:			
<\$25,000	1,898	25,722	45,047
\$25,000 - \$50,000	2,080	21,363	40,508
\$50,000 - \$75,000	1,511	16,692	35,004
\$75,000 - \$100,000	1,504	13,030	29,287
\$100,000 - \$125,000	759	7,225	20,120
\$125,000 - \$150,000	626	4,912	14,486
\$150,000 - \$200,000	809	6,264	18,596
\$200,000+	667	4,920	20,167



46 Walman Avenue, Clifton, NJ 07011

