2.98 ACRES FOR SALE

LOCATION: ALONG ONE OF THE ONLY SERVICE ROADS ALONG THE WEST SIDE OF STATE

HIGHWAY 288 JUST SOUTH OF ALMEDA GENOA ROAD AND NORTH OF THE SOUTH

SAM HOUSTON TOLLWAY, CITY OF HOUSTON, HARRIS COUNTY, TEXAS.

KEY MAP #573S

SIZE: 2.9844 ACRES / 130,000 S.F. - WILL DIVIDE IN HALF

PRICE: \$16.00 PSF (\$2.080.000)

FRONTAGE/ 447 FEET OF FRONTAGE ALONG S.H. 288 SERVICE ROAD

DIMENSIONS: 289 FEET ALONG ANDERSON ROAD - A DEDICATED ROAD ALONG THE SOUTHERN

BORDER THAT HAS NOT BEEN CONSTRUCTED.

289 FEET ALONG THE NORTH BORDER

447 FEET ALONG M.C.GRATH ROAD – A DEDIATED RD ALONG WESTERN BORDER

* BOTH ANDERSON AND McGRATH ROADS HAVE NOT BEEN DEVELOPED.

UTILITIES: THERE IS A CITY OF HOUSTON 16" WATER MAIN LINE ALONG THE SOUTH SIDE OF

ALMEDA GENOA THAT WILL HAVE TO BE EXTENDED TO THE SUBJECT PROPERTY OTHERWISE A WATER WELL IS RECOMMENDED. THE CITY WILL REIMBURSE A PORTION OF THE CONSTRUCTION AND ENGINEERING COSTS. THERE IS A PRIVATE SANITARY SEWAGE "PACKAGE PLANT" ON THE TRUCK STOP PROPERTY TO THE NORTH THAT CAN BE UTILIZED FOR A FEE. THE PLANT CAN ONLY SERVICE LOWER DENSITY DEVELOPMENT. HIGH DENSITY WILL REQUIRE EXPANSION OF THE PLANT. THE OTHER OPTION IS EXTENDING AND CONNECTIING TO A 12" CITY OF HOUSTON SANITARY LINE LOCATED AT THE E. ANDERSON ST. AND HOPPER ST. INTERSECTION ABOUT 2000 FEET EAST OF THE SUBJECT PROPERTY. CAPCAITY IS AVAILABLE FOR ALMOST ANY TYPE USE HOWEVER AN EXTENSION LINE, PRIVATE PUMP STATION AND PRIVIATE FORCE MAIN WITH CONNECTION WILL BE REQUIRED AT THE DEVELOPER'S COST. THE CITY WILL ALSO REQUIRE AN

IMPACT FEE. A SEPTIC SYSTEM WILL BE MORE COST EFFECTIVE.

EASEMENTS: COMMON PERIMETER UTILITY EASEMENTS AND BUILDING SET BACKS APPLY.

ZONING/ NO ZONING. ARCHITECTURAL APPROVAL REQUIRED BY THE SELLER IF HALF

RESTRICTIONS: THE TRACT IS PURCHASED.

TOPOGRAPHY THE TRACT IS GENERALLY FLAT WITH MATURE TREES AND BRUSH.

& DRAINAGE: STORM WATER DRAINAGE IS SUBJECT TO HARRIS COUNTY FLOOD CONTROL

APPROVAL. DETENTION WILL PROBABLY BE REQUIRED.

AREA DEVEL- A MANUFACTURED HOME SALES BUSINESS IS LOCATED NEAR THE SOUTH

OPMENT: BORDER.

COMMENTS: THIS IS ONE OF THE ONLY SERVICE ROADS LOCATED ALONG S.H. 288. THERE IS

EXCELLENT VISIBLITY FROM THE FREEWAY. A 3 ACRE TRACT LOCATED ADJACENT AT THE NORTHERN BORDER IS FOR SALE BY THE SAME OWNER AND

COULD BE ADDED IF MORE THAN 2.98 ACRES IS NEEDED.

FOR MORE INFORMATION CONTACT:

TIM OPATRNY

TAO INTERESTS, INC.

770 South Post Oak Lane, Suite 540

Houston, Texas 77056

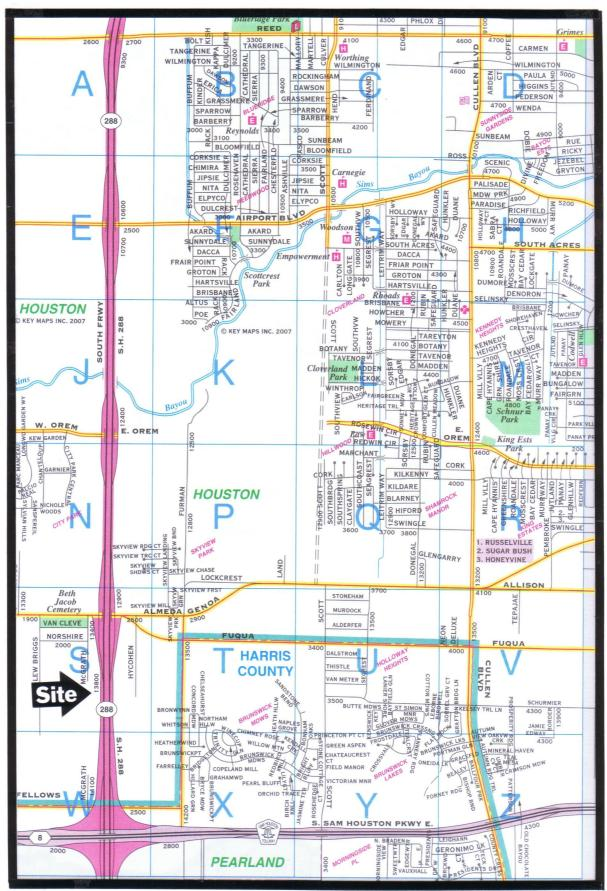
713-621-9841 866-749-5988 (EFAX)

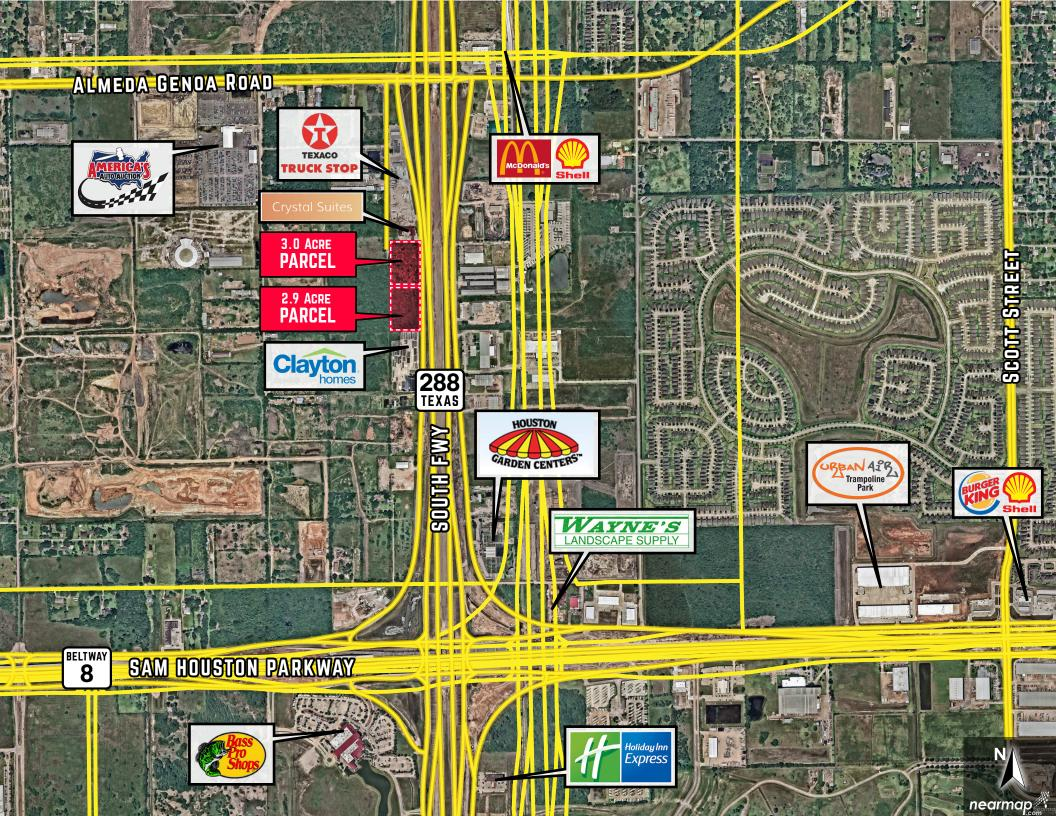
tim@taointerests.com

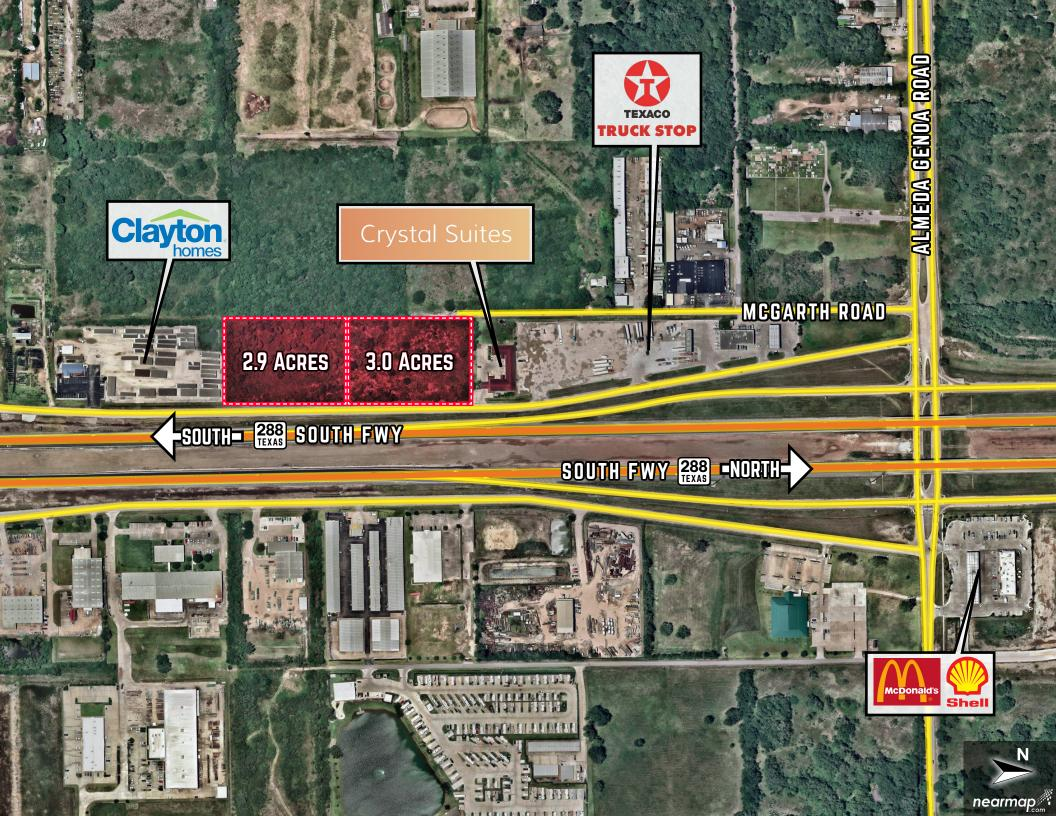
TAOInterests.com

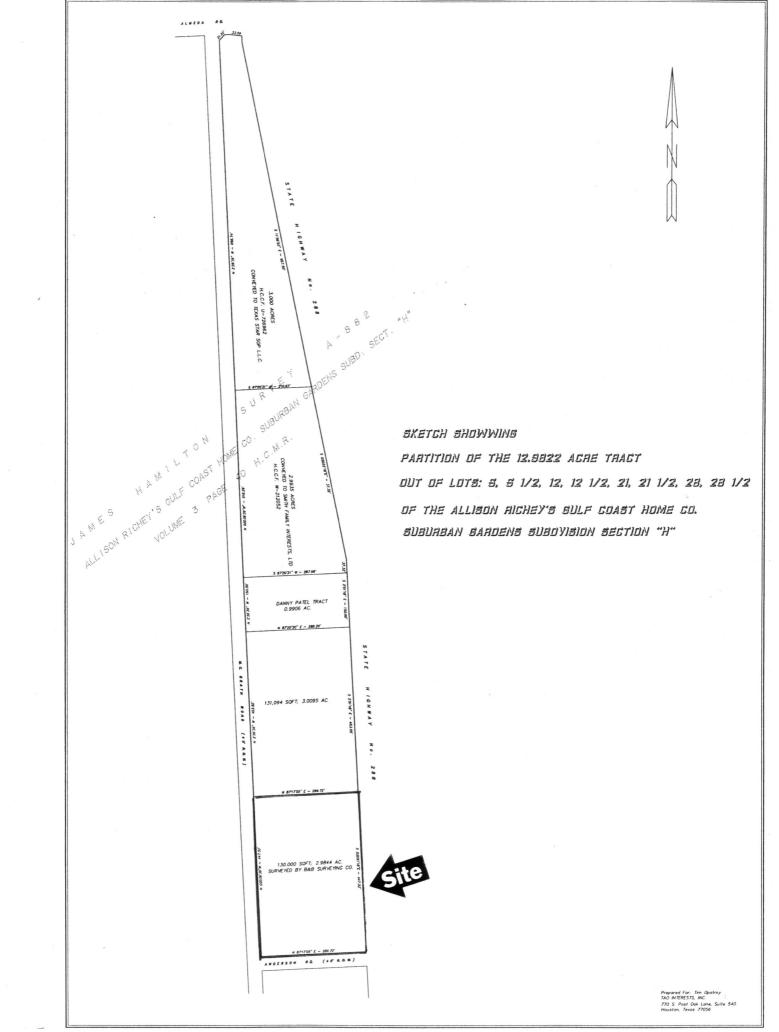
Area Map











TH

RO

7

0

40° R.

0

×



INFORMATION ABOUT BROKER SERVICES

770 South Post Oak Lane, Suite 540 Houston, TX 77056 TAOInterests.com 713-631-9841

Texas law requires all real estate license holders to give you the following information about brokerage services to prospective buyers, sellers and landlords.

TYPES OF REAL ESTATE LICENSE HOLDERS:

- A BROKER is responsible for all brokerage activities, including acts performed by sales agents sponsored by the Broker.
- A SALE AGENT must be sponsored by a broker and works with clients on behalf of the broker.

A BROKER'S MINIMUM DUTIES REQUIRED BY LAW (A client is the person or party that the broker represents):

- Put the interests of the client above all others, including the broker's own interests;
- Inform the client of any material information about the property or transaction received by the broker;
- Answer the client's questions and present any offer to or counter-offer from the client and
- Treat all parties to a real estate transaction honestly and fairly.

A LICENSE HOLDER CAN REPRESENT A PARTY IN A REAL ESTATE TRANSACTION:

AS AGENT FOR OWNER (SELLER/LANDORD): The broker becomes the property owner's agent through an agreement with the owner, usually in a written listing to sell or property management agreement. An owner's agent must perform the broker's minimum duties above and must inform the owner of any material information about the property or transaction known by the agent, including information disclosed to the agent or subagent by the buyer or buyer's agent.

AS AGENT FOR BUYER/TENANT: The broker becomes the buyer/tenant's agent by agreeing to represent the buyer, usually through a written representation agreement. A buyer's agent must perform the broker's minimum duties above and must inform the buyer of any material information about the property or transaction known by the agent, including information disclosed to the agent by the seller or seller's agent.

AS AGENT FOR BOTH - INTERMEDIARY: To act as an intermediary between the parties the broker must first obtain the written agreement of each party to the transaction. The written agreement must state who will pay the broker and, in conspicuous bold or underlined print, set forth the broker's obligations as an intermediary. A broker who acts as an intermediary:

- Must treat all parties to the transaction impartially and fairly;
- May, with the parties' written consent, appoint a different license holder associated with the broker to each party (owner and buyer) to communicate with, provide opinions and advice to, and carry out the instructions of each party to the transaction.
- Must not, unless specifically authorized in writing to do so by the party, disclose:
- o that the owner will accept a price less than the written asking price;
- o that the buyer/tenant will pay a price greater than the price submitted in a written offer; and
- any coincidental information or any other information that a party specifically instructs the broker in writing not to disclose, unless required to do so by law.

AS SUBAGENT: A license holder acts as a subagent when aiding a buyer in a transaction without an agreement to represent the buyer. A subagent can assist the buyer but does not represent the buyer and must place the interests of the owner first.

TO AVOID DISPUTES, ALL AGREEMENTS BETWEEN YOU AND A BROKER SHOULD BE IN WRITING AND CLEARLY ESTABLISH:

- The broker's duties and responsibilities to you, and your obligations under the representation agreement.
- Who will pay the broker for services provided to you, when payment will be made and how the payment will be calculated.

LICENSE HOLDER CONTACT INFORMATION: This notice is being provided for information purposes. It does not create an obligation for you to use the broker's services. Please acknowledge receipt of this notice below and retain a copy for your records.

TAO Interests, Inc.	<u>0480438</u>	tim@taointerests.com	713-621-9841
Licensed Broker/Broker Firm Name	License No.	Email	Phone
<u>Tim Opatrny</u>	0235521	tim@taointerests.com	713-621-9841
Designated Broker of Firm	License No.	Email	Phone
Buyer / Tenant / Seller / Landlord Initials		Date	