

FOR LEASE



Square Feet: 2,269

Description: End-cap retail units available

Lease Rates: \$16 - 18, NNN

CAM: \$5.44 per square foot, 2016 est. Taxes: \$4.80 per square foot, 2016 est.

- Join national and local retailers in this thriving Woodbury retail center. Only two spaces available!
- The City Walk Mews are located on the first floor of a two-story mixed use project, with the second floor and rear as residential.
- Current retail tenants include H&R Block, Gophermods, Quizno's, Snyder Chiropractic, and more.
- Abundant parking both surface lot and street parking available.

FIM IGO 551.209.9613

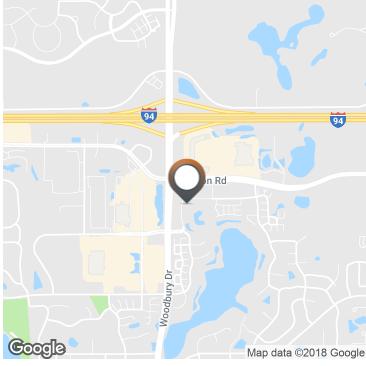
DERRICK JENSEN 651.209.9628 derrick@suntide.com



Woodbury, MN 55129

Executive Summary





OFFERING SUMMARY

Available SF: 1,429 SF

PROPERTY OVERVIEW
Square Feet: 2,269

Description: End-cap retail units available

Lease Rates: \$16 - 18, NNN

CAM: \$5.44 per square foot, 2016 est. Taxes: \$4.80 per square foot, 2016 est.

Lease Rate: Negotiable

28,490 SF

PROPERTY HIGHLIGHTS

- Join national and local retailers in this thriving Woodbury retail center. Only two spaces available!
- The City Walk Mews are located on the first floor of a two-story mixed use project, with the second floor and rear as residential.
- Current retail tenants include H&R Block, Gophermods, Quizno's, Snyder Chiropractic, and more.
- Abundant parking both surface lot and street parking available.

Traffic Count: 30,800

2550 University Avenue West#416-S | St. Paul, MN 55114 | 651.603.0321 | www.suntide.com

Building Size:



Woodbury, MN 55129

Additional Photos



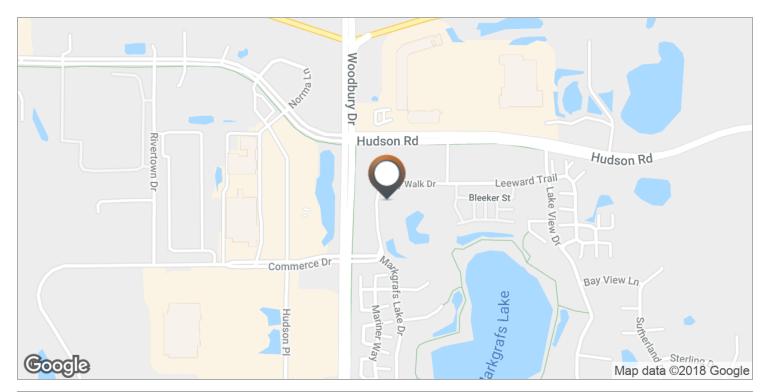






Woodbury, MN 55129

Location Maps

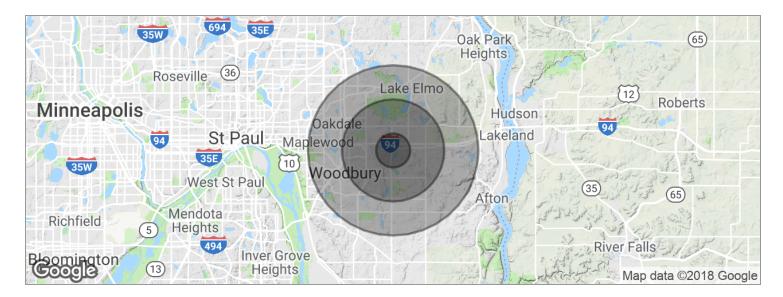






Woodbury, MN 55129

Demographics Map



POPULATION	1 MILE	3 MILES	5 MILES
Total population	4,699	35,532	90,866
Median age	36.0	36.2	36.5
Median age (Male)	34.4	34.9	35.5
Median age (Female)	37.0	37.1	37.4
HOUSEHOLDS & INCOME	1 MILE	3 MILES	5 MILES
HOUSEHOLDS & INCOME Total households	1 MILE 1,670	3 MILES 12,915	5 MILES 33,004
Total households	1,670	12,915	33,004

^{*} Demographic data derived from 2010 US Census



Woodbury, MN 55129

Retailer Map

