

442 MAIN STREET

HUDSON, MA 01749

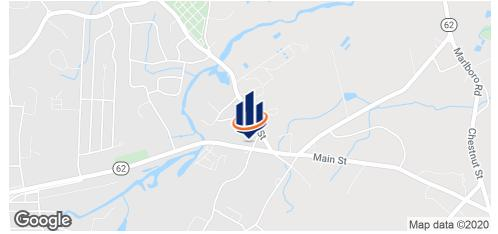
Alex Wood Advisor 508.820.2700 alex.wood@svn.com

Garrett Quinn Senior Advisor 508.271.9229 garrett.quinn@svn.com



Property Summary





OFFERING SUMMARY		PROPERTY OVERVIEW
Available SF:	850 SF	SVN Parsons Commercial Group is pleased to announce 850 SF of office space on lower Main Street in Hudson, MA. The space was formerly occupied by Weston Automotive. The space is located in a popular area, near many amenities and other thriving businesses.
Lease Rate:	Negotiable	PROPERTY HIGHLIGHTS
		Main Street signage available
		1-10 Parking Spaces
Lot Size:	0.55 Acres	Open floorplan
		Just 2 miles to I-290 and I-495
		Nearby businesses include: H&R Block, St. Mary's Credit Union, RE/Max Results Realty and more
Building Size:	850 SF	• 1 mile to Downtown restaurants such as Rail Trail Flatbread Co, The Horseshoe Pub, Vic's Diner, TC Landos and more!

442 MAIN STREET HUDSON, MA 01749

SVN | Parsons Commercial Group - Boston | Page 2

Additional Photos





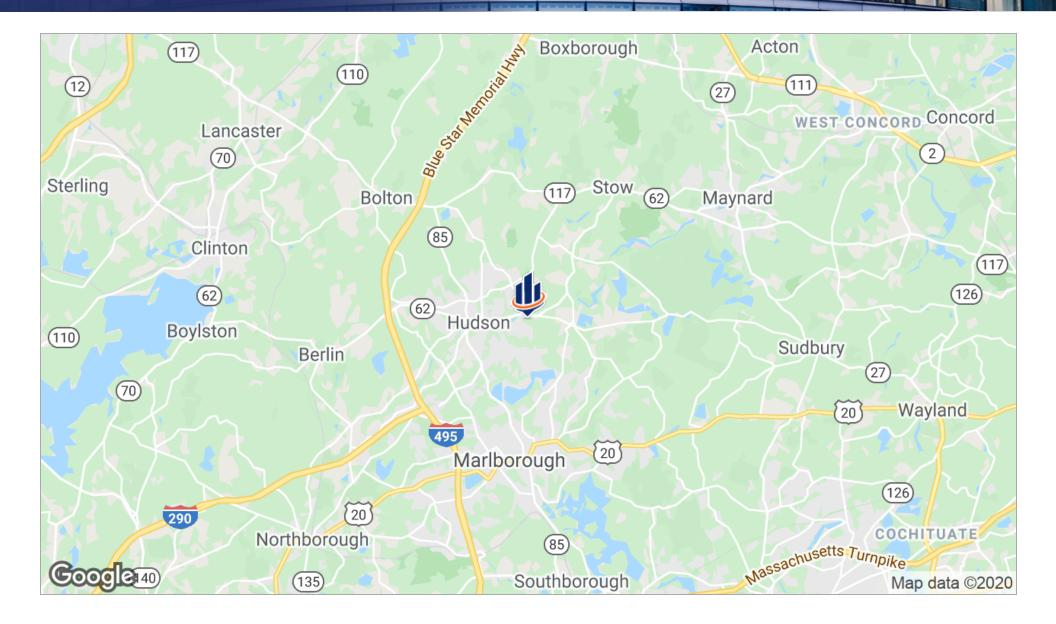




442 MAIN STREET HUDSON, MA 01749

SVN | Parsons Commercial Group - Boston | Page 3

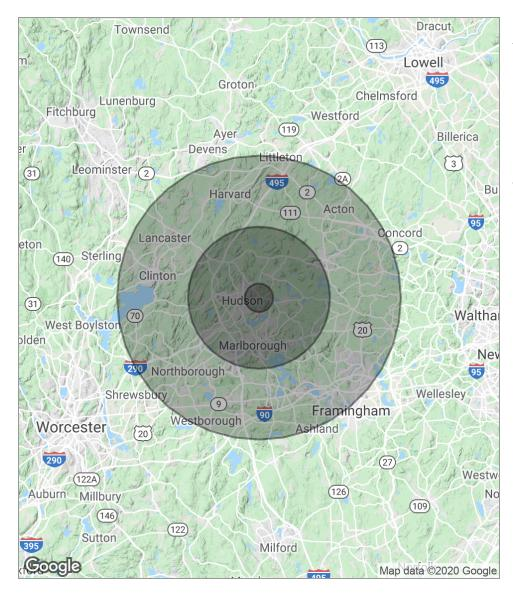
Location Maps



442 MAIN STREET HUDSON, MA 01749

SVN | Parsons Commercial Group - Boston | Page 4

Demographics Map



POPULATION	1 MILE	5 MILES	10 MILES
Total population	4,253	83,735	254,482
Median age	40.1	39.9	40.5
Median age (Male)	38.1	39.3	39.9
Median age (Female)	41.7	41.0	41.3
HOUSEHOLDS & INCOME	1 MILE	5 MILES	10 MILES
HOUSEHOLDS & INCOME	1 MILE 1,678	5 MILES 33,781	10 MILES 96,224
Total households	1,678	33,781	96,224

* Demographic data derived from 2010 US Census

442 MAIN STREET HUDSON, MA 01749

SVN | Parsons Commercial Group - Boston | Page 5