Executive Summary



		PROPERTY DESCRIPTION	
		Conveniently located on Route 20 in Downtown Sudbury	
AVAILABLE SF:	2,355 SF	PROPERTY HIGHLIGHTS	
		New Construction	
LEASE RATE:	Negotiable	 Potential Use for Medical, Retail, Restaurant, Bank and many more 	
		 Located in the heart of the retail center of Sudbury with direct access 	
		into the site from Route 20	
LOT SIZE:	0.62 Acres	 Surrounding retailers include: TJ Maxx, Pearle Vision, Subway, Rite 	
		Aid, Pure Barre, Elizabeth Grady, Fitness Together, Domino's, El	
		Basha, TD Bank and Sudbury Farms	
BUILDING SIZE:	5,936 SF		

415 BOSTON POST ROAD SUDBURY, MA 01776

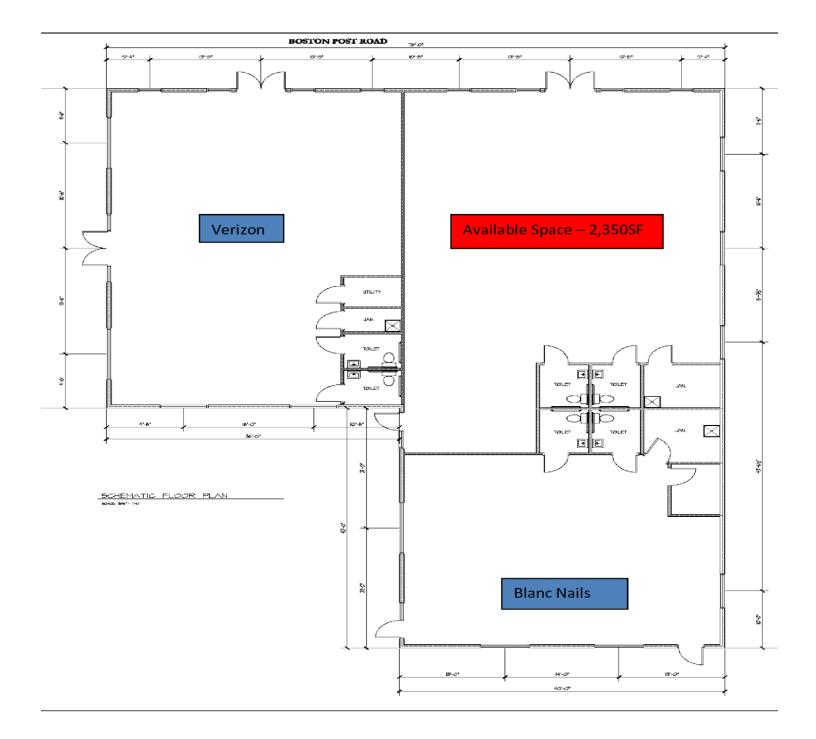
SVN | Parsons Commercial Group - Boston | Page 1

Ariel Photo



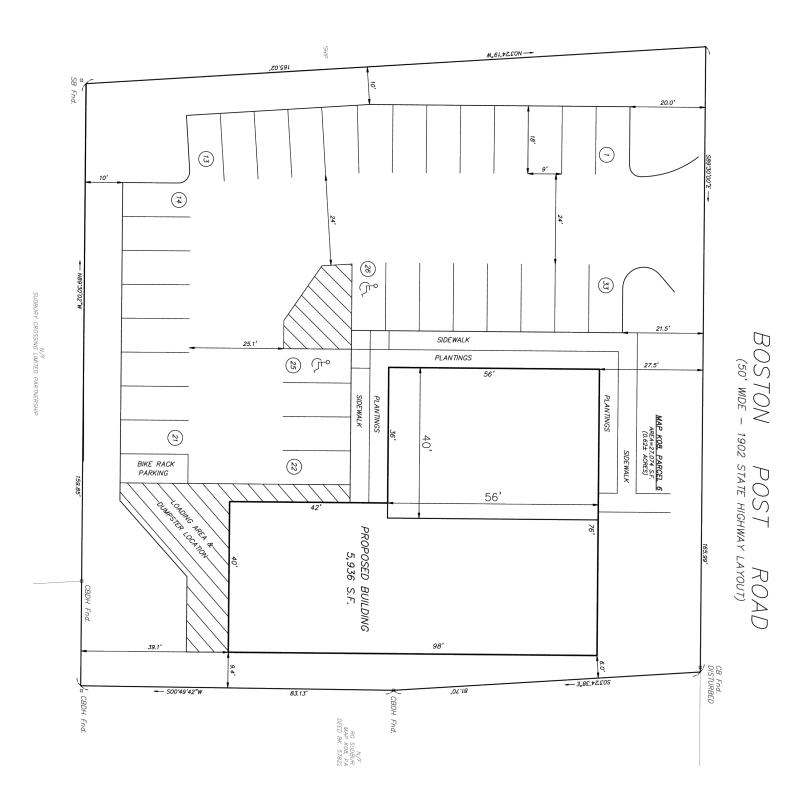
415 BOSTON POST ROAD SUDBURY, MA 01776

Additional Photos



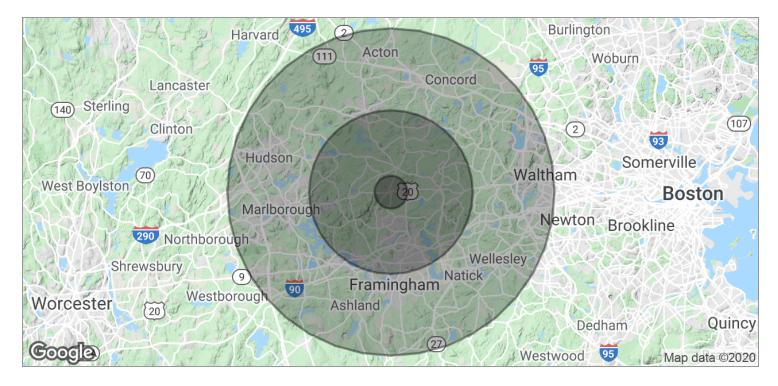
415 BOSTON POST ROAD SUDBURY, MA 01776

Site Plan



415 BOSTON POST ROAD SUDBURY, MA 01776

Demographics Map



POPULATION	1 MILE	5 MILES	10 MILES	
TOTAL POPULATION	2,340	96,837	364,712	
MEDIAN AGE	44.2	40.9	40.5	
MEDIAN AGE (MALE)	45.1	40.3	40.0	
MEDIAN AGE (FEMALE)	42.5	41.5	41.3	

HOUSEHOLDS & INCOME	1 MILE	5 MILES	10 MILES
TOTAL HOUSEHOLDS	777	35,825	137,992
# OF PERSONS PER HH	3.0	2.7	2.6
AVERAGE HH INCOME	\$173,447	\$122,235	\$124,267
AVERAGE HOUSE VALUE	\$640,410	\$502,146	\$500,824

415 BOSTON POST ROAD SUDBURY, MA 01776