### **Vineland Marketplace**

Vineland, New Jersey 08360



Demographics	3 mile	5 mile	10 mile
Population			
2023 (projection)	27,688	71,720	125,783
2018 (estimate)	28,987	75,524	131,554
2010 (census)	29,409	76,776	134,906
Number of HH			
2023 (projection)	11,525	28,660	48,625
2018 (estimate)	11,261	28,184	47,768
2010 (census)	10,964	27,484	46,884
Average HH Income			
2023 (projection)	\$79,815	\$87,461	\$88,749
2018 (estimate)	\$68,588	\$72,839	\$73,649
2010 (census)	\$56,683	\$62,723	\$62,886
Median Age			
2018 (estimate)	36.0	37.1	38.2
<b>Daytime Population</b>			
2018 (estimate)	26,424	62,506	104,260





# Vineland, New Jersey

## **Vineland Marketplace**



**Location:** 

Vineland Marketplace is a new retail development, adjacent to the site of a planned future expansion. These properties are located at the northeastern corner of South Delsea Drive (NJ Route 47) and NJ Route 55, in Cumberland County, Vineland, New Jersey 08360. The properties are across from Cumberland Mall, which is anchored by Boscov's and features Bed Bath & Beyond, Marshall's, Dick's Sporting Goods, Michaels, BJ's Wholesale Club, Home Depot, Best Buy, Burlington.

GLA: Traffic: TBD

Two way average daily traffic NJ Route 55: 27,000 cars per day

South Delsea Drive/NJ Route 47: 23,000 cars per day

### RD Management LLC

#### **Darren Sasso**

212-265-6600 x354 dsasso@rdmanagement.com

810 Seventh Avenue, 10th floor New York, NY 10019

RD Management LLC is ranked one of the Top 100 Retail Real Estate Owners in the U.S.

Information furnished is from sources deemed reliable, but is not guaranteed by RD Management and is subject to change in price, corrections, errors and omissions, prior sales or withdrawal without notice.

Vineland Marketplace

South Delsea Drive (NJ Route 47) & NJ Route 55

Vineland, New Jersey 08360



**Vineland Marketplace** 

A. Vacant Land

(125' x 82.6' irr.)

C. Checkers

B. Available

D. Vacant Land

E. Vacant Land

48.79 acres

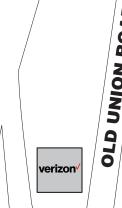
10,336 sf

10.55 acres

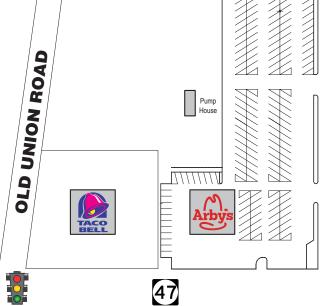
1,025 sf

**3.83 acres** 

**55** 



**55** 




48.79 acres Raymour **Proposed** &Flanigan Gabe's (Owned by Others) Proposed Expansion Parking

Vacant Land 10.55 acres

**Vacant Land** 

A

D



47





Vacant Land

E

COLLEGE

DRIVE

3.83 acres





Proposed)





**SOUTH DELSEA DRIVE** 









New York, NY 10019

Information furnished is from sources deemed reliable, but is not guaranteed by RD Management and is subject to change in price, corrections, errors and omissions, prior sales or withdrawal without notice.