

# EASE 日 〇 兄

## JE INDUSTRIAL BUILDING

\$0.65 SF/month (NNN)

1724 Garrett St Enumclaw, WA 98022

**AVAILABLE SPACE** 9,944 SF

AREA

Near SR 410 in Enumclaw.



**OFFICE** 

Brandon Thomas 206 303 9595 bthomas@cbcworldwide.com

©2021 Coldwell Banker. All Rights Reserved. Coldwell Banker and the Coldwell Banker Commercial logos are trademarks of Coldwell Banker Real Estate LLC. The Coldwell Banker® System is comprised of company owned offices which are owned by a subsidiary of Realogy Brokerage Group LLC and franchised offices which are independently owned and operated. The Coldwell Banker System fully supports the principles of the Equal Opportunity Act.

COLDWELL BANKER COMMERCIAL DANFORTH 33313 1st Way S, Federal Way, WA 98003 253.874.3200



## JE INDUSTRIAL BUILDING

1724 Garrett St, Enumclaw, WA 98022



### **OFFERING SUMMARY**

Available SF: 9,944 SF

Lease Rate: \$0.65 SF/month (NNN)

Suite: A

Lot Size: 1.42 Acres

Building Size: 20,549 SF

Zoning: LI - Light Industrial

### CBCWORLDWIDE.COM

Brandon Thomas 206 303 9595 bthomas@cbcworldwide.com

### **PROPERTY OVERVIEW**

Industrial space with approx. 7,600 SF paved, fenced yard storage in rear. Light Industrial Zoning. 2 GL Doors. 2 story, 2,048 SF of office space.








# JE INDUSTRIAL BUILDING

1724 Garrett St, Enumclaw, WA 98022







CBCWORLDWIDE.COM






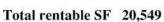
**NORTH** 



## JE INDUSTRIAL BUILDING

1724 Garrett St, Enumclaw, WA 98022





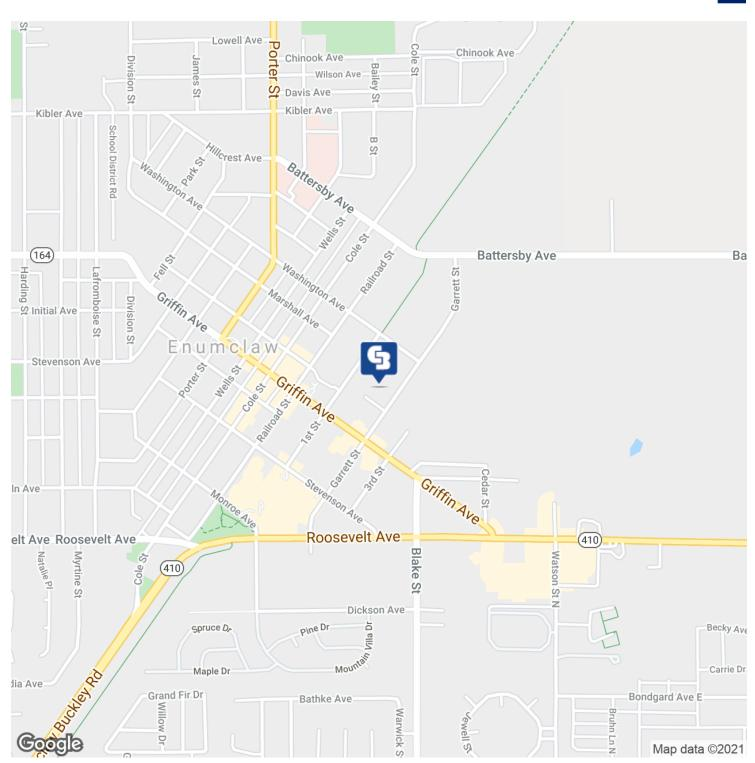




# LEASE

## JE INDUSTRIAL BUILDING

1724 Garrett St, Enumclaw, WA 98022





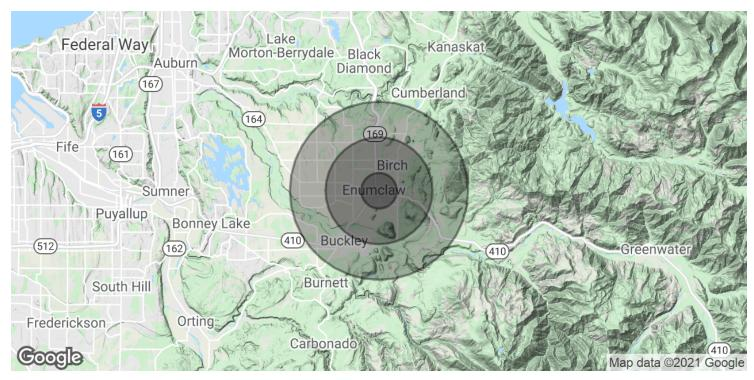




# LEASE

## JE INDUSTRIAL BUILDING

1724 Garrett St, Enumclaw, WA 98022



POPULATION	1 MILE	3 MILES	5 MILES
Total Population	5,086	15,602	25,782
Average age	42.0	41.4	42.6
Average age (Male)	40.2	39.8	41.1
Average age (Female)	44.1	43.4	44.3
HOUSEHOLDS & INCOME	1 MILE	3 MILES	5 MILES
Total households	2,185	6,351	9,808
# of persons per HH	2.3	2.5	2.6
Average HH income	\$67,614	\$72,261	\$74,225
Average house value	\$427,081	\$456,229	\$475,524

<sup>\*</sup> Demographic data derived from 2010 US Census

