

(induss

FOR LEASE 6,254± SF RETAIL CENTER SEMMES, AL

Mae's Original BAR B QUE



Forum Shops Retail Center

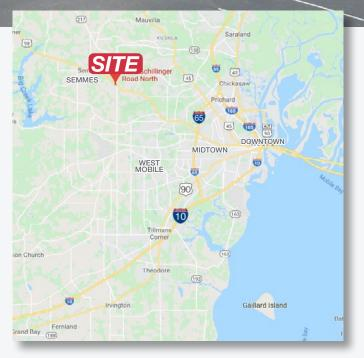
3385 Schillinger Rd. N Semmes, AL 36575

Property Features

- Building Size: 37,341 ± SF
- Available: 6,254± SF (Unit 17)
- WalMart Supercenter shadow center
- Excellent location with great access and visibility
- Located on main retail corridor of Semmes
- Tenant Mix includes Moe's Original BBQ, Hibbett Sports, Anytime Fitness, Rent-A-Center, Cricket Wireless and more
- Constructed in 2007 with roof replaced this year
- \$73,000+ Average Household Income with 14% projected for 2024

LEASE RATE: \$8.00/SF NNN

NO WARRANTY OR REPRESENTATION, EXPRESS OR IMPLIED, IS MADE AS TO THE ACCURACY OF THE INFORMATION CONTAINED HEREIN, AND THE SAME IS SUBMITTED SUBJECT TO ERRORS, OMISSIONS, CHANGE OF PRICE, RENTAL OR OTHER CONDITIONS, PRIOR SALE, LEASE OR FINANCING, OR WITHDRAWAL WITHOUT NOTICE, AND OF ANY SPECIAL LISTING CONDITIONS IMPOSED BY OUR PRINCIPALS NO WARRANTIES OR REPRESENTATIONS ARE MADE AS TO THE CONDITION OF THE PROPERTY OR ANY HAZARDS CONTAINED THEREIN ARE ANY TO BE IMPLIED.



For more information: Jay D. Roberds, SIOR

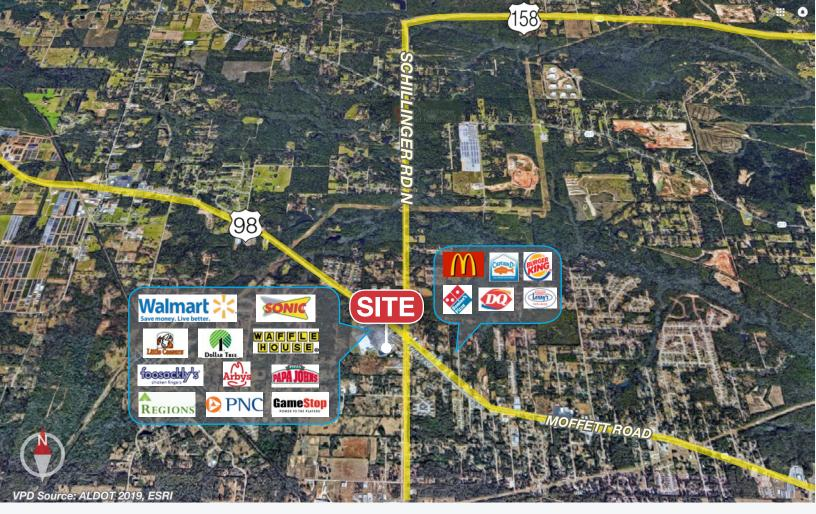
251.753.1015 cell · jay@nai-mobile.com

Niki Coker

251.490.7494 cell · niki@nai-mobile.com

56 St. Emanuel St. Mobile, AL 251.438.4312 www.nai-mobile.com

1



Location Description:

Excellent location at the major intersection of Schillinger Rd. N and HWY 98/Moffett Rd. in Semmes, AL. HWY 98 is a major retail corridor with 26,000+ vehicles per day. The 37,341 square foot building is a WalMart Supercenter shadow center, with other nearby tenants such as Dollar Tree, Walgreens, Autozone and more. 2019 Population is 49,161 within a five mile radius and is projected for 0.44% growth by 2024.

Moffett Rd.	0.2 miles	
Magnolia Grove Golf Course	3.5 miles	
Old Shell Rd.	4.8 miles	
Mobile Regional Airport	5.7 miles	
I-65	7.7 miles	
Downtown Mobile	12.4 miles	
I-10	13.5 miles	



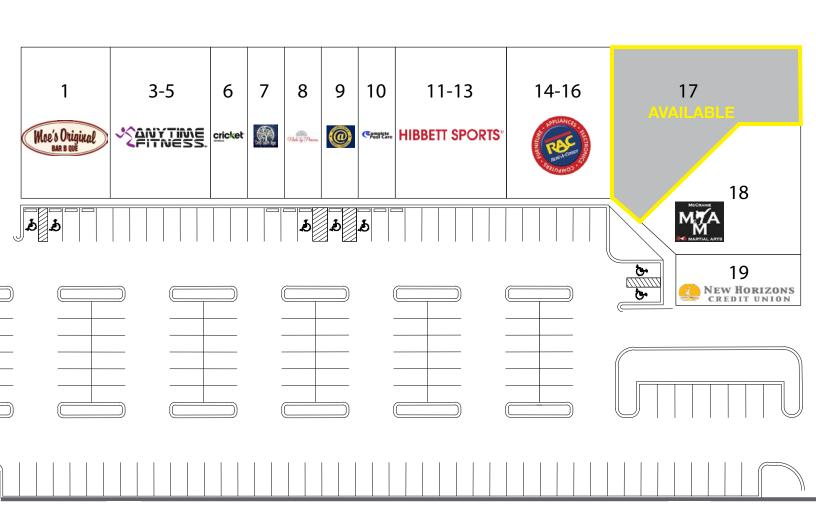
Demographics

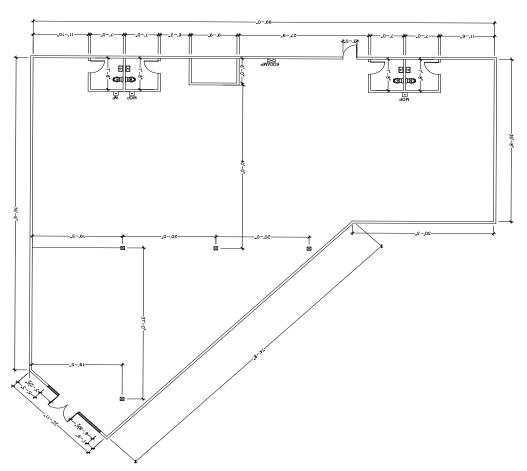
2019	1 mile	3 mile	5 mile
POPULATION	2,995	17,251	49,161
# OF HOUSEHOLDS	1,132	6,309	17,962
AVG. HH INCOME	\$75,629	\$73,146	\$65,135
ANNUAL GROWTH RATE	0.671%	0.57%	0.44%

Source: ©ESRI 2019



56 St. Emanuel St. Mobile, AL 251.438.4312 2 www.nai-mobile.com













*



