

24.1 Acres - Pleasant Ave., Fairfield, OH 45014



SALE OVERVIEW

SALE PRICE:	\$850,000		
LOT SIZE:	24.1 Acres		
APN #:	A0700020000013, A0700020000014, A0700020000015		
ZONING:	Neighborhood Business (C-1)		
MARKET:	Cincinnati		
SUB MARKET:	Fairfield (Butler County)		
CROSS STREETS:	Pleasant Ave. And John Gray Rd.		
TRAFFIC COUNT:	18,588		

PROPERTY DESCRIPTION

Owner says sell! Price reduced! 24.05 acres commercial land in Fairfield, Ohio. Rare, large infill site in established Fairfield community. Terrific opportunity for commercial or mixed-use development. High-traffic corner location! Approximately 150,000 people in 5 miles! Driveway in place at north end of site. Owner will divide as small as 1-2 acres.

LOCATION OVERVIEW

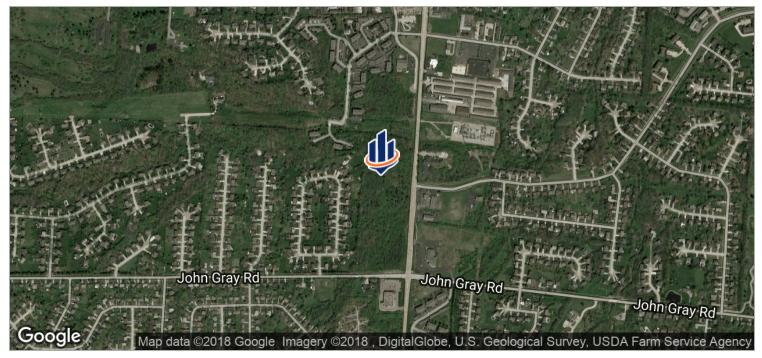
Located just 1.5 miles from I-275 / St. Rt. 127 [Hamilton Ave.] exit! Across from a number of businesses including Walgreens, Family Video, Marco's Pizza, Carpet Discounter, Fairfield Storage, and The Goddard School. Downtown Hamilton, OH is less than 15 minutes north. Downtown Cincinnati is 30 minutes south.



ZACHARY SCHUNN



24.1 Acres - Pleasant Ave., Fairfield, OH 45014







ZACHARY SCHUNN



24.1 Acres - Pleasant Ave., Fairfield, OH 45014








24.1 Acres - Pleasant Ave., Fairfield, OH 45014








24.1 Acres - Pleasant Ave., Fairfield, OH 45014







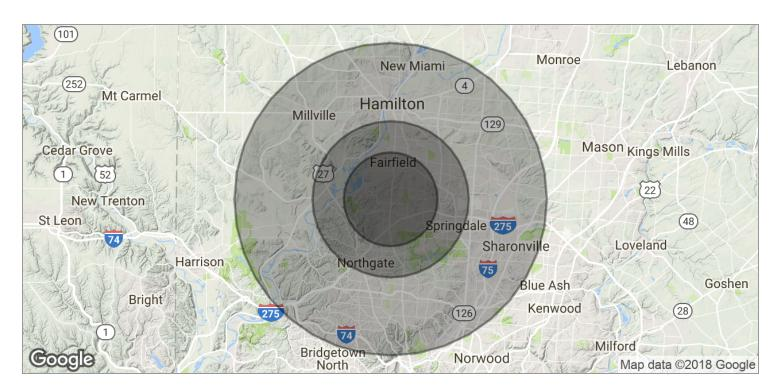




ZACHARY SCHUNN



24.1 Acres - Pleasant Ave., Fairfield, OH 45014



POPULATION	3 MILES	5 MILES	10 MILES	
TOTAL POPULATION	57,981	149,785	510,504	
MEDIAN AGE	37.8	37.0	37.4	
MEDIAN AGE (MALE)	37.2	35.6	35.7	
MEDIAN AGE (FEMALE)	38.3	38.1	38.6	
HOUSEHOLDS & INCOME	3 MILES	5 MILES	10 MILES	
TOTAL HOUSEHOLDS	22,031	57,486	200,710	
# OF PERSONS PER HH	2.6	2.6	2.5	
AVERAGE HH INCOME	\$69,009	\$61,998	\$64,054	
AVERAGE HOUSE VALUE	\$163,859	\$154,950	\$167,702	

