

MASSEY

2076 GRIFFIN RD., LAKELAND, FL 33810

RYAN SAMPSON, CCIM, ALC Principal D. 813.287.8787 x4 M. 813.417.5928 Ryan@TheDirtDog.com



Confidentiality & Disclaimer

All materials and information received or derived from Eshenbaugh Land Company its directors, officers, agents, advisors, affiliates and/or any third party sources are provided without representation or warranty as to completeness, veracity, or accuracy, condition of the property, compliance or lack of compliance with applicable governmental requirements, developability or suitability, financial performance of the property, projected financial performance of the property for any party's intended use or any and all other matters.

Eshenbaugh

LAND COMPANY Celebrating 25 Years

Neither Eshenbaugh Land Company its directors, officers, agents, advisors, or affiliates makes any representation or warranty, express or implied, as to accuracy or completeness of the any materials or information provided, derived, or received. Materials and information from any source, whether written or verbal, that may be furnished for review are not a substitute for a party's active conduct of its own due diligence to determine these and other matters of significance to such party. Eshenbaugh Land Company will not investigate or verify any such matters or conduct due diligence for a party unless otherwise agreed in writing.

EACH PARTY SHALL CONDUCT ITS OWN INDEPENDENT INVESTIGATION AND DUE DILIGENCE.

Any party contemplating or under contract or in escrow for a transaction is urged to verify all information and to conduct their own inspections and investigations including through appropriate third party independent professionals selected by such party. All financial data should be verified by the party including by obtaining and reading applicable documents and reports and consulting appropriate independent professionals. Eshenbaugh Land Company makes no warranties and/ or representations regarding the veracity, completeness, or relevance of any financial data or assumptions. Eshenbaugh Land Company does not serve as a financial advisor to any party regarding any proposed transaction. All data and assumptions regarding financial performance, including that used for financial modeling purposes, may differ from actual data or performance. Any estimates of market rents and/or projected rents that may be provided to a party do not necessarily mean that rents can be established at or increased to that level. Parties must evaluate any applicable contractual and governmental limitations as well as market conditions,vacancy factors and other issues in order to determine rents from or for the property.

Legal questions should be discussed by the party with an attorney. Tax questions should be discussed by the party with a certified public accountant or tax attorney. Title questions should be discussed by the party with a title officer or attorney. Questions regarding the condition of the property and whether the property complies with applicable governmental requirements should be discussed by the party with appropriate engineers, architects, contractors, other consultants and governmental agencies. All properties and services are marketed by Eshenbaugh Land Company in compliance with all applicable fair housing and equal opportunity laws.

Eshenbaugh Land Company is a licensed real estate brokerage firm in Florida and William A. Eshenbaugh is the broker of record.



PROPERTY DESCRIPTION

The opportunity to acquire a 19 AC parcel within the city of Lakeland that is zoned for up to 228 multi-family units. It is within walking distance of Lakeland Square Mall, a bus stop, and a Publix anchored shopping center.

LOCATION DESCRIPTION

The parcel is located on the south side of Griffin Rd. just east of the Publix of the corner of Griffin Rd & Kathleen Rd.

MUNICIPALITY

Lakeland

PROPERTY SIZE

19.3 Acres

ZONING

The property is zoned MF 12 within the city of Lakeland.

PARCEL ID

23280200000034020

PRICE

\$2,750,000

BROKER CONTACT INFO

Ryan Sampson, CCIM, ALC Principal 813.287.8787 x4 Ryan@TheDirtDog.com

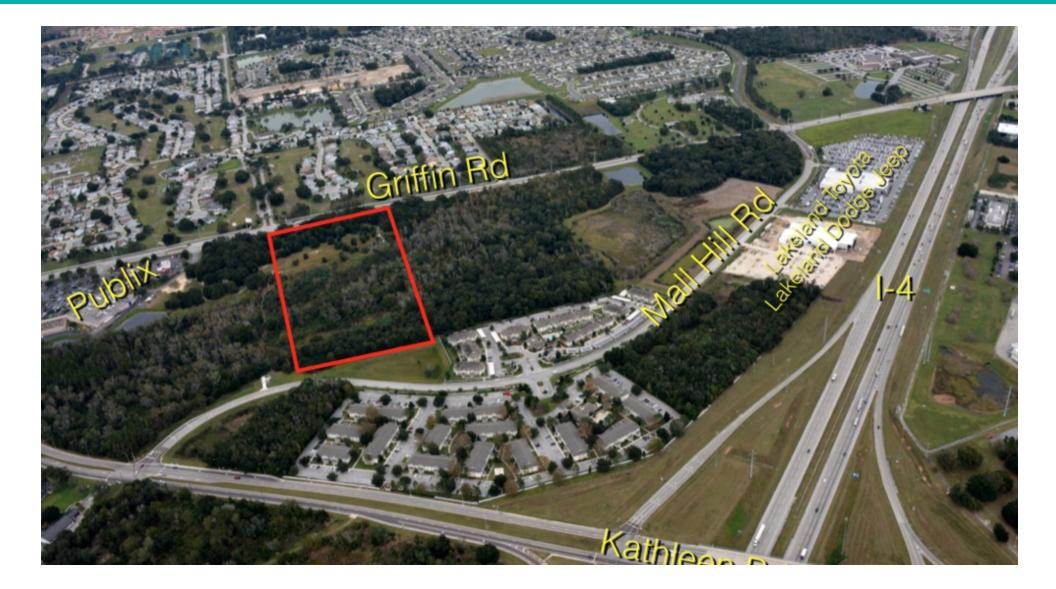


Aerial Map



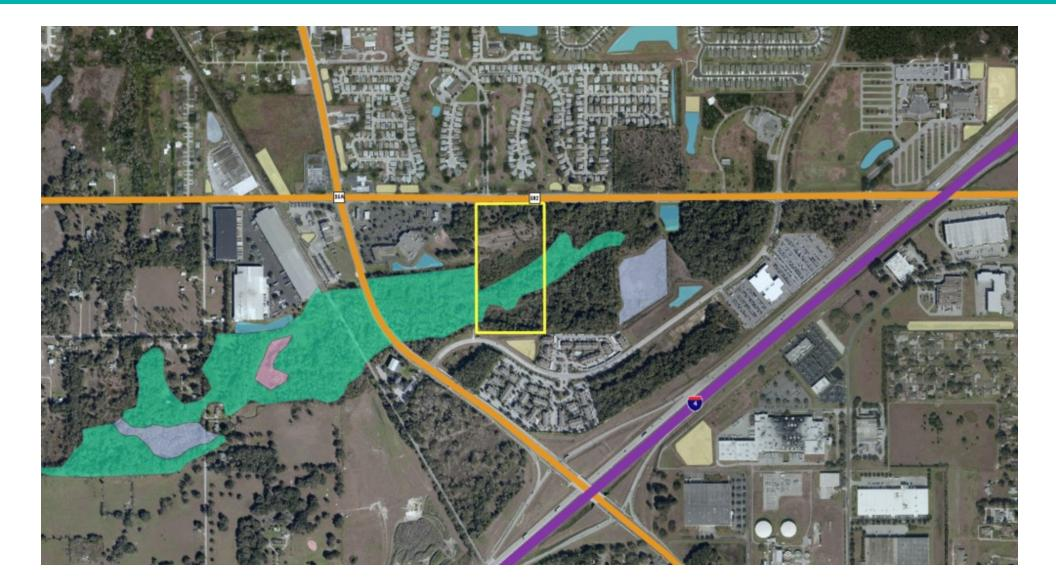


Additional Photos





Additional Photos

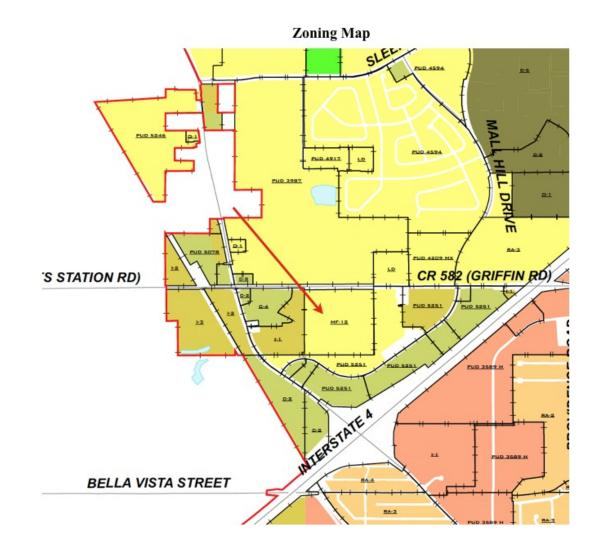






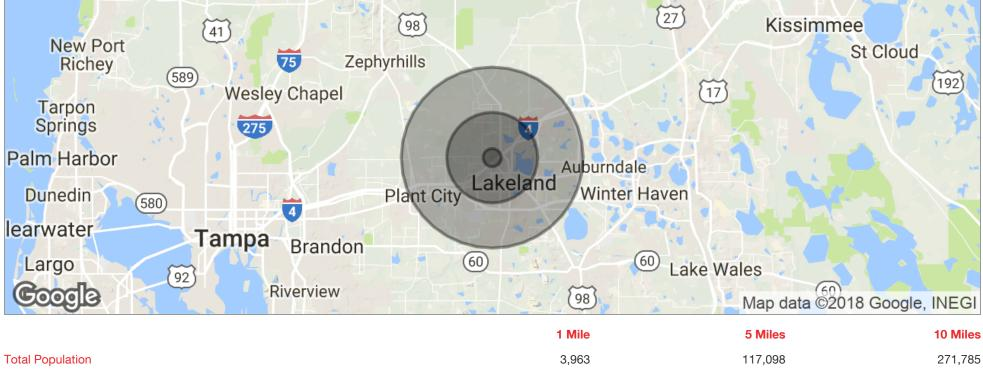


Zoning Map





Demographics Map

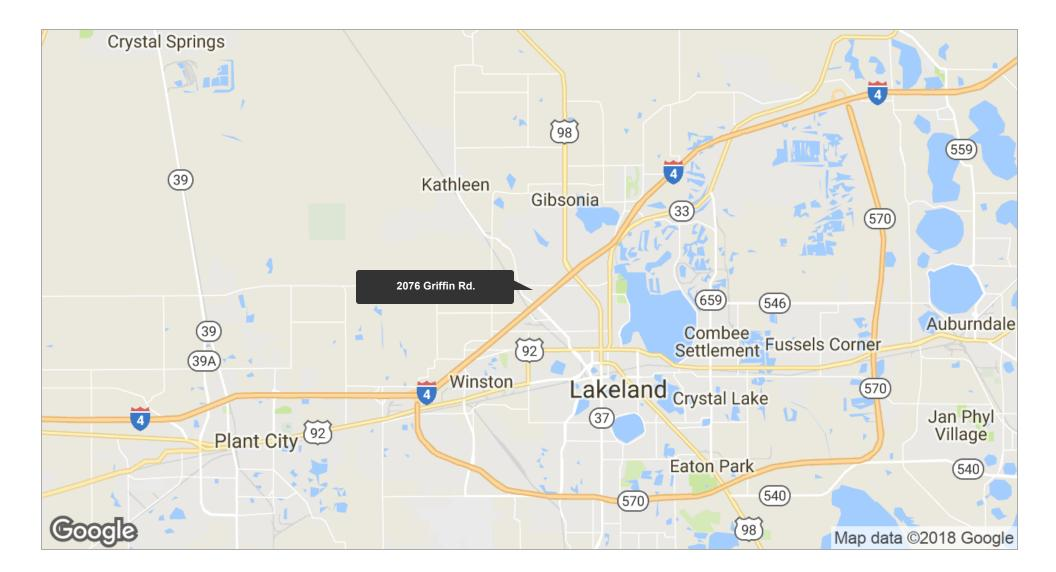


Total Population	3,963	117,098	271,785
Population Density	1,261	1,491	865
Median Age	44.3	39.2	39.2
Median Age (Male)	43.4	36.5	37.4
Median Age (Female)	45.8	41.3	40.8
Total Households	1,486	46,215	104,281
# of Persons Per HH	2.7	2.5	2.6
Average HH Income	\$46,747	\$50,741	\$59,918
Average House Value	\$160,186	\$151,903	\$181,799

* Demographic data derived from 2010 US Census



Regional Map





Location Maps

