LAND FOR SALE OR BUILD-TO-SUIT





Property Highlights

- Land available for sale or build-to-suit: 20,000-60,000 SF
- 2.5 acres with full cross easement parking
- **■** Located in Opportunity Zone
- Located on Richmond Road in between Miles Road and Emery Road
- In close proximity to I-271, I-480 & SR 422
- Join Jimmy Johns, Lavish Color Salon, Choice Cabinet, Huntington Bank & Don Ramon Mexican Restaurant

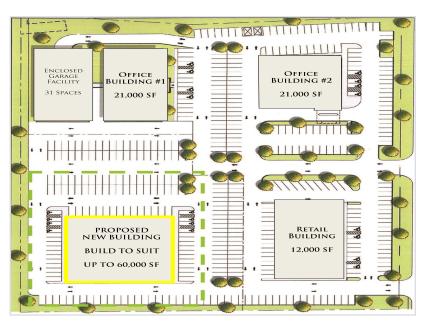
Contact Agent:

Brad Kowit

216.514.1400 x102 bkowit@kowitrealestate.com

Demographics:

Estimated Population	Daytime Employees	Average HH Income	
3 Miles: 54,416	3 Miles: 101,436	3 Miles: \$75,394	
5 Miles: 164,882	5 Miles: 170,421	5 Miles: \$91,881	
7 Miles: 349,641	7 Miles: 242,692	7 Miles: \$87,568	



LAND FOR SALE OR BUILD-TO-SUIT **RENDERING**



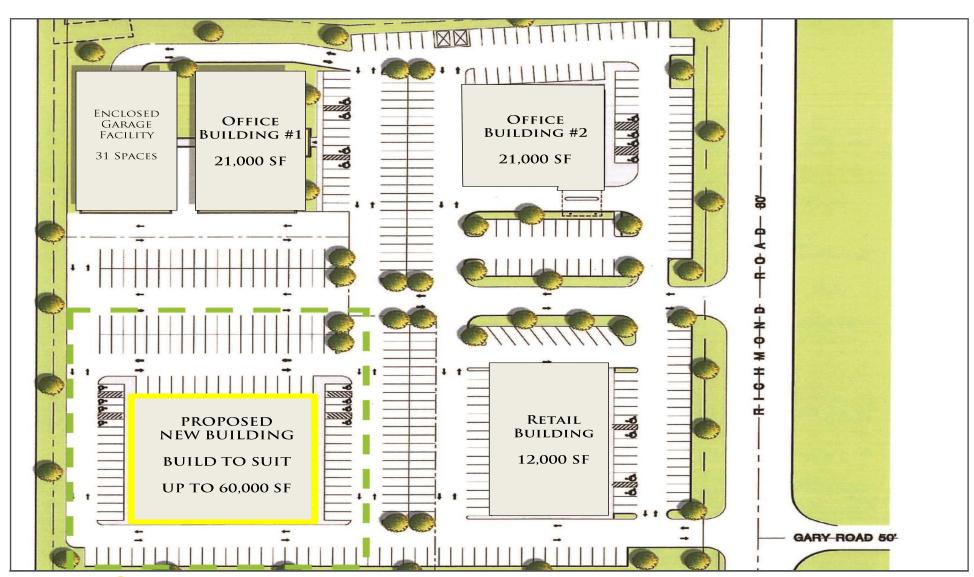


6009 Landerhaven Drive, Suite B Mayfield Heights, Ohio 44124 P: 216.514.1400 | www.kowitrealestate.com

Contact Agent:

Brad Kowit 216.514.1400 x102 bkowit@kowitrealestate.com

LAND FOR SALE OR BUILD-TO-SUIT **SITE PLAN**





6009 Landerhaven Drive, Suite B Mayfield Heights, Ohio 44124 P: 216.514.1400 | www.kowitrealestate.com

Contact Agent:

Brad Kowit 216.514.1400 x102 bkowit@kowitrealestate.com

LAND FOR SALE OR BUILD-TO-SUIT **AERIAL**





6009 Landerhaven Drive, Suite B Mayfield Heights, Ohio 44124 P: 216.514.1400 | www.kowitrealestate.com

Contact Agent:

Brad Kowit 216.514.1400 x102 bkowit@kowitrealestate.com

LAND FOR SALE OR BUILD-TO-SUIT **DEMOGRAPHICS**

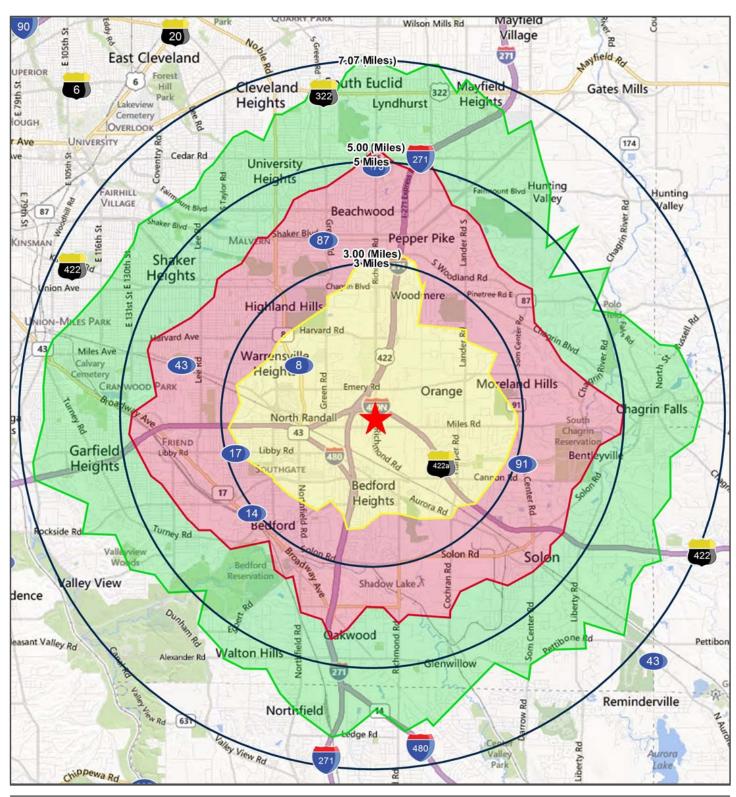
4830	Richmond Rd	O mai no dive	5 mi madica	7 mi madius	
3 mi radius 5 mi radius 7 mi radius Warrensville Heights, OH 44128					
POPULATION	2018 Estimated Population	54,416	164,882	349,641	
	2023 Projected Population	51,481	157,761	339,458	
	2010 Census Population	55,218	169,795	359,306	
	2000 Census Population	59,037	183,907	394,988	
	Projected Annual Growth 2018 to 2023	-1.1%	-0.9%	-0.6%	
	Historical Annual Growth 2000 to 2018	-0.4%	-0.6%	-0.6%	
	2018 Median Age	42.1	41.9	40.7	
HOUSEHOLDS	2018 Estimated Households	24,050	70,948	151,357	
	2023 Projected Households	23,154	69,077	149,713	
	2010 Census Households	23,534	70,457	149,841	
	2000 Census Households	23,955	73,822	158,862	
	Projected Annual Growth 2018 to 2023	-0.7%	-0.5%	-0.2%	
	Historical Annual Growth 2000 to 2018	-	-0.2%	-0.3%	
RACE AND ETHNICITY	2018 Estimated White	30.1%	40.7%	47.9%	
	2018 Estimated Black or African American	64.3%	53.4%	45.7%	
	2018 Estimated Asian or Pacific Islander	2.6%	3.2%	3.6%	
	2018 Estimated American Indian or Native Alaskan	0.2%	0.2%	0.1%	
	2018 Estimated Other Races	2.8%	2.6%	2.7%	
	2018 Estimated Hispanic	2.1%	2.1%	2.1%	
INCOME	2018 Estimated Average Household Income	\$75,394	\$91,881	\$87,568	
	2018 Estimated Median Household Income	\$55,832	\$67,060	\$64,071	
	2018 Estimated Per Capita Income	\$33,679	\$39,770	\$38,051	
EDUCATION (AGE 25+)	2018 Estimated Elementary (Grade Level 0 to 8)	1.7%	1.9%	1.9%	
	2018 Estimated Some High School (Grade Level 9 to 11)	6.8%	6.5%	6.6%	
	2018 Estimated High School Graduate	29.5%	26.5%	26.3%	
	2018 Estimated Some College	24.1%	21.8%	20.9%	
	2018 Estimated Associates Degree Only	8.2%	7.4%	7.3%	
	2018 Estimated Bachelors Degree Only	16.0%	17.8%	19.0%	
	2018 Estimated Graduate Degree	13.6%	18.1%	18.0%	
BUSINESS	2018 Estimated Total Businesses	4,798	9,119	15,566	
	2018 Estimated Total Employees	101,436	170,421	242,692	
	2018 Estimated Employee Population per Business	21.1	18.7	15.6	
Ω	2018 Estimated Residential Population per Business	11.3	18.1	22.5	



6009 Landerhaven Drive, Suite B Mayfield Heights, Ohio 44124 P: 216.514.1400 | www.kowitrealestate.com **Contact Agent:**

Brad Kowit 216.514.1400 x102 bkowit@kowitrealestate.com

LAND FOR SALE OR BUILD-TO-SUIT **AREA MAP**





P: 216.514.1400 | www.kowitrealestate.com

Contact Agent:

Brad Kowit 216.514.1400 x102 bkowit@kowitrealestate.com