

COMMERCIAL PROPERTY REPORT

170 E Falmouth Hwy, East Falmouth, MA 02536



Presented by Christopher Bailey, CCIM REALTOR® | Massachusetts Real Estate License: 9500271



Work: (508) 862-9000 | Fax: (508) 862-9200

Main: cbailey@comrealty.net Office: http://www.comrealty.net

Commercial Realty Advisors, Inc 222 West Main Street

22 West Main Stre Hyannis 02601



170 E Falmouth Hwy, East Falmouth, MA 02536

FOR SALE
• Active: 6/11/2018

List Price
\$499,000
List Date: 6/11/2018
List Price / sq ft: \$207

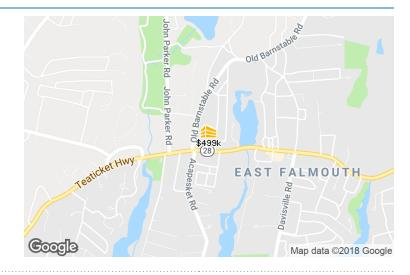
Property Facts	Public Facts	Listing Facts
Property Type	Retail	Office
Property Subtype	Commercial Condominium (not offices)	Office/Professional
Number of Buildings	1	1
Number of Units	1	-
Number of Stories	1 story with basement	1
Building Area (sq ft)	2,415	-
Lot Size	1 acre	-
Lot Dimensions	1.00 AC	-
Year Built	1983	1983
Roofing	Asphalt	Asphalt
Heating	Forced air unit	Forced Hot Air
Cooling	Yes	Central Air
Basement	Unfinished Basement	None-Basement
Foundation	-	Other
Construction	Frame	-
Exterior Walls	Wood Siding	Other-See Remarks, Sheet Rock

This report contains data and information that is publicly available and/or licensed from third parties and is provided to you on an "as is" and "as available" basis. The information is not verified or guaranteed. Neither this report nor the estimated value of a property is an appraisal of the property. Any valuation shown in this report has been generated by use of proprietary computer software that assembles publicly available property records and certain proprietary data to arrive at an approximate estimate of a property's value. Some portions of this report may have been provided by an RPR user; RPR is not responsible for any content provided by its users. RPR and its information providers shall not be liable for any claim or loss resulting from the content of, or errors or omissions in, information contained in this report.



Property Report





Tenant Data - Total Tenants Found: 3

Tenant / Contact	Suite/ Unit	Move-in Date	Type of Business	Business Start Date
MILLPOND DENTAL ASSOCIATES LLC SHAIKH, SURAIYA,MANAGER	-	_	Dental Practice	10/6/2011
NAGY STEVEN NAGY, STEVEN	-	_	Doctors & Medical Services	-
RUSSO PETER JAMES DMD RUSSO, PETER JAMES, DMD	_	_	Dental Practice	-



Extended Property Facts

Structure Details

Roofing	Asphalt
Number of Levels	1
Basement Features	None-Basement
Foundation Features	Other

Interior Features

Interior Features		Interior Details	
Basement	None-Basement	Heating Fuel Type	Oil
Cooling	Central Air	Lower/Basement	2385 sq ft
Floor	Carpet	Lower/Basement Unfinished	400 sq ft
Heating	Forced Hot Air	Gross Area	5057 sq ft
Water	Town Water		

Exterior Features

Exterior Feature	S	Exterior Details	
General	Handicap Accessible	Lot Size - Square Feet	43560 sq ft
Roof	Asphalt	Lot Size - Acres	1.000 ac
		Roof Type	GABLE OR HIP

Location Details

Directions to Property	From MA 28 North take third exit at traffic circle. Building on Right.
Zoning	Business 2
School District	Falmouth

Other Details

Effective Year Built	1995
Building Condition	Average

Falmouth

Schools (from Listing Data)

School District

(based on location)

Elementary School	Teaticket Elementary School
Middle School	Morse Pond School
High School	Falmouth High School
School District	Falmouth Public Schools



Listing Facts and Details

Listing Details
Listing ID: 21804278
Original List Date: 6/11/2018
Listing Source: Cape Cod & Islands MLS
Original List Price: \$499,000
Details:
Medical Office Condo in East Falmouth MA. Well Maintained. Investment property. Financial information available from Agent
Legal:
CITY/MUNI/TWP:FALMOUTH

Price Change History

Change Date	Description	New List Price	% Change
8/23/2018	Active	\$499,000	-
7/18/2018	Pending	\$499,000	-
6/12/2018	_	\$499,000	_

Public Facts

Owner Information

Owner Name	Oshi Realty Inc
Mailing Address	62 Hawthom Dr Edison NJ 08820
Vesting	Company/Corporation

Legal Description

APN: Tax ID: Zoning: Census Tract: Abbreviated Description: City/Municipality/Towr FALM 33 S:11 P:007 L:001U – BU 250010146.001020 CITY/MUNI/TWP:FALMOUTH East Falmouth, MA 025	
---	--

Assessed Values

Date	Improv ements	Land	Total	Тах	
2018	\$332,100	-	\$332,100	\$2,856	
2017	\$332,000	_	\$332,000	\$2,832	
2016	\$311,500	_	\$311,500	\$2,607	
2015	\$311,500	_	\$311,500	\$2,551	
2014	\$319,700	_	\$319,700	\$2,606	
2013	\$283,000	_	\$283,000	\$2,275	
2012	\$286,600	_	\$286,600	\$2,230	
2011	\$306,400	_	\$306,400	\$2,206	
2009	\$359,800	_	\$359,800	_	



Deed Records

Recording Date	7/30/2015	
Document Type	Quit Claim Deed	
Sales Price	\$405,000	
Sales Price Code	Full amount stated on Document	
Buyer Name	OSHI REALTY INC	
Buyer ID	Company	
Seller Name	PETER A FRIZZELL	
Seller ID	Individual(s)	
Document #	36440	
Total Transfer Tax	\$26	
Book #	29045	
Page #	117	



Maps



Legend: 😂 Subject Property



Legend: 😂 Subject Property



Legend: 🚵 Subject Property





Property Photos





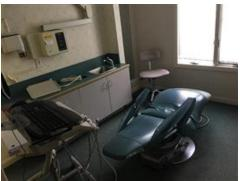


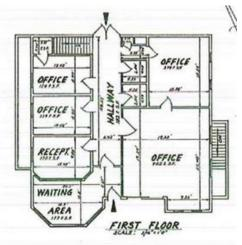


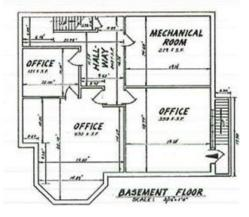
Property Report

170 E Falmouth Hwy, East Falmouth, MA 02536













Traffic Counts

Prince Henry	pond	Ave
II Pond Dental s499k	E Falmouth Public Library	Vidal Ave
ry (28) St Anthony's (A) Catholic Church	Lorraine Rd	Lorraine Rd
Coogle Daily Traffic Counts: 🔺 Up 6,000 / day 🔺 6,001 –	Pan Poor	Map data ©2018 Google Terms of Use 0



2016 Est. daily traffic counts

Street: E Falmouth Hwy Cross: Davisville Rd Cross Dir: E Dist: 0.07 miles

Historical	counts
11131011041	counts

Year		Count	Туре
1998		19,258	AADT
1997		21,041	AADT
1996		16,127	AADT
1996	^	16,127	AADT



traffic counts

Street: E Falmouth Hwy Cross: Davisville Rd Cross Dir: E Dist: 0.07 miles

Historical counts

Year		Count	Туре
1998		19,258	AADT
1997		21,041	AADT
1996		16,127	AADT

NOTE: Daily Traffic Counts are a mixture of actual and Estimates (*)





170 East Falmouth Highway East Falmouth, MA Financials

170 East Falmouth Hwy, E. Falr	Notes	
Tenant Business	Dental Practice	
Lease expiration	10/31/20	
Sq Footage	2,554	
Real Estate Taxes	3,000	Annual, Reimbursed by tenant
Condo Maintenance	8,292	Annual, Half reimbursed by tenant
Unit Insurance	800	Annual, Paid by Condo Association
Current Monthly Rent	3,415	Monthly
Current Annual Rent	40,985	Annual
Lessors Expense	4,146	50% of Condo Fee
Net Operating Income	36,839	
Property Price	499,000	
Cap Rate	7.38%	