260 Edmund Avenue, Saint Paul, MN 55103





### **FOR SALE OR LEASE**

#### **AVAILABILITY**

For Sale \$5,300,000 For Lease Negotiable

## PROPERTY DESCRIPTION

Historic school available for lease or sale. Located in the Frogtown neighborhood, 4 minutes northwest of Downtown St. Paul. Multi-gabled roof. Classic masonry with arched windows and muntins.

#### **PROPERTY STATS**

- 45,000 SF (estimated)
- 3 floors
- 14 classrooms
- Gym / cafeteria
- Kitchen
- Library
- Offices
- Breakout rooms
- Computer lab
- Outdoor play area w/equipment
- Elevator
- Fire sprinkler
- ADA restrooms
- Property is currently tax exempt
- Move in ready for educational use

#### **LOCATION**

- Located in the heart of St. Paul
- Neighborhood setting
- Easy access to University Ave and light rail (3 blocks)
- 2 blocks from Rice Street
- Within 1 block of Frogtown Community Center



260 Edmund Avenue, Saint Paul, MN 55103

### **PHOTOS**
















260 Edmund Avenue, Saint Paul, MN 55103

### **PHOTOS**



**Art Room** 



**ADA Bathroom** 



**Gymnasium** 



Gymnasium



Library



**Hallway Mural** 




260 Edmund Avenue, Saint Paul, MN 55103

### **PHOTOS**







**Nurse's Office** 

**Break Out Room** 

**Computer Lab** 





**Playground** 

Playground





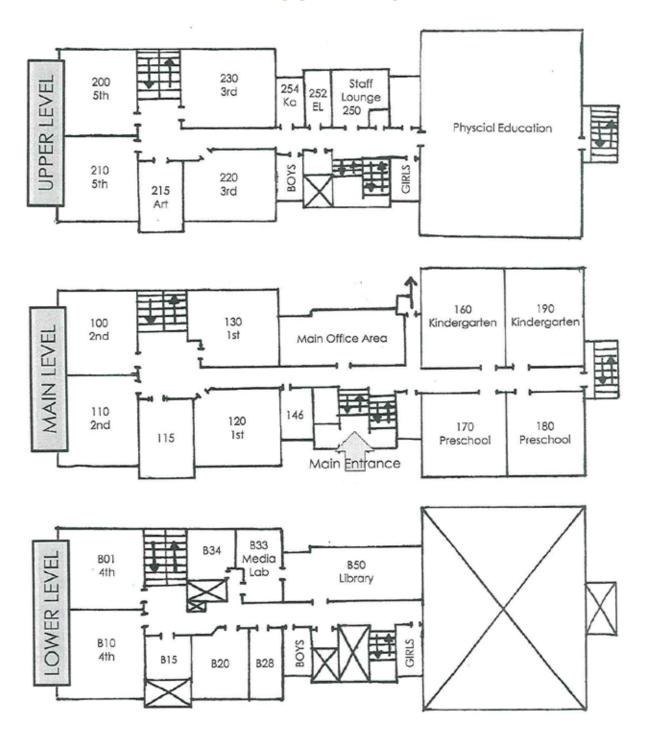
Playground

**Back Exterior** 



260 Edmund Avenue, Saint Paul, MN 55103

#### **FLOOR PLANS**





260 Edmund Avenue, Saint Paul, MN 55103

### **PARCEL MAP**



260 Edmund Avenue, Saint Paul, MN 55103

### **DEMOGRAPHICS**

POPULATION	1 MILE	3 MILES	5 MILES
Total Population	13,403	102,127	245,828
Male	6,677	50,128	120,130
Female	6,726	52,000	125,698
HOUSEHOLDS & INCOME	1 MILE	3 MILES	5 MILES
Average HH income	\$36,405	\$53,274	\$60,076
# of Households*	7,148	49,819	106,716
Housing occupied by 1 Person*	2,462	19,384	37,769
Housing occupied by Family*	4,133	25,459	58,136
*projected 2020 census			

#### **TRAFFIC**

University Avenue (2013)	15,300 vpd	Como Ave (2017)	15,800 vpd
Marion Street (2017)	12,200 vpd	Rice Street (2017)	14,700 vpd

### **AREA MAP**



