SE CORNER OF MANNING AVE & I-94

11530 Hudson Boulevard North



FOR MORE INFORMATION CONTACT:

BRIAN ZELLER 0: 651.556.2222 C: 612.325.3038 bzeller@ccim.net



Executive Summary



SALE PRICE	\$7.50 PSF	
OFFERING SUMMARY Lot Size:	70.0 Acres	
Lot Size.		
Zoning:		
	I-1C Light Industrial	
Traffic Count:		
	81,000	

BRIAN ZELLER 0: 651.430.2233 C: 612.325.3038 bzeller@ccim.net




No warranty or representation, express or implied, is made to the accuracy or completeness of the information contained herein and same is submitted subject to errors, omissions, change of price, rental, or other conditions, withdrawal without notice and to any special listing conditions imposed by the property owner(s). We make no representations to the as to the condition of the property in question.

Additional Photos





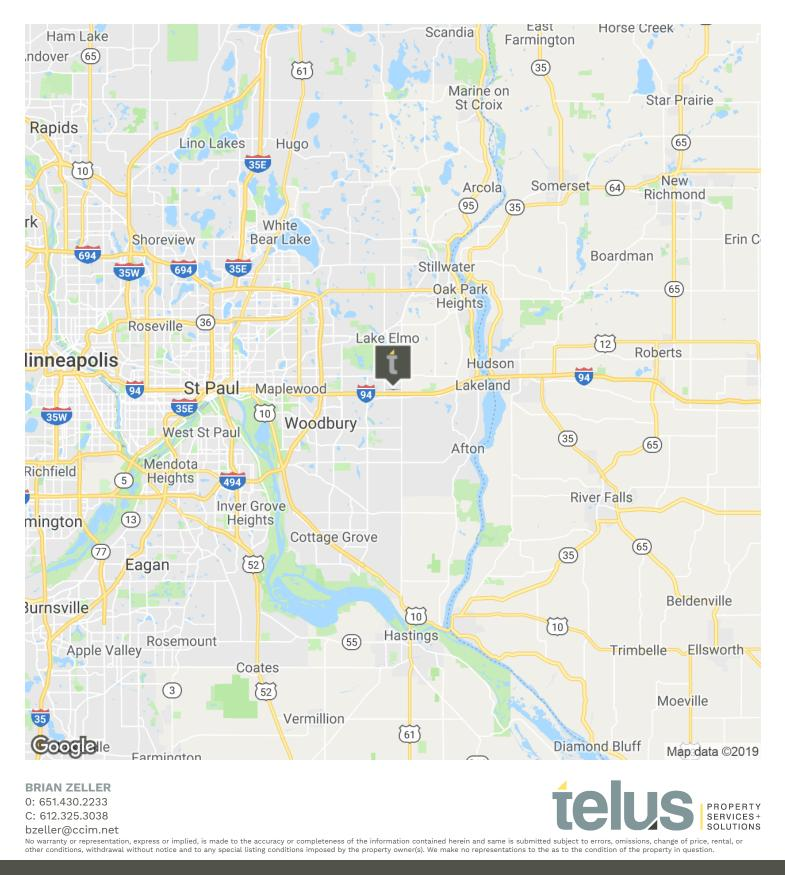


BRIAN ZELLER 0: 651.430.2233 C: 612.325.3038 bzeller@ccim.net

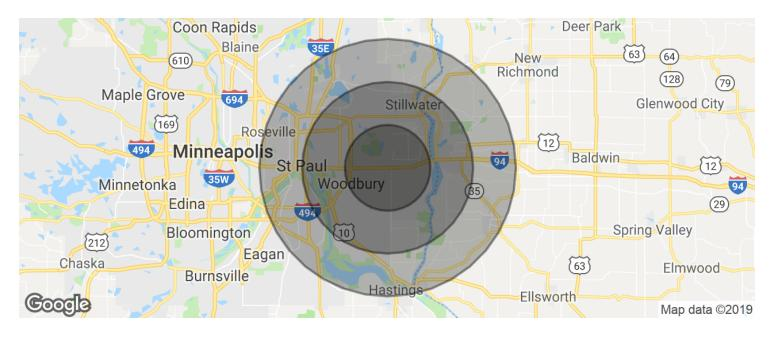


No warranty or representation, express or implied, is made to the accuracy or completeness of the information contained herein and same is submitted subject to errors, omissions, change of price, rental, or other conditions, withdrawal without notice and to any special listing conditions imposed by the property owner(s). We make no representations to the as to the condition of the property in question.

Location Maps



Demographics Map & Report



POPULATION	5 MILES	10 MILES	15 MILES
Total population	49,624	236,733	601,253
Median age	36.3	36.7	36.2
Median age (Male)	35.3	35.9	35.0
Median age (Female)	36.8	37.5	37.2
HOUSEHOLDS & INCOME	5 MILES	10 MILES	15 MILES
Total households	17,211	87,381	226,447
# of persons per HH	2.9	2.7	2.7
Average HH income	\$125,902	\$98,170	\$81,673
Average house value	\$362,834	\$319,928	\$278,950

* Demographic data derived from 2010 US Census

BRIAN ZELLER 0: 651.430.2233 C: 612.325.3038 bzeller@ccim.net

