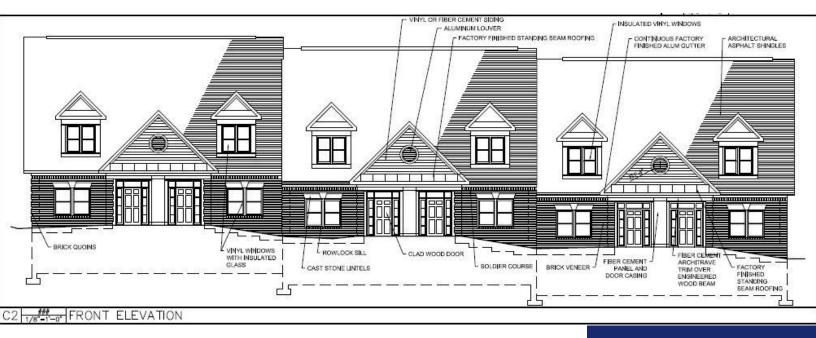


140 Bridges Road, Mauldin, SC 29662



\$495,000

#### Office Condos Available in Carson's Pointe

- Brand NEW, Under Construction Office Condos
- 2 Office Units per parcel (2428sf each side)
- PARKING ALREADY AVAILABLE
- Lots F&G with Basements
- CLOSE Proximity to GSP and Greenville
- Tax Map #0546010102114, 0546010102115

**CONTACT** 


Jason P. Klue - 864.905.8401 jasonklue@spencerhines.com

### WWW.SPENCERHINES.COM

COMMERCIAL REAL ESTATE SALES, LEASING, & INVESTMENTS 245 N. Main Street STE 201, Greenville, SC 29601 - 864.991.8077

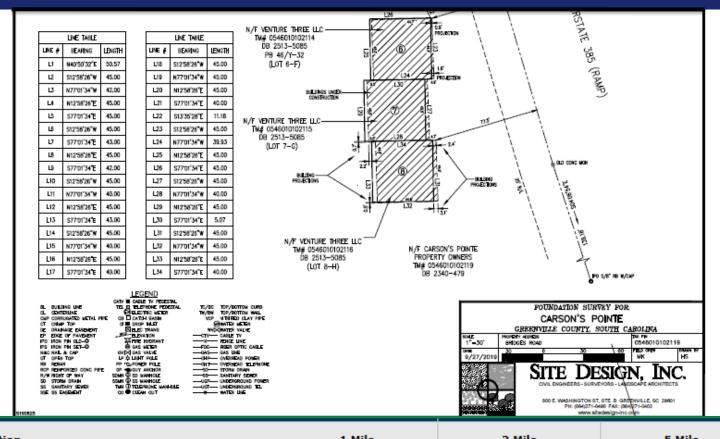
No warranty or representation, expressed or implied, is made to the accuracy of the information contained herein, and the same is submitted subject to errors, omissions, change of price, rental or other conditions, imposed by the principles.







140 Bridges Road, Mauldin, SC 29662



Population	1 Mile	3 Mile	5 Mile
2019 Total Population:	4,410	58,575	124,901
2024 Population:	4,684	63,033	134,843
Pop Growth 2019-2024:	6.21%	7.61%	7.96%
Average Age:	39.50	38.80	38.50
Households			
2019 Total Households:	1,834	23,076	49,487
HH Growth 2019-2024:	6.00%	7.65%	7.93%
Median Household Inc:	\$61,840	\$73,587	\$72,624
Avg Household Size:	2.40	2.50	2.50
2019 Avg HH Vehicles:	2.00	2.00	2.00
Housing			
Median Home Value:	\$151,453	\$190,640	\$205,355
Median Year Built:	1988	1995	1995



140 Bridges Road, Mauldin, SC 29662





### Floor Detail

Basement Level 914sf 1<sup>st</sup> Floor 914sf 2<sup>nd</sup> Floor 600sf

#### Lot Detail

Existing POA 45'X 45' Lot Dimension +/- .05 Acres

Utilities: Electric, Water, Sewer

Zoning: POD



140 Bridges Road, Mauldin, SC 29662

