


Exclusive FOR SALE or FOR RENT in a Prime Bay Ridge, Brooklyn Location.

Professional Office Building (Currently used as a Church and school)

Address: 259 Bay Ridge Ave, Brooklyn, NY, 11220 (Block# 5862....Lot# 60)

(off 3rd Ave. Bay Ridge Ave is also known as 69 Street)



BUILDING VIDEO: https://youtu.be/nWhXryDotXc (← double click link)

Description: 3 story 13,600 SF Professional Building w/a school and church as tenants situated on a 50 x 100 Lot. Building has an elevator to every floor, which makes it easy to utilize. Ideal for a school, medical, community or religious purpose, health club, retail use, residential conversion & more.

This Building makes a GREAT "High Income Investment Property"

LEASE: \$325,000 PER YEAR (only \$25 per SF Triple Net – below market asking rent) or

FOR SALE: \$5,500,000 \$4,900,000

* **Stories:** 3 plus a legal utilized basement for a total of 4 rentable floors with an elevator to each floor.

::LAYOUT::

* **Basement:** 4,200 Sq.Ft.

* **1st Floor:** 4,200 Sq.Ft. Sq.Ft.

* **2nd Floor:** 4,200 Sq.Ft.

* **3rd Floor:** 1,000 Sq.Ft walk-up attic

* **Building SF:** 13,600 Sq.Ft.

FOR SALE OR FOR RENT FEMALES VICTOR WEINBERGER OF NICK PSOMOPOULOS

/ictor@VictorWeinberger.com e-mail nPsomopoulos@yahoo.com

917-806-7040 CELL 917-882-3230 718-533-4136 OFFICE 718-533-4107

PROPERTY INFORMATION

Address

Primary address	259 Bay Ridge Ave
Alternate address(es)	257-261 Bay Ridge Ave
Zip code	11220
Neighborhood	Bay Ridge
Borough	Brooklyn
Block & lot	05862-0060



Property Taxes

Tax class	4
Current tax bill	\$435

Lot

Lot sqft	5,000
Lot dimensions	50 ft x 100 ft
Ground elevation	74 ft
Corner lot	No

Zoning

Zoning districts	R5B, C1-4, BR
Zoning map	228

Building

Building class	Lodge Room (P2)
Building sqft	12,600
Building dimensions	50 ft x 84 ft
Buildings on lot	1
Stories	3
Roof height	39 ft
Year built	1931

Use	
Commercial units	1
Other sqft	12,600

Floor Area Ratio (FAR)

Residential FAR	1.35
Facility FAR	2
FAR as built	2.52
Allowed usable floor area	6,750
Usable floor area as built	12,600
Temproclaton	15/ 1

at Bay Ridge Av 0.18 miles at 77th St 0.43 miles at 57th St 0.43 miles at 8th Av 0.85 miles

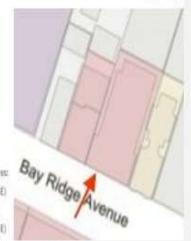
at S3rd St 0.89 miles

30H96L1

P.S. 102 the Baydew (0K,02,02,03,04,65,5E)

J.H.S. 259 William Mckinley (06,07,09,5E)

Fort Hamilton High School (09,10,11,12,5E)





/ictor@VictorWeinberger.com e-mail nPsomopoulos@yahoo.com

917-806-7040 CELL 917-882-3230 718-533-4136 OFFICE 718-533-4107

TAX MAP

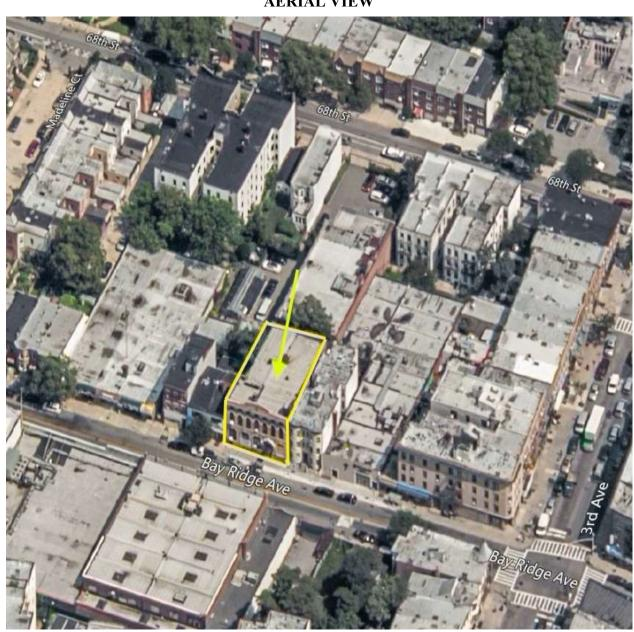


BUILDING OUTLINE (50 feet x 84 feet)






AERIAL VIEW



FOR SALE OR FOR RENT PROMISERS OF NICK PSOMOPOULOS Victor@VictorWeinberger.com e-mail nPsomopoulos@yahoo.com

917-806-7040 CELL 917-882-3230 718-533-4136 OFFICE 718-533-4107





EXTERIOR SIDE VIEW





FOR SALE OR FOR RENT PROMOPOULOS VICTOR WEINBERGER OF NICK PSOMOPOULOS

/ictor@VictorWeinberger.com e-mail nPsomopoulos@yahoo.com

917-806-7040 CELL 917-882-3230 718-533-4136 OFFICE 718-533-4107

GYMNASIUM/AUDITORIUM





FOR SALE OR FOR RENT REMAINS TO SERVICE TO S

/ictor@VictorWeinberger.com e-mail nPsomopoulos@yahoo.com

917-806-7040 CELL 917-882-3230 718-533-4136 OFFICE 718-533-4107

INTERIOR

















FOR SALE OR FOR RENT REMAINS TO SERVICE TO SERVICE TO SERVICE OF NICK PSOMOPOULOS

Victor@VictorWeinberger.com e-mail nPsomopoulos@yahoo.com

917-806-7040 CELL 917-882-3230 718-533-4136 OFFICE 718-533-4107

INTERIOR


















FOR SALE OR FOR RENT FEATURE VICTOR WEINBERGER OF NICK PSOMOPOULOS

Victor@VictorWeinberger.com e-mail nPsomopoulos@yahoo.com

917-806-7040 CELL 917-882-3230 718-533-4136 OFFICE 718-533-4107

ROOF



BOILER



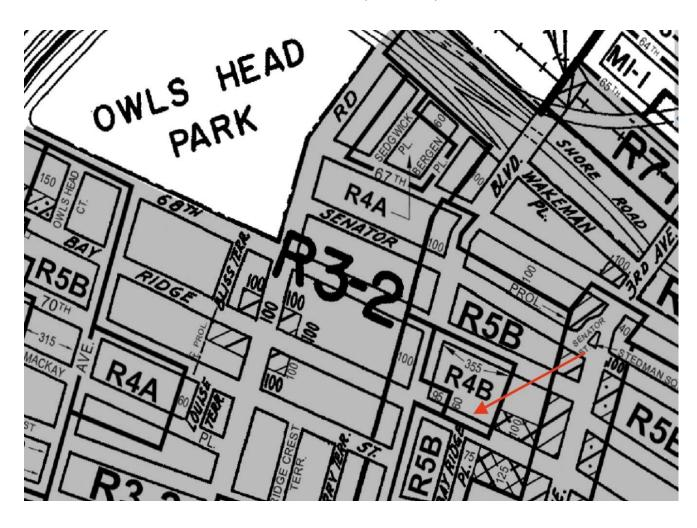
ELECTRIC





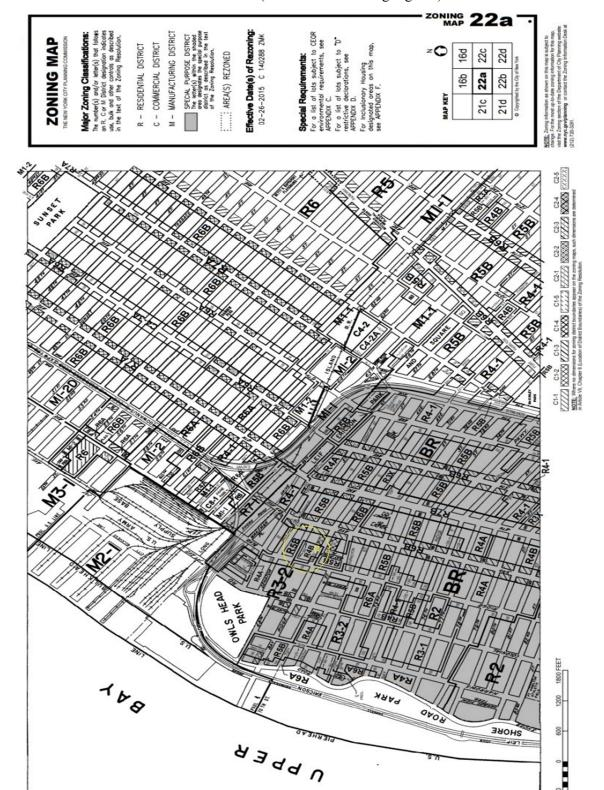


ZONING MAP (Zoomed-in)





ZONING MAP (Zoomed Out and Highlighted)



LAND LEGAL DESCRIPTION

PARCEL A - BLOCK 5862, LOT 60

ALL that certain plot, piece or parcel of land, with the buildings and improvements thereon erected, situate, lying and being in the Borough of Brooklyn, County of Kings, City and State of New York, bounded and described as follows:

BEGINNING at a point on the northerly side of Bay Ridge Avenue, distant 182 feet 5 inches westerly from the corner formed by the intersection of the northerly side of Bay Ridge Avenue with the westerly side of Third Avenue;

RUNNING THENCE northerly at right angles to Bay Ridge Avenue, 100 feet;

THENCE westerly parallel with Bay Ridge Avenue, 50 feet;

THENCE southerly at right angles to Bay Ridge Avenue, 100 feet to the northerly side of Bay Ridge Avenue;

THENCE easterly along the northerly side of Bay Ridge Avenue, 50 feet to the point or place of BEGINNING.



AREA MAP (1 block to the subway on 4th Ave)

