

LAND PROPERTY IN BATON ROUGE,

11565 HONORE LN · BATON ROUGE, LA 70809

Highlights

Purchase Price: \$1,465,000

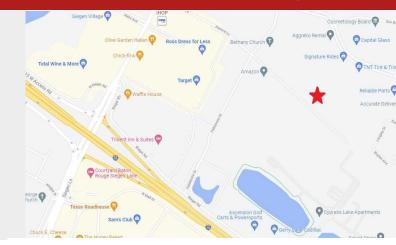
Lease Rate: \$9033.25/Monthly

Lot Size: 4.977 Acres

Parish: EBR

Purchase Price: \$0

Zoning: M-1



DAVID VERCHER, CCIM Director (225) 405-3257 yourccim@kw.com Louisiana

Property Description

Commercial lot totaling 4.977 acres available for sale or lease. Lot dimensions are 296x717. Current zoning is M-1. Asking rate is for unimproved lot. Lot can be stabilized at Tenants expense or Landlord may stabilize for increased lease rate. Lot is located adjacent to Amazon and Bethany Church. Contact broker for additional details.



DEMOGRAPHICS

11565 HONORE LN

Hispanic

Multi-Racial

N/A

N/A

3,759

4,162

7,687

8,524

Renter Occupied

Vacant

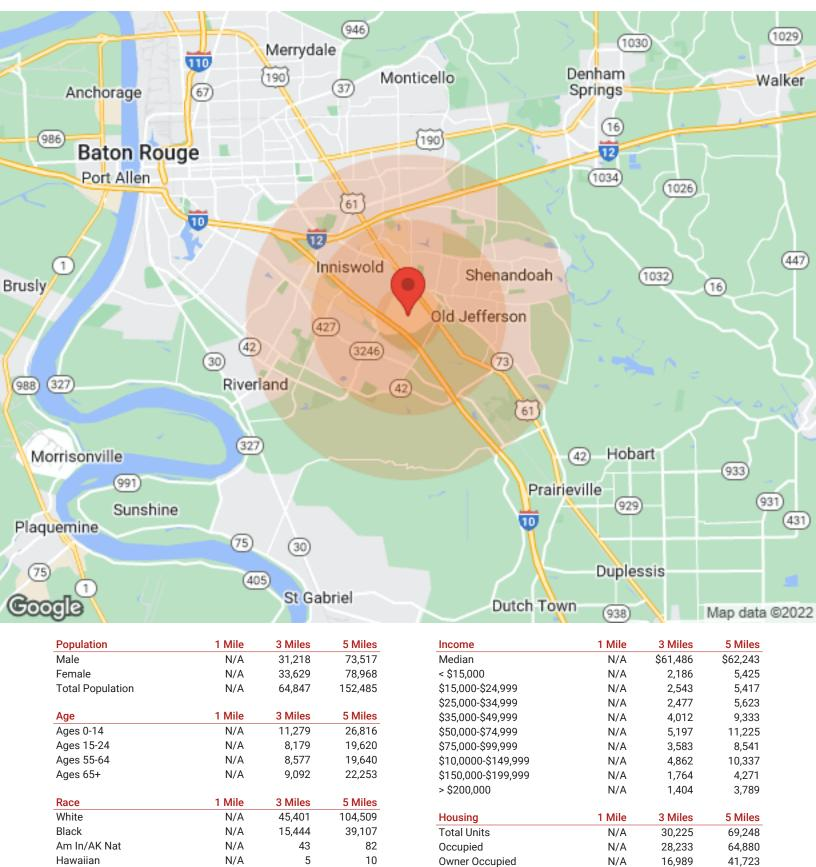
N/A

N/A

11,244

1,992





23,157

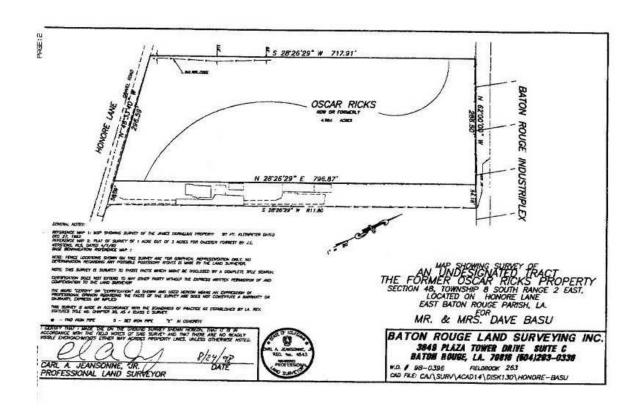
4,368

LAND FOR SALE OR LEASE

11565 HONORE LN

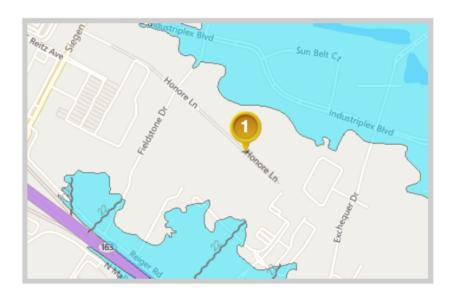








Louisiana Flood Map 11565 Honore Ln Baton Rouge LA 70809



Visible Lavers

Effective FIRM	
Bing Roads	

Point Coordinates

Point #	Lat., Long.		
1	30.3833, -91.0543		

Flood information in this table is from the: Effective FIRM

Point	Panel ID	Flood Zone	BFE	Ground Elevation	LOMR
1	22033C0270E 5/2/2008	X-AREA WITH REDUCED FLOOD RISK DUE TO LEVEE	out	33.6	N/A

^{1.} Ground Elevation is provided by USGS's elevation web service which provides the best available data for the specified point. If unable to find elevation at the specified point, the service returns an extremely large, negative value (-1.79769313486231E+308).

Floodplain data that is shown on this map is the same data that your flood plain administrator uses. This web product is not considered an official FEMA Digital Flood Insurance Rate Map (DFIRM). It is provided for information purposes only, and it is not intended for insurance rating purposes. Please contact your local floodplain administrator for more information or to view an official copy of the FIRM or DFIRM.