
INTERSTATE 12 FRONTAGE / VISIBILITY

HAMMOND, LA 70403

4.18 ACRES



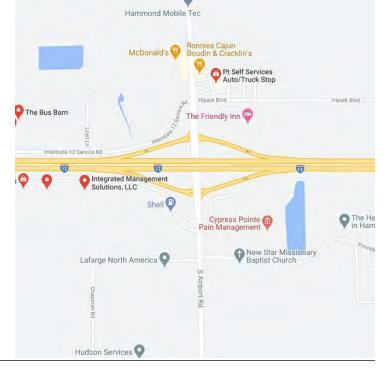


OFFERING SUMMARY

Sale Price:	\$2,300,000
Lot Size:	4.18 Acres

PROPERTY HIGHLIGHTS

- Prime Site with Interstate 12 Visibility. All utilities available on-site, 100% out of the flood zone.
- New ALTA Survey Completed September 2020. See attached.
- Near the Hammond Regional Commerce Center & Chappapeela Sports Park. Neighboring businesses include McDonald's, Waffle House, Popeye's
- Airport Rd Traffic over 10,000 CPD
- I-12 Traffic over 70,000 CPD



SAURAGE ROTENBERG COMMERCIAL REAL ESTATE, LLC

5135 Bluebonnet Boulevard Baton Rouge, LA 70809 225.766.0000 | sauragerotenberg.com

MATTHEW SHIRLEY Associate Broker

(D)225.907.5214 matthew@sr-cre.com



INTERSTATE 12 FRONTAGE / VISIBILITY

HAMMOND, LA 70403

4.18 ACRES



SAURAGE ROTENBERG COMMERCIAL REAL ESTATE, LLC

5135 Bluebonnet Boulevard Baton Rouge, LA 70809 225.766.0000 | sauragerotenberg.com

MATTHEW SHIRLEY Associate Broker (D)225.907.5214 matthew@sr-cre.com

SAURAGE ROTENBERG COMMERCIAL REAL ESTATE

INTERSTATE 12 FRONTAGE / VISIBILITY

HAMMOND, LA 70403

4.18 ACRES



SAURAGE ROTENBERG COMMERCIAL REAL ESTATE, LLC

5135 Bluebonnet Boulevard Baton Rouge, LA 70809 225.766.0000 | sauragerotenberg.com

MATTHEW SHIRLEY Associate Broker (D)225.907.5214 matthew@sr-cre.com



INTERSTATE 12 FRONTAGE / VISIBILITY

HAMMOND, LA 70403

4.18 ACRES



SAURAGE ROTENBERG COMMERCIAL REAL ESTATE, LLC 5135 Bluebonnet Boulevard Baton Rouge, LA 70809 225.766.0000 | sauragerotenberg.com

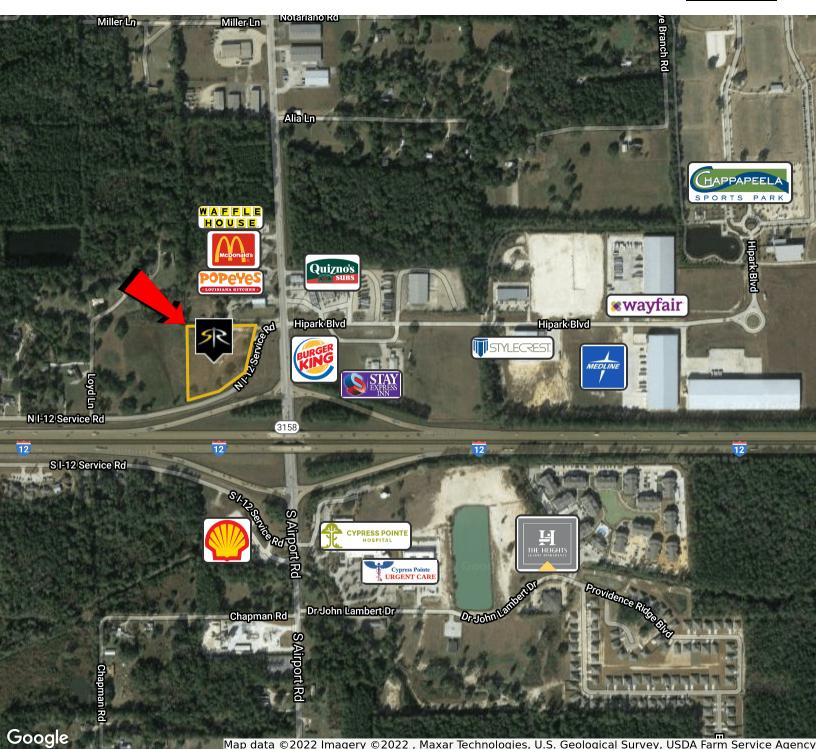
MATTHEW SHIRLEY Associate Broker (D)225.907.5214 matthew@sr-cre.com

INTERSTATE 12 FRONTAGE / VISIBILITY

HAMMOND, LA 70403

4.18 ACRES





Map data ©2022 Imagery ©2022 , Maxar Technologies, U.S. Geological Survey, USDA Farm Service Agency

SAURAGE ROTENBERG COMMERCIAL REAL ESTATE, LLC 5135 Bluebonnet Boulevard

Baton Rouge, LA 70809 225.766.0000 | sauragerotenberg.com

MATTHEW SHIRLEY Associate Broker (D)225.907.5214 matthew@sr-cre.com

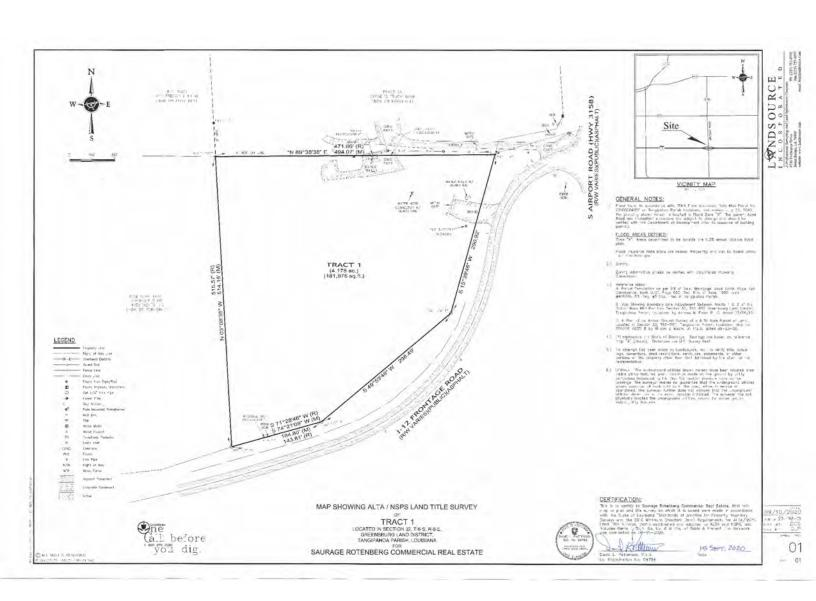
ALTA SURVEY (SIGNED)



INTERSTATE 12 FRONTAGE / VISIBILITY

HAMMOND, LA 70403

4.18 ACRES



SAURAGE ROTENBERG COMMERCIAL REAL ESTATE, LLC

5135 Bluebonnet Boulevard Baton Rouge, LA 70809 225.766.0000 | sauragerotenberg.com

MATTHEW SHIRLEY

Associate Broker (D)225.907.5214 matthew@sr-cre.com

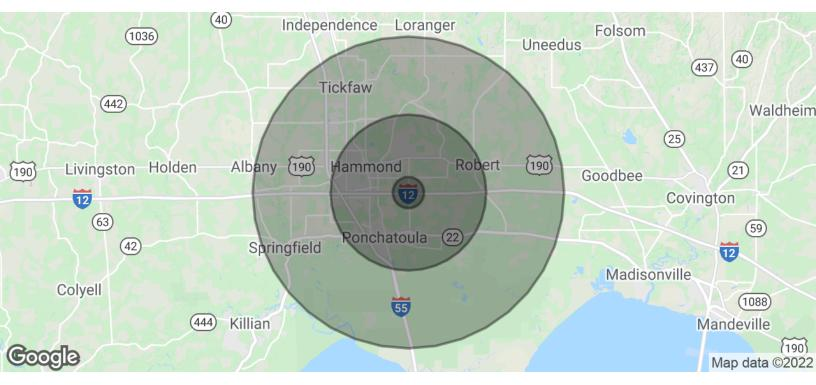
DEMOGRAPHICS

INTERSTATE 12 FRONTAGE / VISIBILITY

HAMMOND, LA 70403

4.18 ACRES





POPULATION	1 MILE	5 MILES	10 MILES
Total Population	3,289	51,111	87,931
Average Age	32.3	33.0	33.4
Average Age (Male)	27.1	31.8	32.3
Average Age (Female)	35.1	33.8	34.2
HOUSEHOLDS & INCOME	1 MILE	5 MILES	10 MILES
Total Households	1,181	19,307	32,852
# Of Persons Per HH	2.8	2.6	2.7

\$43,696

\$165.461

Average House Value

* Demographic data derived from 2010 US Census

SAURAGE ROTENBERG COMMERCIAL REAL ESTATE, LLC

\$54,179

\$177,518

5135 Bluebonnet Boulevard Baton Rouge, LA 70809 225.766.0000 | sauragerotenberg.com

\$55,692

\$167,212

MATTHEW SHIRLEY Associate Broker (D)225.907.5214 matthew@sr-cre.com

Average HH Income