









# A UNIQUE, URBAN-STYLE, PEDESTRIAN-FRIENDLY ENVIRONMENT







#### **PROJECT OVERVIEW**





- Located in one of greater Cincinnati's top regional trade areas
- A premier destination for dining, shopping and entertainment
- Suburban convenience featuring urban amenities
- 95,000 square feet of street level retail and restaurant space, 362 apartments, proposed 150 room hotel and Mercy Health medical office building
- Urbanist design, cohesive streetscape elements and active public open space creates dynamic atmosphere
- Extensive pedestrian infrastructure providing walkability unmatched in suburban greater Cincinnati

- Neighboring uses include Whole Foods, Regal Cinema, Bravo Cucina, Dick's Sporting Goods, Buy Buy Baby, Bed Bath & Beyond, Crunch Fitness, Panera Bread, Firebirds Wood Fired Grill, Life Time Fitness and Pure Barre
- Elevated lifestyle living
- The District is located within 4 miles of: Montgomery (#5 Best Places to Live in the Cincinnati Area), Mason (#18 Best Suburbs to Buy a House in America) and Sixteen Mile Stand (#3 Best Places to Live in the Cincinnati Area), [Source: niche.com]





#### **TRADE AREA OVERVIEW**








#### **Primary Trade Area**

- 3 million square feet of office space
- Nearly 4.3 million square feet of retail space
- Home to Mason High School, largest in Ohio (3,300+ Students) and recently ranked the #3 high school in Cincinnati and #7 in Ohio by Niche
- Fortune 500 Companies and major employers that have located here:
  - Procter & Gamble
- Luxottica

- Macy's
- Cintas

- A II DI C DI C
- Anthem BlueCross BlueShield

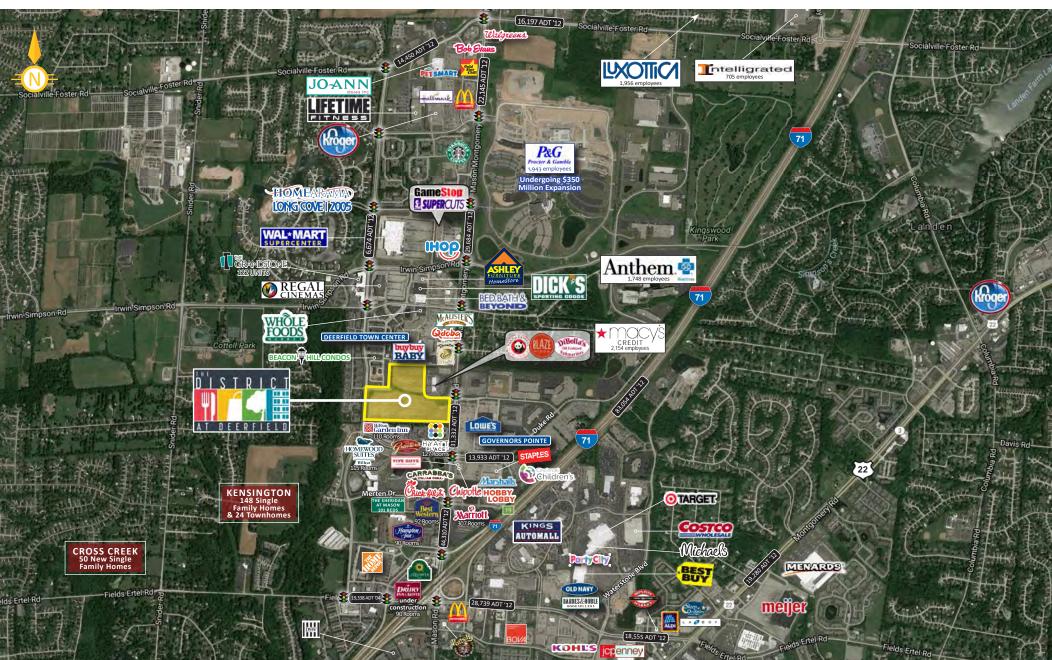
- Procter & Gamble currently undergoing \$350M expansion adding over 1,350 employees
- Warren County, known as Ohio's largest playground, features Kings Island, Western & Southern Open, (ATP world tennis tour), The Beach Water Park and Great Wolf Lodge




## **AERIAL OVERVIEW**





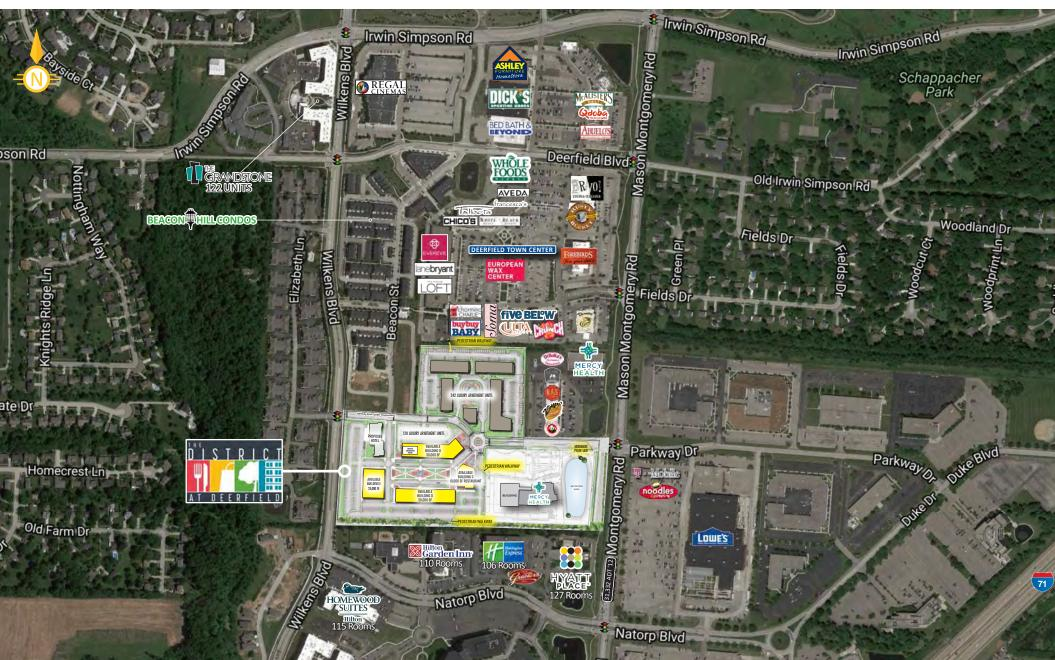




## **AERIAL OVERVIEW**










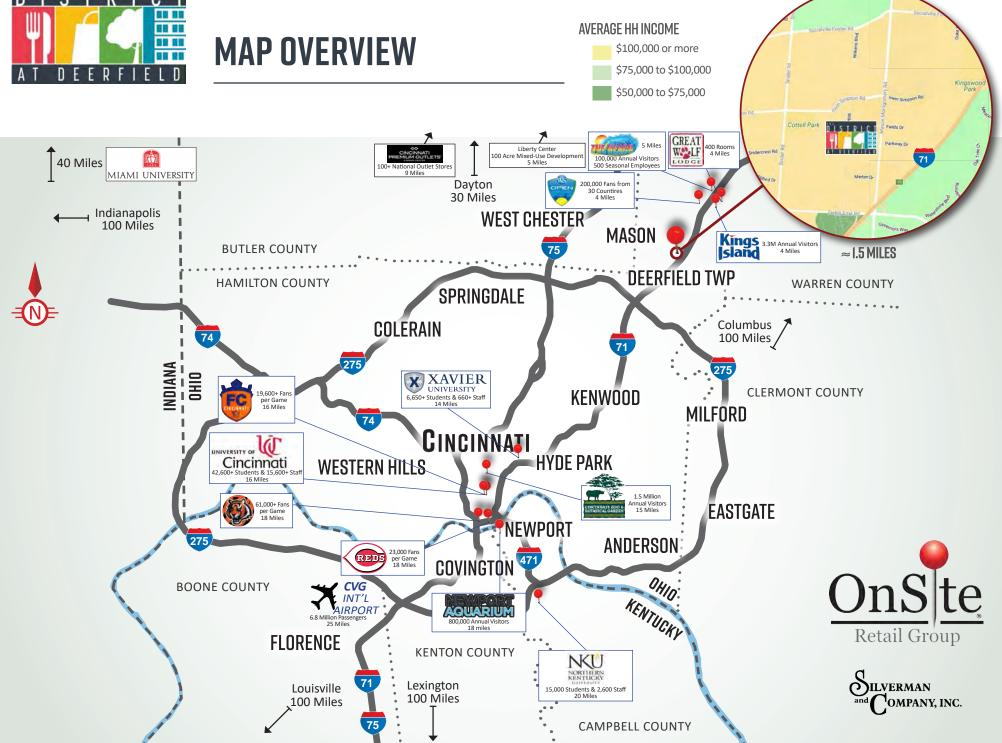
#### **AERIAL OVERVIEW**













# **DEMOGRAPHIC OVERVIEW**





DUSEHOLD INCOME	One Mile	Three Mile	Five Mile
The District			
Estimated Average Household Income (2018)	\$133,235	\$124,679	\$125,527
Kenwood (Montgomery Road & Kenwood Road)	ψ133,233	Ç12-1,073	Ψ123,327
Estimated Average Household Income (2018)	\$91,105	\$107,438	\$101,242
Liberty Township (Liberty Way & Tylers Place Boulevard)	<del>43</del> = ) = 33	Ψ207,100	Ψ=0=)= !=
Estimated Average Household Income (2018)	\$154,015	\$139,358	\$135,267
CATION POPULATION			
The District			
Estimated Population (2018)	6,808	66,435	147,520
Kenwood (Montgomery Road & Kenwood Road)			
Estimated Population (2018)	11,020	67,858	167,621
Liberty Township (Liberty Way & Tylers Place Boulevard)			
Estimated Population (2018)	3,369	58,144	134,542
The District Total Daytime Employees White Collar Workers	16,957 2,808 / 82%	50,773 27,045 / 76%	110,897 57,552 / 74%
Kenwood	2,000 / 62%	27,043 / 76%	37,332 / 74%
Total Daytime Employees	16,831	49,996	143,572
White Collar Workers	4,512 / 70%	25,189 / 72%	60,866 / 69%
Liberty Township	4,312 / 7070	23,103 / 12/0	00,000 / 00/0
Total Daytime Employees	8,324	21,843	57,999
White Collar Workers	1,201 / 78%	22,300 / 75%	53,165 / 76%
OLLEGE EDUCATED			
CLLEGE EDUCATED  The District			
The District	4.050 / 000/	44,000 /000/	24.522.424
The District College Educated*	1,360 / 33%	14,388 / 32%	31,582 / 31%
The District College Educated* Kenwood			
The District College Educated* Kenwood College Educated*	1,360 / 33% 2,164 / 27%	14,388 / 32% 13,830 / 28%	31,582 / 31% 31,994 / 27%
The District College Educated* Kenwood			

<sup>\*</sup> Adult population age 25 years or over



#### **CONTACT**

#### Joshua M. Rothstein

josh@onsiteretailgroup.com 513.268.4453

#### **Jeffrey J. Smith**

jeff@onsiteretailgroup.com 513.924.5262







