

Victor Weinberger 917-806-7040 (cell) or 866-308-6699 (Toll Free Office)
Website: www.VictorWeinberger.com E-Mail: Victor@VictorWeinberger.com

For Sale: Builder or User opportunity (currently Auto repair) 104-65 Atlantic Ave, Richmond Hill, NY., 11418 (Corner 107 St-Btw Lefferts & Woodhaven Blvd)

\$899,000

* Lot size: 25 x 84.75

* Building size: 25 x 84 (2,100 Sq.Ft.)


* Zoning: R6A and C2-3 (F.A.R. = 3.0 to 3.6).

* Can Built as of right minimum 6,300 Sq.Ft. (Residential - Mixed used and/or community facility)

* Current use: Auto parts in front and Auto repair in the rear.

* Libor MLS# 3083287

Property Video: https://youtu.be/r8kQ6-cT178 (click on the link)



The asking price for the property was based on the information given to us by the owner(s) of the property and obtained from sources we deem reliable. Because Re/Max Team cannot guarantee this information, we suggest that the purchaser(s) do their own independent study pertaining to size, zoning analysis, as well as, the proper buildable square footage allowed on these properties.



104-65 Atlantic Ave Property Overview

Address	
Primary address	10465 Atlantic Ave
Zip code	11418
Neighborhood	Richmond Hill
Borough	Queens
Block & lot	09313-0033
Property Taxes	
Tax class	\$21.177
	\$21,177
Tax class Current tax bill Lot	
Tax class Current tax bill Lot Lot sqft	2,100
Tax class Current tax bill Lot	

R6A, C2-3

18a

Zoning districts

Zoning map

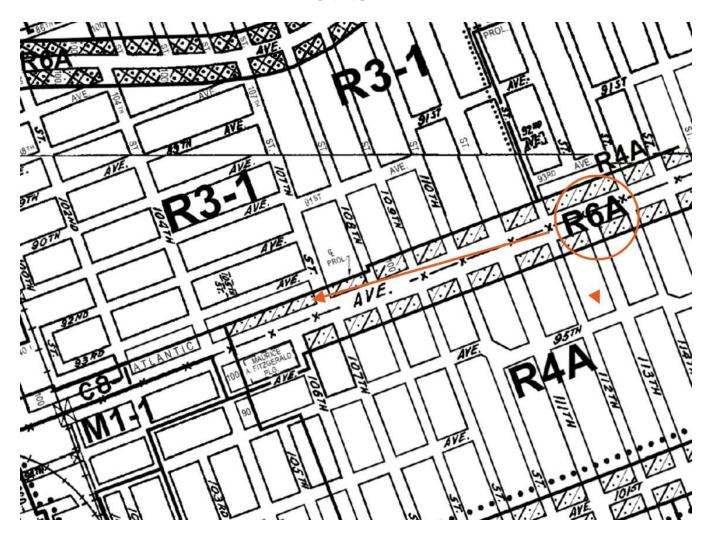
Building sqft	One Story Retail Building (K1) 2,10					
Building dimensions	25 ft x 84 ft					
Buildings on lot	1					
Stories	1					
Roof height	12 ft					
Year built	1930					
Style	SML retail					
Use						
Commercial units	1					
Retail sqft	2,100					
Certificate(s) of occupancy						
Floor Area Ratio (FAR)						
Residential FAR	3					
Facility FAR	3					
FAR as built	1.00					
Allowed usable floor area	6,300					
Usable floor area as built	2,100					
Unused FAR	4,200					







ZONING MAP





NYC Zoning Handbook: Residential Districts: R6

Medium-Density Contextual Residence District

R6A	Lot Area	Lot Width	Rear Yard	Lot Coverage Corner Other Lot	FAR	Base Height	Building Height	# of Stories	DU Factor	Required F Basic	Parking IRHU
	min.	min.	min.	max.	max.	minmax. (w/QGF)	max. (w/QGF)	max. (w/QGF)		min.	
Basic	1,700 sf	18 ft	30 ft	100% 65%	3.00	40-60 (65) ft	70 (75) ft	n/a (7)	680	50% of 25%	25% of
Inclusionary	1,7005	021 1010	3011	100% 65%	3.60	40-65 ft	80 (85) ft	8		DU	IRHU

R6A: General residence district

Maximum FAR: 3.0
Maximum lot coverage:
 Corner lot. 80%
 Interior lot or through-lot. 65%
Maximum front wall setback:
 Wide street: 8 feet
 Narrow street: 15 feet

Minimum lot area per DU: 227 square feet

Maximum DUs per acre: 192

Required parking: One per dwelling unit or 50% of dwelling units if grouped

Quality Housing Program: Mandatory

NYC Zoning Handbook: Commercial Districts: C2

Local Retail and Local Service District

Cl and C2 Overlays										
CI and CL Overlays	C1-1	C2-1	C1-2	C2-2	C1-3	C2-3	C1-4	C2-4	C1-5	C2-5
Commercial FAR within R1 - R5		All districts have a commercial FAR of 1.0								
Commercial FAR within R6 - R10		All districts have a commercial FAR of 2.0								
Depth of Overlay District (in feet)	200 150						10	100		
Required Accessory Parking PRC-B	1 per 1	150 SF	1 per	300 sf	1 per	400 sf	1 per 1	,000 sf	sf None	



AERIAL (East to West View)



EXTERIOR




ROOF






EXTERIOR AERIAL (West to East View)



AERIAL FRONT VIEW



REAR EXTERIOR VIEW

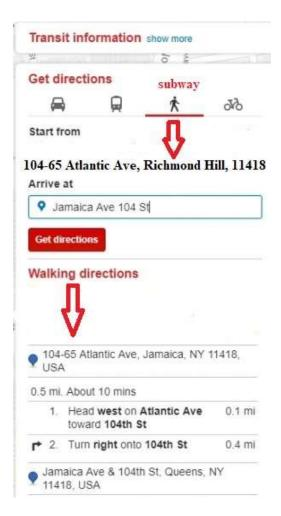




GARAGE INTERIOR

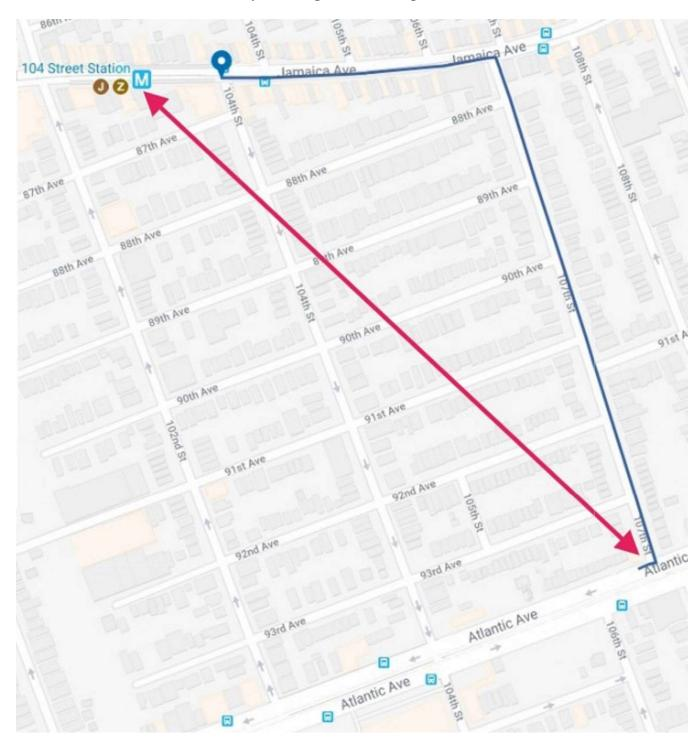


WALK TO TRAIN MAP





Subway Walking Distance Map Zoomed-in





MAP Zoomed-out

