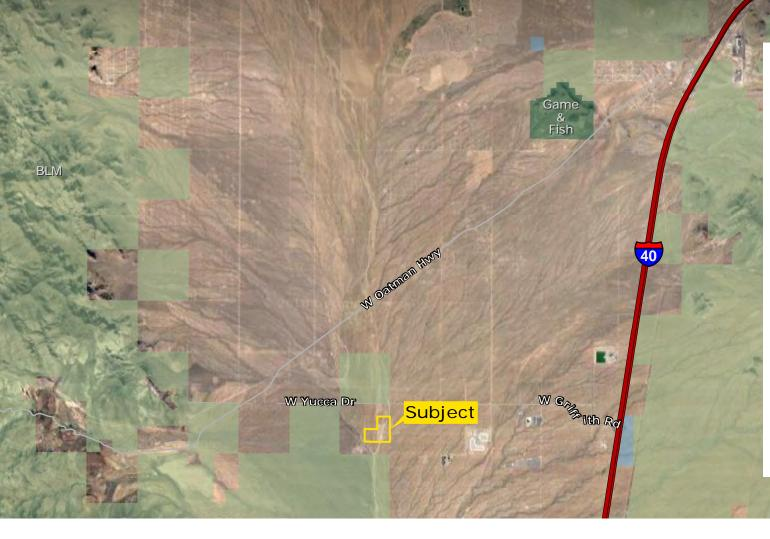
±120 ACRES OF VACANT LAND FOR SALE

S/SWC YUCCA DRIVE & RAMADA ROAD, MOHAVE COUNTY, AZ



State Trust

LOCATION S/SWC Yucca Drive & Ramada Road in Mohave County, Arizona

PRICE \$500,000 (\$4,166 per acre)

SIZE ±120 acres

ZONING M-X Heavy Manufacturing & A-R/36A (Agricultural-Residential/Thirty-Six Acre Minimum Lot Size)

PARCELS 209-33-002 & 209-33-007

TAXES \$324.28 (2017)

COMMENTS

- ± 2 Miles west of $\pm 1,020$ acre Griffith Industrial Park
- Property is located ± 10 miles south of Kingman, AZ
- Full Interchange at I-40 and Yucca Drive
- Property has Mining potential due to property being in the floodplain
- The property contains mineral rights and has gravel deposits to a depth of several hundred feet
- There is an estimated 32 million tons of gravel to a depth of ± 100 feet

Chad T. Russell, P.C. | crussell@landadvisors.com **Capri Barney** | cbarney@landadvisors.com 4900 North Scottsdale Road, Suite 3000, Scottsdale, Arizona 85251 ph. 480.483.8100 | www.landadvisors.com

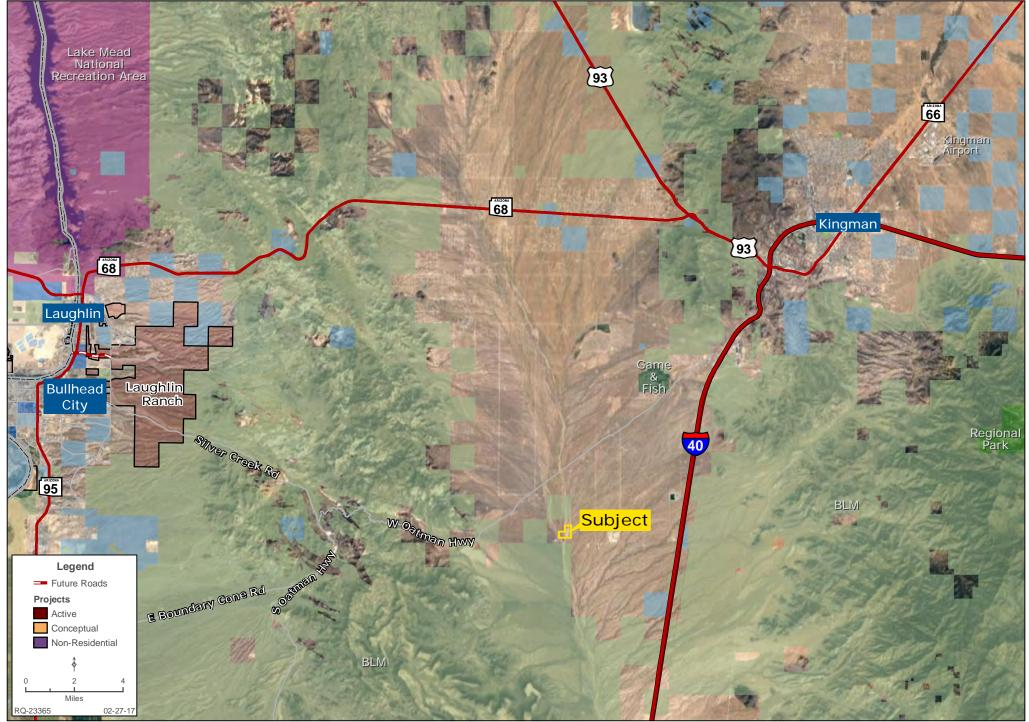
The information contained herein is from sources deemed reliable. We have no reason to doubt its accuracy but do not guarantee it. It is the responsibility of the person reviewing this information to independently verify it. This package is subject to change, prior sale or complete withdrawal. AZMohave192954-2.27.18



REGIONAL MAP

Chad T. Russell, P.C. | Capri Barney | 480.483.8100 | www.landadvisors.com



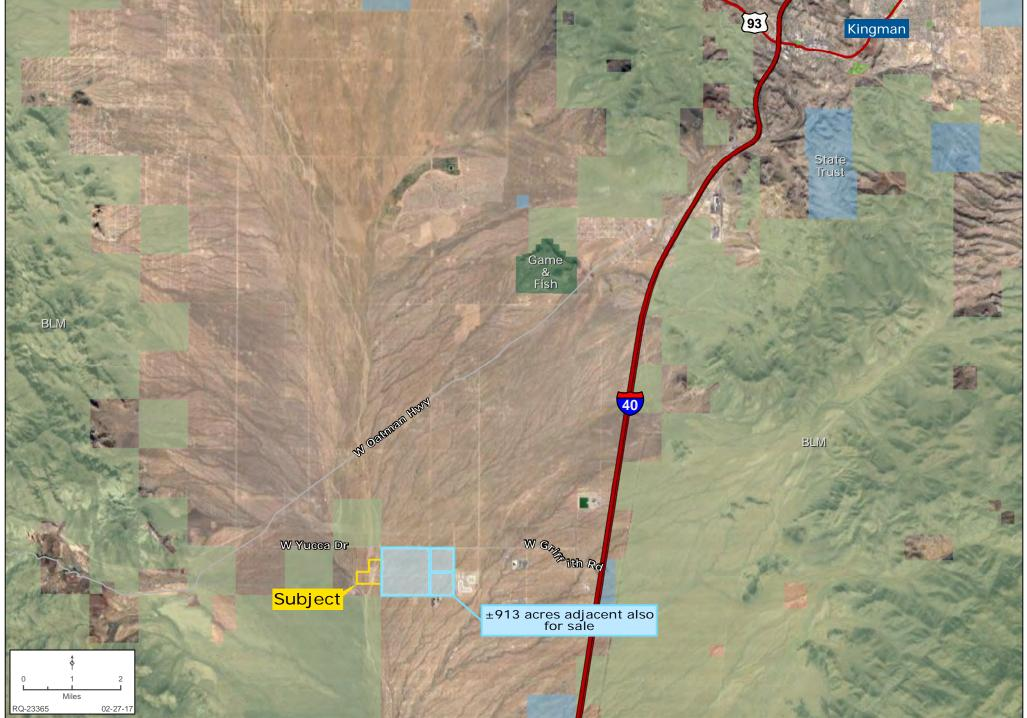


While the Land Advisors @ Organization makes every effort to provide accurate and complete information, there is no warranty, expressed or implied, as to the accuracy, reliability or completeness of furnished data. This information can not be reproduced in part or whole without prior written permission. © 2016 The Land Advisors Organization. All rights reserved.

SURROUNDING AREA MAP

Chad T. Russell, P.C. | Capri Barney | 480.483.8100 | www.landadvisors.com



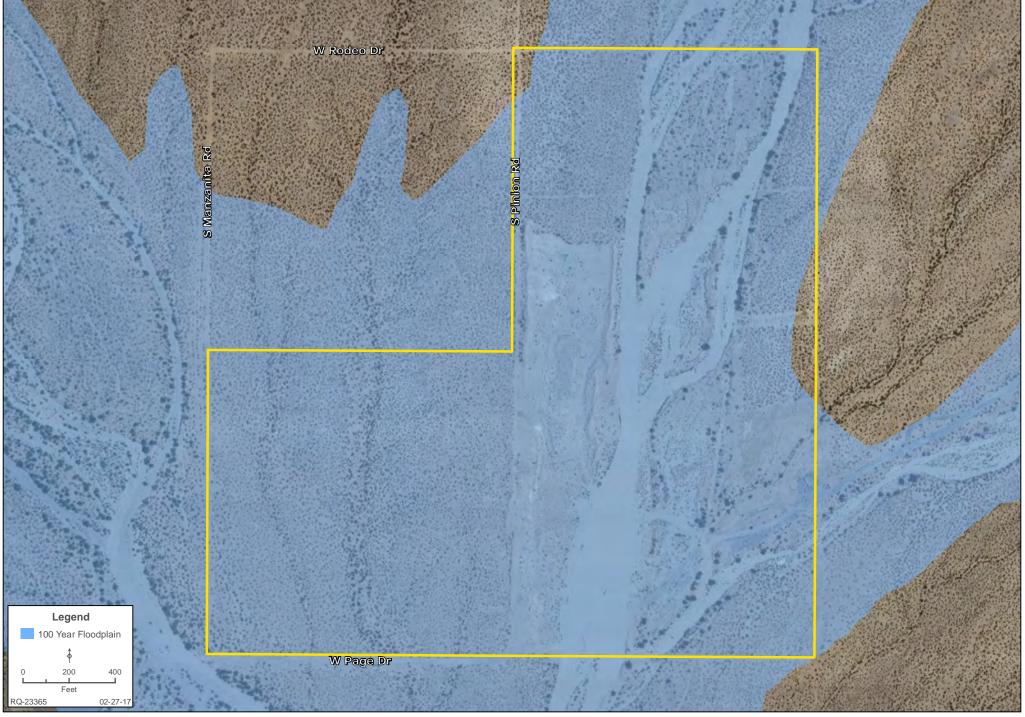


While the Land Advisors® Organization makes every effort to provide accurate and complete information, there is no warranty, expressed or implied, as to the accuracy, reliability or completeness of furnished data. This information can not be reproduced in part or whole without prior written permission. © 2016 The Land Advisors Organization. All rights reserved.

PROPERTY DETAIL MAP

Chad T. Russell, P.C. | Capri Barney | 480.483.8100 | www.landadvisors.com





While the Land Advisors® Organization makes every effort to provide accurate and complete information, there is no warranty, expressed or implied, as to the accuracy, reliability or completeness of furnished data. This information can not be reproduced in part or whole without prior written permission. © 2016 The Land Advisors Organization. All rights reserved.