


Matthew Baylor 210.381.3398 mbaylor@dhrp.us

RANCH MOTEL LAND

3101 Broadway St | San Antonio, TX 78209



LOCATION

Property is located on Broadway Street, one of San Antonio's major thoroughfares with high proximity to prominent turistic spots, universities and retailers. Just North of Mulberry St.

LAND SIZE

Approximately ± 0.57 AC or ± 24,829.2 SF

ZONING

Currently zoned C-2, City of San Antonio

LEASE TERM

10 - 20 years

LEASE RATE

Please contact broker for further information

HIGHLIGHTS

- Great traffic counts (24,260 VPD on Broadway St)
- Easy access to HWY 281 & IH-35
- Close proximity to The Pearl
- Outstanding visibility
- Signage is available
- Exceptional demographics
- Surrounded by multiple points of interest





Matthew Baylor 210.381.3398 mbaylor@dhrp.us

RANCH MOTEL LAND
3101 Broadway St | San Antonio, TX 78209

AERIAL MAP



POINTS OF INTEREST

- AT&T Solutions Center
- Central Market
- Chipotle
- Comerica Bank
- **CVS Pharmacy**
- FedEx
- IHop
- Jim's Restaurant

- The Kiddie Park
- The Pearl
- San Antonio Zoo
- Sprint
- Taco Cabana
- Texaco
- The Doseum
- The University of Incarnate Word

- The Witte Museum
- Tomatillos Mexican Grill
- Trinity University
- Verizon
- Wells Fargo
- Whataburger

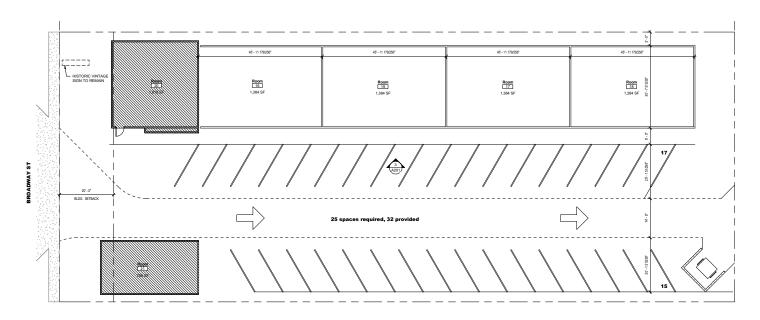


Matthew Baylor 210.381.3398 mbaylor@dhrp.us

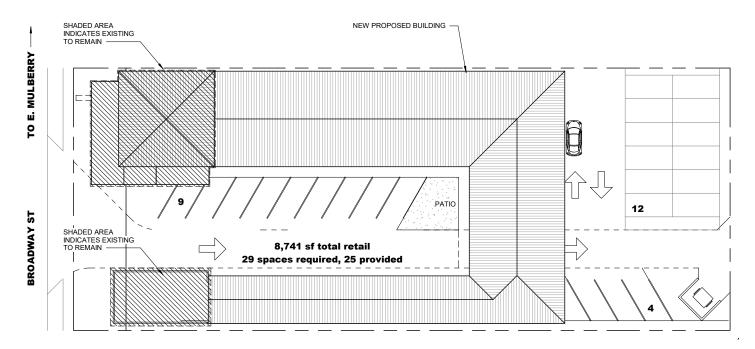
RANCH MOTEL LAND

3101 Broadway St | San Antonio, TX 78209

CONCEPTUAL SITE PLANS



1 FIRST FLOOR PLAN





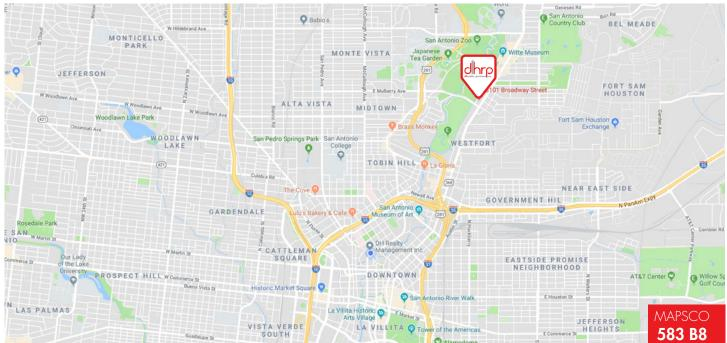
Matthew Baylor 210.381.3398 mbaylor@dhrp.us

RANCH MOTEL LAND

3101 Broadway St | San Antonio, TX 78209

ZONING & LOCATION MAP



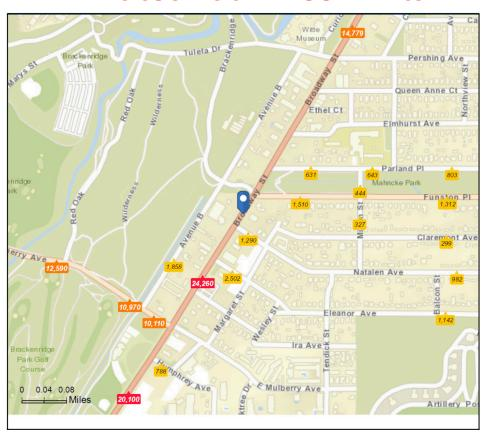




Matthew Baylor 210.381.3398 mbaylor@dhrp.us

RANCH MOTEL LAND 3101 Broadway St | San Antonio, TX 78209

TRAFFIC COUNTS & DEMOGRAPHICS





Average Daily Traffic Volume

A Up to 6,000 vehicles per day ▲6,001 - 15,000 ▲ 15,001 - 30,000 ▲ 30,001 - 50,000 ▲50,001 - 100,000 ▲More than 100,000 per day

Alasto Frantisp	Thomas PI Carnshan ST
Alpino Alpino	Pershing Ave
Discherrodge (2)	S 6 British
	M. broke Park Function Pt.
Trail To	S Claremont Ave Andrews : Notales Ave Victor Cures St
	fra Ave
	and No.5
Eracksersign - Prats Golf	Brackernige Ave before

	1 Mile	3 Mile	5 Mile
Population	10,975	103,935	335,330
Median Age	28.9	36.3	35.8
Avg Household Size	2.2	2.4	2.6
Median Household Income	\$40,976	\$42,783	\$39,241

Source: ESRI, 2018



DISCLOSURE INFORMATION

HAZARDOUS MATERIAL DISCLOSURE

Every purchaser, seller, landlord and/or tenant of any interest in real property ("Property") is notified that prior or current uses of the Property or adjacent properties may have resulted in hazardous or undesirable materials being located on the Property. These materials may not be visible or easily detected. Current or future laws may require removal or clean-up of areas containing these materials. In order to determine if hazardous or undesirable materials are present on the Property, expert inspections are necessary and removal or clean-up of these materials will require the services of experts. Real Estate Agents are not qualified experts.

If you are a seller or landlord, it is your responsibility to ensure that the transaction documents include disclosures and/or disclaimers that are appropriate for the transaction and the Property.

If you are a purchaser or tenant, it is your responsibility to ensure that the transaction documents include provisions to permit consultation with attorneys, environmental consultants and others to make prudent investigations, and further that such inspections are conducted.

ADA DISCLOSURE

In order to ensure that all business establishments are accessible to persons with a variety of disabilities, the Americans with Disabilities Act was enacted under federal law and there are also state and local laws that may require alterations to a Property in order to allow access. Texas has enacted the Architectural Barriers Removal Act to also accommodate persons with disabilities. Real Estate Agents are not qualified to advise you if the Property complies with these laws or what changes may be necessary. You should consult with attorneys, engineers and other experts to determine if the Property is in compliance with these laws.

FLOOD PLAIN INFORMATION DISCLOSURE

It is the sole responsibility of every purchaser, seller, landlord and/or tenant of any interest in Property to independently review the appropriate flood plain designation maps proposed and adopted by federal, state, and local resources including, but not limited to, the Federal Emergency Management Association ("FEMA") and the San Antonio River Authority ("SARA"), in order to determine the potential flood risk of their Property. Real Estate Agents are not qualified to assess and cannot warrant, guarantee, or make any representations about the flood risk of a particular piece of Property. All decisions made or actions taken or not taken by a purchaser, seller, landlord and/or tenant with respect to the flood risk of a particular piece of Property shall be the sole responsibility of such party.



INFORMATION ABOUT BROKERAGE SERVICES

Texas law requires all real estate license holders to give the following information about brokerage services to prospective buyers, tenants, sellers and landlords.

TYPES OF REAL ESTATE LICENSE HOLDERS

- · A BROKER is responsible for all brokerage activities, including acts performed by sales agents sponsored by the broker.
- A SALES AGENT must be sponsored by a broker and works with clients on behalf of the broker.

A BROKER'S MINIMUM DUTIES REQUIRED BY LAW (A client is the person or party that the broker represents):

- Put the interests of the client above all others, including the broker's own interests;
- · Inform the client of any material information about the property or transaction received by the broker;
- Answer the client's questions and present any offer to or counter-offer from the client; and
- Treat all parties to a real estate transaction honestly and fairly.

A LICENSE HOLDER CAN REPRESENT A PARTY IN A REAL ESTATE TRANSACTION:

AS AGENT FOR OWNER (SELLER/LANDLORD): The broker becomes the property owner's agent through an agreement with the owner, usually in a written listing to sell or property management agreement. An owner's agent must perform the broker's mini mum duties above and must inform the owner of any material information about the property or transaction known by the agent, including information disclosed to the agent or sub-agent by the buyer or buyer's agent.

AS AGENT FOR BUYER/TENANT: The broker becomes the buyer/tenant's agent by agreeing to represent the buyer, usually through a written representation agreement. A buyer's agent must perform the broker's minimum duties above and must inform the buyer of any material information about the property or transaction known by the agent, including information disclosed to the agent by tlie seller or seller's agent.

AS AGENT FOR BOTH - INTERMEDIARY: To act as an intermediary between the parties the broker must first obtain the written agreement of each parfy to the transaction. The written agreement must state who will pay the broker and, in conspicuous bold or underlined print, set fortli the broker's obligations as an intermediary. A broker who acts as an intermediary:

- · Must treat all parties to the transaction impartially and fairly;
- · May, with the parties' written consent, appoint a different license holder associated with the broker to each party (owner and buyer) to communicate with, provide opinions and advice to, and carry out the instructions of each party to the transaction.

 • Must not, unless specifically authorized in writing to do so by the party, disclose:
- - o that the owner will accept a price less than the written asking price;
 - o that the buyer/tenant will pay a price greater than the price submitted in a written offer and
- o any confidential information or any other information that a party specifically instructs the broker in writing, not to disclose, unless required to do so by law.

AS SUBAGENT: A license holder acts as a subagent when aiding a buyer in a transaction without an agreement to represent the buyer. A subagent can assist the buyer but does not represent the buyer and must place the interests of the owner first.

TO AVOID DISPUTES, ALL AGREEMENTS BETWEEN YOU AND A BROKER SHOULD BE IN WRITING AND CLEARLY ESTABLISH:

- The broker's duties and responsibilities to you, and your obligations under the representation agreement.
- · Who will pay the broker for services provided to you, when payment will be made and how the payment will be calculated.

LICENSE HOLDER CONTACT INFORMATION: This notice is being provided for information purposes. It does not create an obligation for you to use the broker's services. Please acknowledge receipt of this notice below and retain a copy for your records.

DH REALTY PARTNERS, INC LICENSED BROKER / BROKER FIRM NAME OR PRIMARY ASSUMED BUSINESS NAME	147342 LICENSE #	dhrp.us E-MAIL	210.222.2424 PHONE
Charles L. Jeffers DESIGNATED BROKER OF FIRM	162202 LICENSE #	<u>cjeffers@dhrp.us</u>	210.222.2424 PHONE
John Cannon, CCIM LICENSED SUPERVISOR OF SALES AGENT/ASSOCIATE	618616 LICENSE #	cannon@dhrp.us	210.222.2424 PHONE
Matthew Baylor SALES AGENT/ASSOCIATE'S NAME	518763 LICENSE #	mbaylor@dhrp.us E-MAIL	210.381.3398 PHONE
	/ SELLER / LANDLO	DATE	_