
# **KINGS HIGHWAY**

FLATBUSH, BROOKLYN





EDUCATIONAL SPACE FOR LEASE

# **FLATBUSH BROOKLYN**

# **KINGS HIGHWAY**

#### **SPACE HIGHLIGHTS**

LOCATION

Between Tilden Ave and Beverly Road

**SPACE** 

30,000 SF

**CEILING HEIGHT** 

10 FT

**FRONTAGE** 

64 FT

**DIMENSIONS** 

Variable

**ZONING** 

Use Group 3

**OCCUPANCY** 

**Immediate** 

**ASKING RENT** 

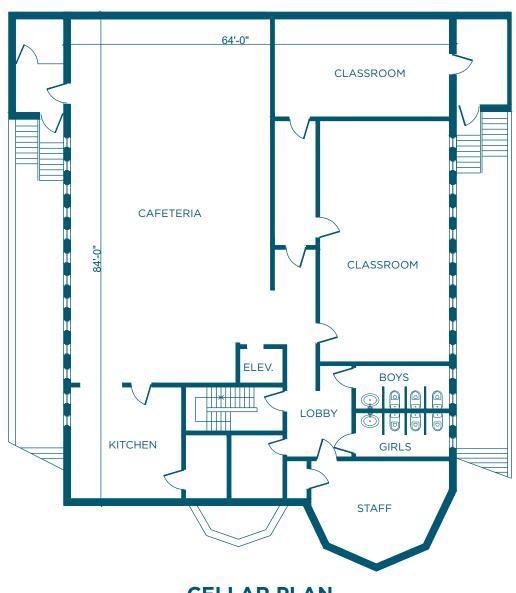
**Upon Request** 

### **HIGHLIGHTS**

 The space has a commercial kitchen, outdoor space, built out classrooms, making it a plug and play opportunity for a school.

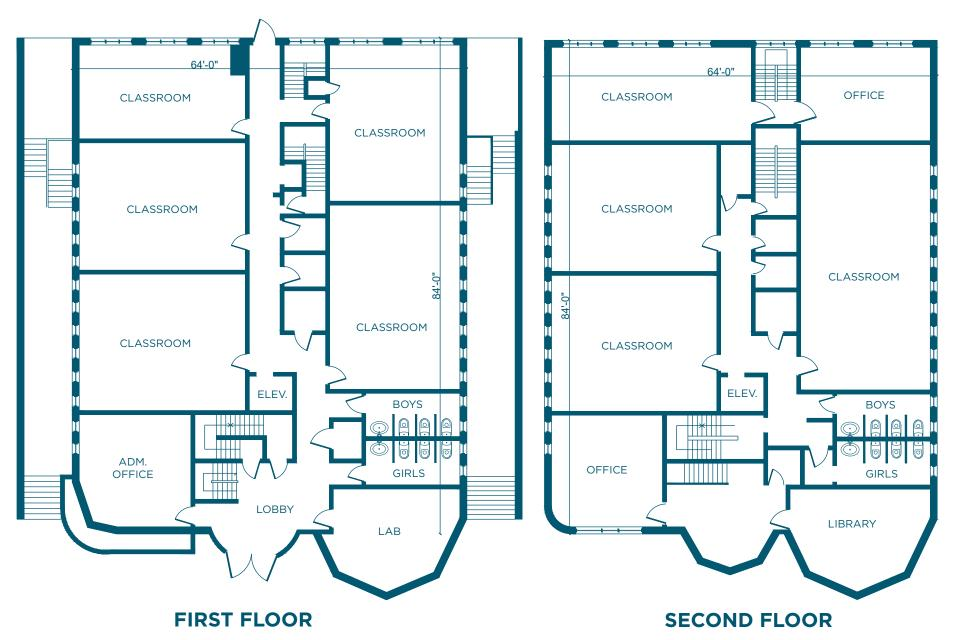


### **FLOORPLANS & DETAILS**

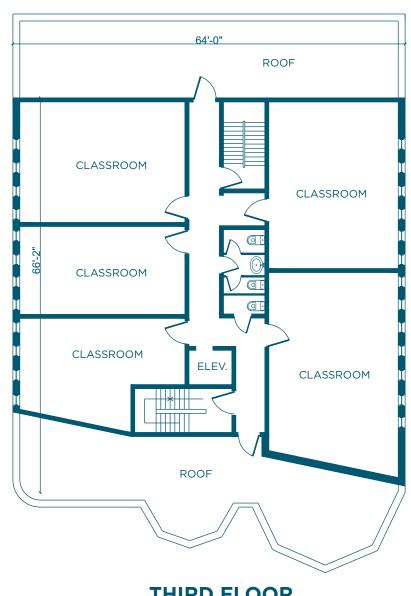


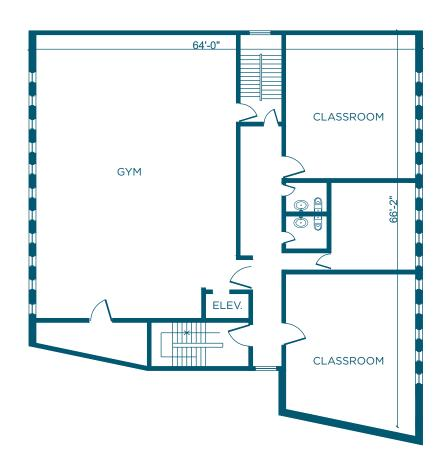
**CELLAR PLAN** 

#### **FLOORPLANS & DETAILS**



#### **FLOORPLANS & DETAILS**





**THIRD FLOOR** 

**FOURTH FLOOR** 

## **EXISTING CONDITION**









## **EXISTING CONDITION**









## **EXISTING CONDITION**









## **NEIGHBORHOOD DEMOGRAPHICS**



212,837

TOTAL POPULATION



37 Years

AVERAGE POPULATION AGE



10.65%

POPULATION GROWTH SINCE 2010



\$70,947

AVERAGE HOUSEHOLD INCOME



4,124

TOTAL BUSINESSES WITHIN 1-MILE RADIUS



\$1.5 bn

AVERAGE HOUSEHOLD EXPENDITURE

#### **NEIGHBORHOOD & TRANSPORTATION**

#### NEIGHBORHOOD TENANTS

Chef's Choice BROOKLYN

Meyer Levin Junior High School

Brooklyn Science and Engineering Academy

Brooklyn Public Library - Rugby Branch

Samuel J. Tilden High School

Capital One Bank

Chase Bank

Subway

Walgreens

MoneyGram

Garden 54

Fatima Grocery

McDonald's

Dunkin'

Linda's

Hebrew Academy-Special Children

Burger King

The Hills

Pam's Bakery & Cake Decorating

Funcity

PS 244

#### TRANSPORTATION

11 Min Walk at Cortelyou Road

**A** 

11 Min Walk at Newkirk Avenue

2 5

12 Min Walk at Beverley Road

Q

12 Min Walk at Beverley Road

2 5

15 Min Walk at Newkirk Avenue

BQ



## **CONTACT**



