

For Sale

23382 Blackberry Walk

23382 Blackberry Walk, Springfield, Louisiana 70462

Property Features

- Located in an exclusive golf community
- 4,500 SF Villa
- 6 Bedrooms
- 6 Bathrooms
- Excellent for Corporate Retreats
- 1-Hour Drive from Baton Rouge or New Orleans



SALE PRICE:	\$499,000	
BUILDING SIZE:	4,350 SF	

For more information:

Evan Scroggs, CCIM

latterblum.com

225 297 7415 • evanscroggs@latterblum.com

NO WARRANTY OR REPRESENTATION, EXPRESS OR IMPLIED, IS MADE AS TO THE ACCURACY OF THE INFORMATION CONTAINED HEREIN, AND THE SAME IS SUBMITTED SUBJECT TO ERRORS, OMISSIONS, CHANGE OF PRICE, RENTAL OR OTHER CONDITIONS, PRIOR SALE, LEASE OR FINANCING, OR WITHDRAWAL WITHOUT NOTICE, AND OF ANY SPECIAL LISTING CONDITIONS IMPOSED BY OUR PRINCIPALS NO WARRANTIES OR REPRESENTATIONS ARE MADE AS TO THE CONDITION OF THE PROPERTY OR ANY HAZARDS CONTAINED THEREIN ARE ANY TO BE IMPLIED.

NAI Latter & Blum 1700 City Farm Drive, Baton Rouge, LA 70806 225 295 0800



Property Summary

Sale Price:	\$499,000
-------------	-----------

Price Per Sq Ft \$114.71

Building Size: 4,350 SF

Market: Hammond MSA

Sub Market: Springfield

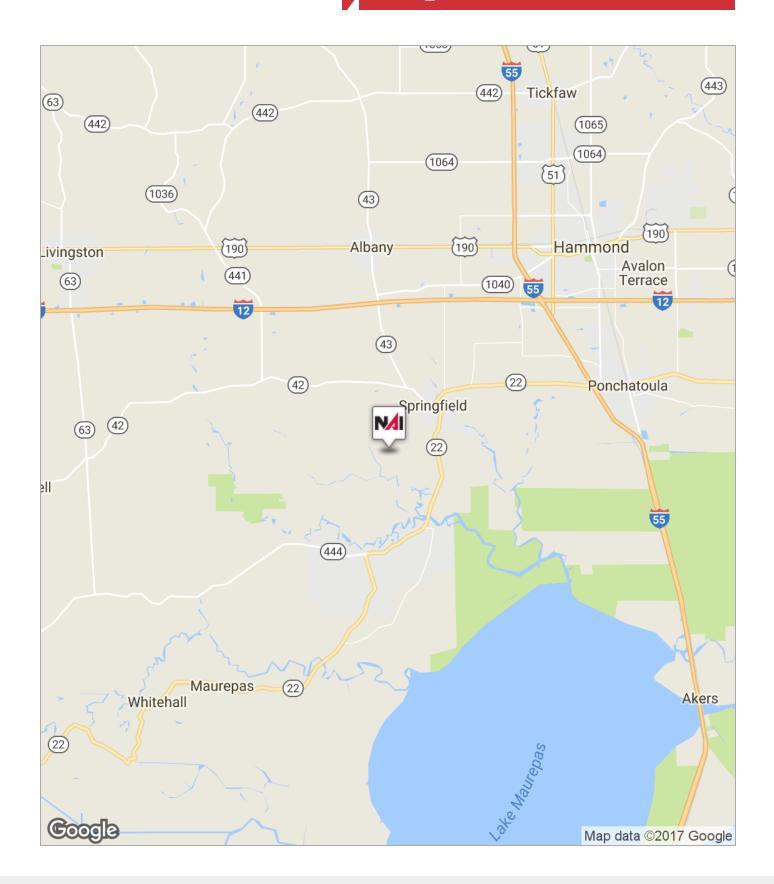
Cross Streets: Carter Trace

Property Overview

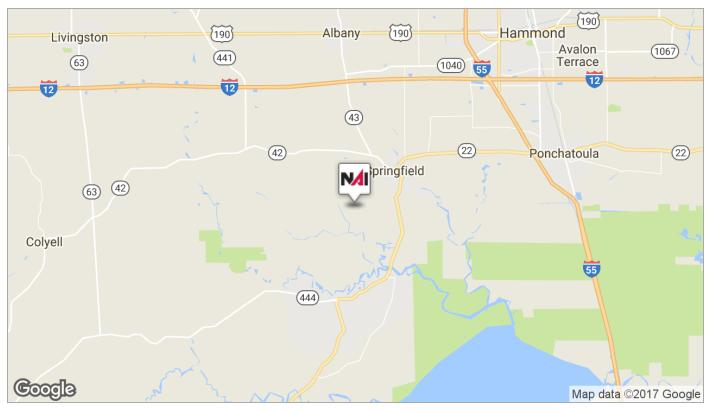
23382 Blackberry Walk is one of seven luxury villas located in Carter Plantation. The 4,500 square foot, two story floor plan offers six bedrooms and six bathrooms with all the modern amenities and traditional services expected from a first class golf resort. Situated in close proximity to the Club House, Pro Shop and Conference Center this golf villa offers the very best that Carter Plantation has to feature. This asset is ideal for a golf enthhusiast or for the mid-sized company looking for a facility to utilize for corporate retreats, a venue to host clients or as a private get-away available as a value-add to employees.

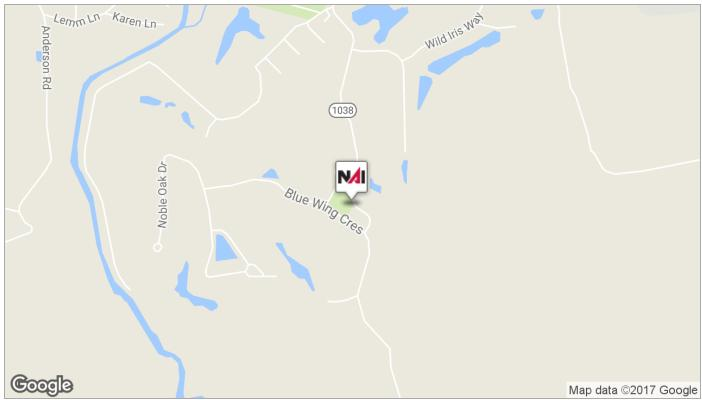
Demographics	1 Mile	5 Miles	10 Miles
Total Households:	79	3,218	20,992
Total Population:	199	8,522	55,592
Average HH Income:	\$47,632	\$59,733	\$54,591



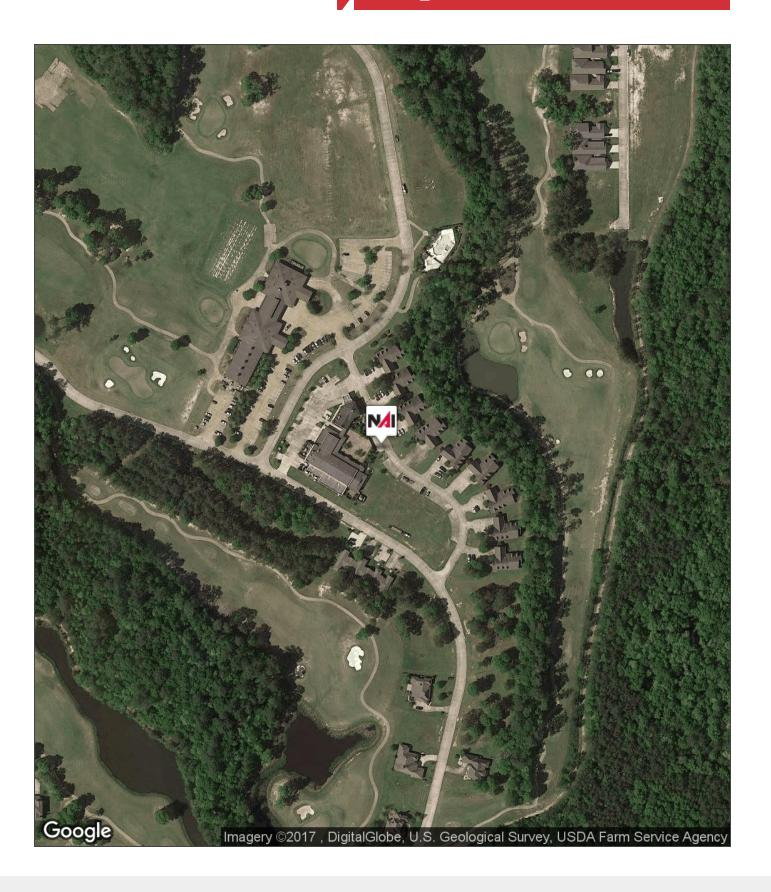














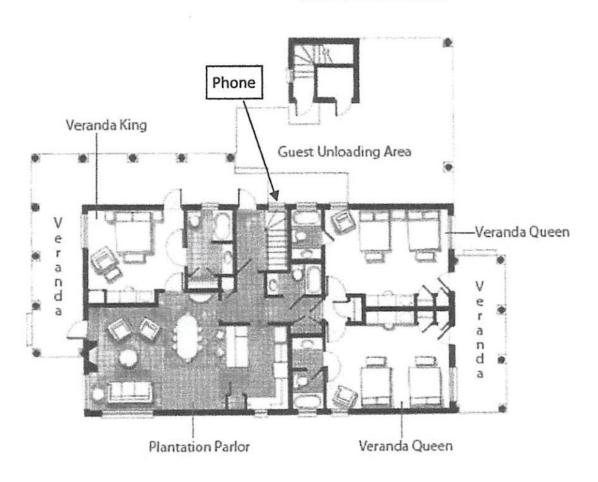
For Sale





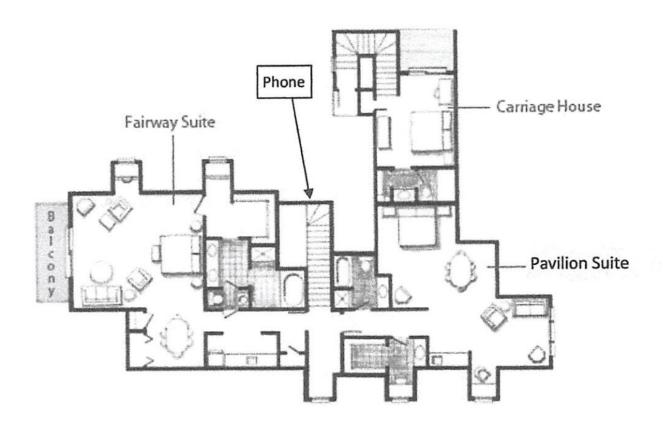


DOWNSTAIRS

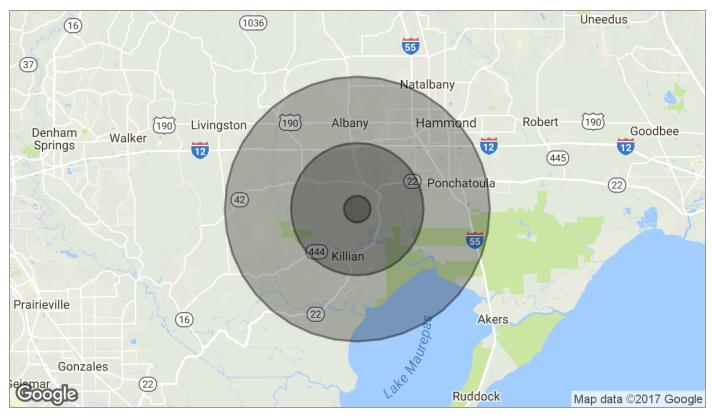




UPSTAIRS







Population	1 Mile	5 Miles	10 Miles
TOTAL POPULATION	199	8,522	55,592
MEDIAN AGE	38.7	37.6	35.0
MEDIAN AGE (MALE)	37.7	36.4	33.6
MEDIAN AGE (FEMALE)	40.4	39.3	35.8
Households & Income	1 Mile	5 Miles	10 Miles
TOTAL HOUSEHOLDS	79	3,218	20,992
# OF PERSONS PER HH	2.5	2.6	2.6
AVERAGE HH INCOME	\$47,632	\$59,733	\$54,591
AVERAGE HOUSE VALUE		\$203,881	\$170,582
Race	1 Mile	5 Miles	10 Miles
% WHITE	88.4%	85.1%	71.8%
% BLACK	9.0%	12.9%	25.9%
% ASIAN	0.0%	0.0%	0.6%
% HAWAIIAN	0.0%	0.0%	0.0%
% INDIAN	0.0%	0.3%	0.3%
% OTHER	0.0%	0.3%	0.5%
Ethnicity	1 Mile	5 Miles	10 Miles
% HISPANIC	1.0%	1.9%	2.4%

^{*} Demographic data derived from 2010 US Census

