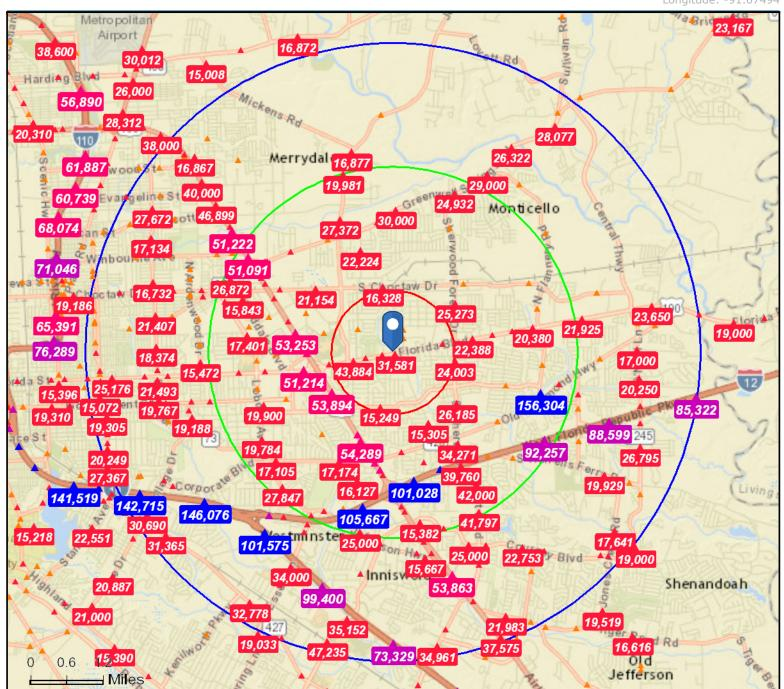


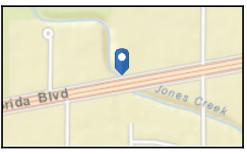
Traffic Count Map

9979 Florida Blvd, Baton Rouge, Louisiana, 70815 Rings: 1, 3, 5 mile radii

Prepared by Esri Latitude: 30.45645

Latitude: 30.45645 Longitude: -91.07494





Average Daily Traffic Volume **L**Up to 6,000 vehicles per day

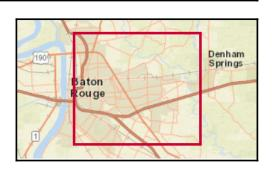
▲6,001 - 15,000

▲ 15,001 - 30,000

▲ 30,001 - 50,000

▲50,001 - 100,000

▲More than 100,000 per day



Source: ©2017 Kalibrate Technologies

July 03, 2017

©2017 Esri Page 1 of 1