

10161 Florida Blvd, Walker, Louisiana, 70785, USA Ring: 1 mile radius

Prepared by Esri Latitude: 30.48850 Longitude: -90.86278

Summary	Cer	sus 2010		2021		202
Population		4,322		4,699		4,97
Households		1,658		1,838		1,95
Families		1,208		1,306		1,37
Average Household Size		2.61		2.56		2.
Owner Occupied Housing Units		1,232		1,248		1,3
Renter Occupied Housing Units		426		590		6
Median Age		34.6		36.9		37
Trends: 2021-2026 Annual Rate		Area		State		Nation
Population		1.14%		0.29%		0.71
Households		1.20%		0.32%		0.71
Families		1.05%		0.18%		0.64
Owner HHs		1.36%		0.53%		0.91
Median Household Income		1.77%		1.67%		2.41
				2021		20
Households by Income			Number	Percent	Number	Perce
<\$15,000			293	15.9%	293	15.0
\$15,000 - \$24,999			161	8.8%	158	8.1
\$25,000 - \$34,999			72	3.9%	76	3.9
\$35,000 - \$49,999			200	10.9%	184	9.4
\$50,000 - \$74,999			273	14.9%	292	15.0
\$75,000 - \$99,999			256	13.9%	294	15.1
\$100,000 - \$149,999			505	27.5%	562	28.8
\$150,000 - \$199,999			52	2.8%	63	3.2
\$200,000+			26	1.4%	29	1.5
Median Household Income			\$65,786		\$71,830	
Average Household Income			\$71,441		\$76,862	
Per Capita Income			\$26,987		\$29,136	
Population by Age	Number	nsus 2010 Percent	Number	2021 Percent	Number	20 Perce
0 - 4	316	7.3%	309	6.6%	327	6.6
5 - 9	290	6.7%	321	6.8%	339	6.8
10 - 14	338	7.8%	311	6.6%	347	7.0
15 - 19	353	8.2%	252	5.4%	302	6.1
20 - 24	267	6.2%	283	6.0%	235	4.7
25 - 34	620	14.3%	741	15.8%	750	15.1
35 - 44	606	14.0%	658	14.0%	726	14.6
45 - 54	635	14.7%	576	12.3%	594	11.9
55 - 64	455	10.5%	599	12.8%	577	11.6
65 - 74	284	6.6%	412	8.8%	474	9.5
75 - 84	126	2.9%	189	4.0%	244	4.9
85+	32	0.7%	46	1.0%	57	1.1
		sus 2010		2021		20
Race and Ethnicity	Number	Percent	Number	Percent	Number	Perce
White Alone	3,857	89.3%	3,944	84.0%	4,025	81.0
Black Alone	295	6.8%	496	10.6%	630	12.7
American Indian Alone	21	0.5%	23	0.5%	24	0.5
Asian Alone	27	0.6%	43	0.9%	54	1.1
Pacific Islander Alone	2	0.0%	6	0.1%	8	0.2
Some Other Race Alone	61	1.4%	99	2.1%	123	2.5
Two or More Races	57	1.3%	87	1.9%	108	2.2
Hispanic Origin (Any Race)	124	2.9%	194	4.1%	239	4.8

February 21, 2022

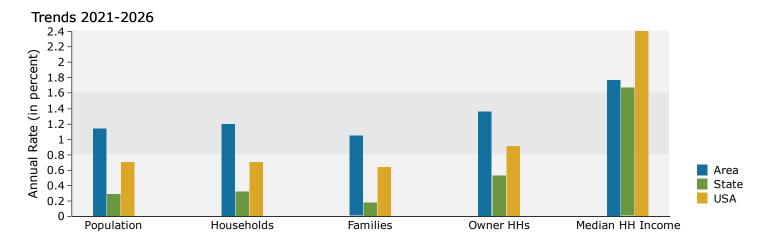
©2022 Esri Page 1 of 6

Source: U.S. Census Bureau, Census 2010 Summary File 1. Esri forecasts for 2021 and 2026.

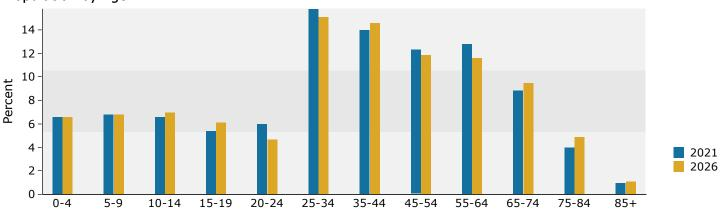


10161 Florida Blvd, Walker, Louisiana, 70785, USA Ring: 1 mile radius

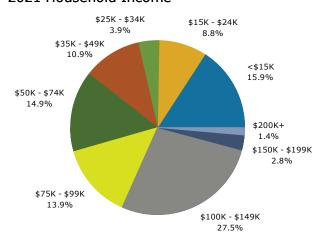
Prepared by Esri Latitude: 30.48850 Longitude: -90.86278



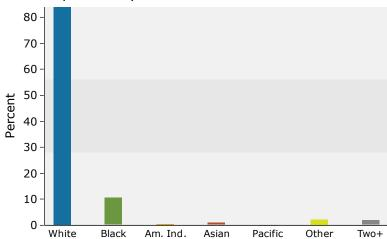
Population by Age



2021 Household Income



2021 Population by Race



2021 Percent Hispanic Origin:4.1%

Source: U.S. Census Bureau, Census 2010 Summary File 1. Esri forecasts for 2021 and 2026.

© 2022 Esri Page 2 of 6



10161 Florida Blvd, Walker, Louisiana, 70785, USA Ring: 3 miles radius

Prepared by Esri Latitude: 30.48850 Longitude: -90.86278

Summary	Cer	sus 2010		2021		202
Population		15,800		17,527		18,60
Households		5,703		6,403		6,8
Families		4,280		4,699		4,9
Average Household Size		2.77		2.74		2.
Owner Occupied Housing Units		4,433		4,747		5,0
Renter Occupied Housing Units		1,270		1,656		1,7
Median Age		32.9		35.6		3.
Trends: 2021-2026 Annual Rate		Area		State		Nation
Population		1.20%		0.29%		0.7
Households		1.25%		0.32%		0.7
Families		1.12%		0.18%		0.64
Owner HHs		1.40%		0.53%		0.9
Median Household Income		1.58%		1.67%		2.4
				2021		20
Households by Income			Number	Percent	Number	Perce
<\$15,000			964	15.1%	957	14.0
\$15,000 - \$24,999			526	8.2%	504	7.4
\$25,000 - \$34,999			341	5.3%	354	5.3
\$35,000 - \$49,999			674	10.5%	654	9.0
\$50,000 - \$74,999 \$75,000 - \$00,000			1,030	16.1%	1,098	16.
\$75,000 - \$99,999			833	13.0%	930	13.0
\$100,000 - \$149,999			1,690	26.4%	1,905	28.0
\$150,000 - \$199,999			214	3.3%	260	3.8
\$200,000+			131	2.0%	152	2.
Median Household Income			\$64,853		\$70,143	
Average Household Income			\$73,146		\$79,105	
Per Capita Income			\$26,702		\$28,945	
,	Cer	sus 2010	· ,	2021	i í	20
Population by Age	Number	Percent	Number	Percent	Number	Perc
0 - 4	1,310	8.3%	1,281	7.3%	1,360	7.3
5 - 9	1,224	7.7%	1,325	7.6%	1,400	7.
10 - 14	1,205	7.6%	1,281	7.3%	1,424	7.
15 - 19	1,205	7.6%	1,045	6.0%	1,222	6.
20 - 24	980	6.2%	995	5.7%	950	5.:
25 - 34	2,477	15.7%	2,667	15.2%	2,700	14.
35 - 44	2,276	14.4%	2,623	15.0%	2,809	15.
45 - 54	2,163	13.7%	2,139	12.2%	2,248	12.
55 - 64	1,543	9.8%	2,025	11.6%	1,968	10.6
65 - 74	910	5.8%	1,385	7.9%	1,551	8.
75 - 84	414	2.6%	611	3.5%	791	4.
85+	92	0.6%	152	0.9%	183	1.0
		sus 2010		2021		20
Race and Ethnicity	Number	Percent	Number	Percent	Number	Perc
White Alone	14,317	90.6%	15,128	86.3%	15,583	83.8
Black Alone	866	5.5%	1,452	8.3%	1,851	9.9
American Indian Alone	74	0.5%	87	0.5%	97	0.5
Asian Alone	103	0.7%	161	0.9%	201	1.1
Pacific Islander Alone	5	0.0%	14	0.1%	19	0.:
Commodition Description	219	1.4%	348	2.0%	431	2.3
Some Other Race Alone						
Two or More Races	216	1.4%	337	1.9%	423	2.3

Source: U.S. Census Bureau, Census 2010 Summary File 1. Esri forecasts for 2021 and 2026.

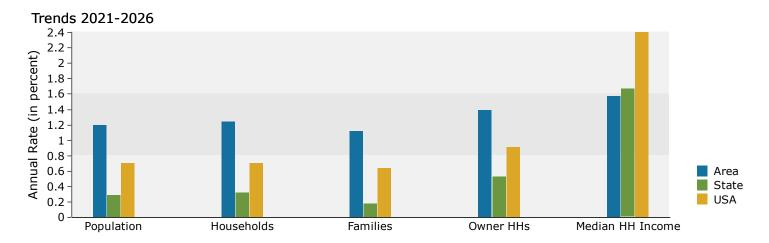
Page 3 of 6

February 21, 2022

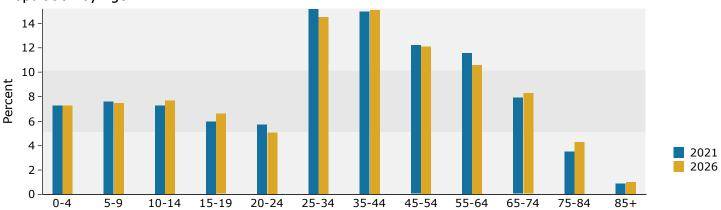


10161 Florida Blvd, Walker, Louisiana, 70785, USA Ring: 3 miles radius

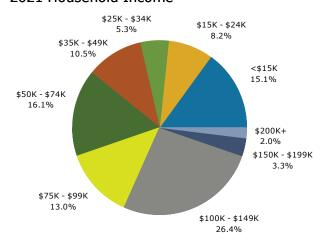
Prepared by Esri Latitude: 30.48850 Longitude: -90.86278



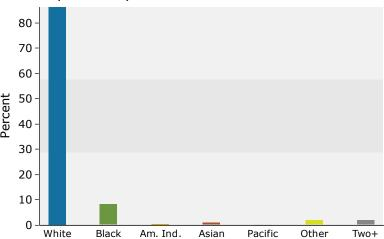
Population by Age



2021 Household Income



2021 Population by Race



2021 Percent Hispanic Origin: 4.9%

Source: U.S. Census Bureau, Census 2010 Summary File 1. Esri forecasts for 2021 and 2026.

©2022 Esri Page 4 of 6



10161 Florida Blvd, Walker, Louisiana, 70785, USA Ring: 5 miles radius

Prepared by Esri Latitude: 30.48850 Longitude: -90.86278

Summary	Cer	nsus 2010		2021		202
Population		39,368		45,791		48,8
Households		13,992		16,382		17,49
Families		10,679		12,257		13,0
Average Household Size		2.81		2.79		2.
Owner Occupied Housing Units		11,168		12,630		13,5
Renter Occupied Housing Units		2,824		3,752		3,9
Median Age		33.0		35.5		35
Trends: 2021-2026 Annual Rate		Area		State		Nation
Population		1.29%		0.29%		0.71
Households		1.32%		0.32%		0.71
Families		1.20%		0.18%		0.64
Owner HHs		1.46%		0.53%		0.9
Median Household Income		1.55%		1.67%		2.41
				2021		20
Households by Income			Number	Percent	Number	Perce
<\$15,000			2,099	12.8%	2,089	11.9
\$15,000 - \$24,999			1,142	7.0%	1,092	6.2
\$25,000 - \$34,999			1,014	6.2%	1,018	5.8
\$35,000 - \$49,999			1,834	11.2%	1,774	10.1
\$50,000 - \$74,999			2,914	17.8%	3,109	17.8
\$75,000 - \$99,999			2,135	13.0%	2,390	13.7
\$100,000 - \$149,999			4,015	24.5%	4,544	26.0
\$150,000 - \$199,999			705	4.3%	861	4.9
\$200,000+			523	3.2%	619	3.5
Median Household Income			\$66,038		\$71,328	
Average Household Income			\$77,580		\$84,282	
Per Capita Income			\$27,795		\$30,249	
		sus 2010		2021		20
Population by Age	Number	Percent	Number	Percent	Number	Perce
0 - 4	3,269	8.3%	3,382	7.4%	3,630	7.4
5 - 9 10 - 14	3,239	8.2%	3,502	7.6%	3,723	7.0
	3,099	7.9%	3,388	7.4%	3,782	7.
15 - 19	2,854	7.2%	2,893	6.3%	3,224	6.6
20 - 24 25 - 34	2,355	6.0%	2,593	5.7%	2,574	5.3
	6,080	15.4%	6,768	14.8%	7,075	14.
35 - 44 45 - 54	5,793	14.7%	6,850	15.0%	7,331	15.0
45 - 54	5,361	13.6%	5,668	12.4%	5,919	12.
55 - 64	3,853	9.8%	5,204	11.4%	5,039	10.3
65 - 74	2,229	5.7%	3,591	7.8%	4,017	8.2
75 - 84	995	2.5%	1,566	3.4%	2,024	4.1
85+	242	0.6%	387	0.8%	479	1.0
		nsus 2010		2021		20
Race and Ethnicity	Number	Percent	Number	Percent	Number	Perco
White Alone	35,930	91.3%	39,876	87.1%	41,367	84.7
Black Alone	1,980	5.0%	3,511	7.7%	4,465	9.1
American Indian Alone	173	0.4%	226	0.5%	256	0.5
Asian Alone	275	0.7%	473	1.0%	592	1.2
Pacific Islander Alone	11	0.0%	33	0.1%	42	0.1
Some Other Race Alone	521	1.3%	890	1.9%	1,108	2.3
Two or More Races	477	1.2%	781	1.7%	988	2.0
Hispanic Origin (Any Race)	1,351	3.4%	2,348	5.1%	2,924	6.0

Source: U.S. Census Bureau, Census 2010 Summary File 1. Esri forecasts for 2021 and 2026.

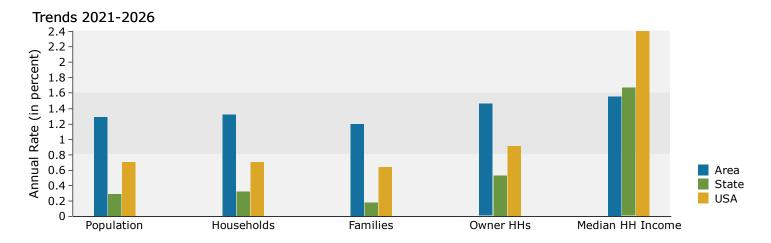
Page 5 of 6

February 21, 2022

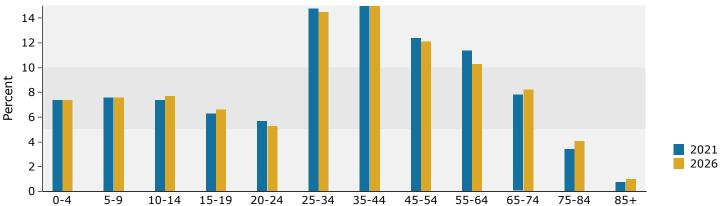


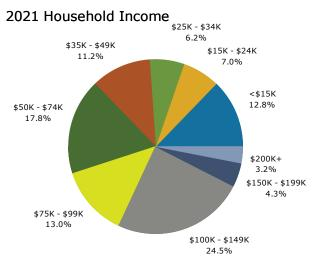
10161 Florida Blvd, Walker, Louisiana, 70785, USA Ring: 5 miles radius

Prepared by Esri Latitude: 30.48850 Longitude: -90.86278

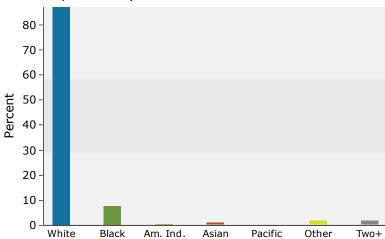


Population by Age





2021 Population by Race



2021 Percent Hispanic Origin: 5.1%

Source: U.S. Census Bureau, Census 2010 Summary File 1. Esri forecasts for 2021 and 2026.

©2022 Esri Page 6 of 6